Board of County Commissioners

Public Hearings

March 15, 2016



Reams Road Property Planned Development / Land Use Plan (PD/LUP)

Case: LUP-15-05-139

Project: Reams Road Property PD/LUP

Applicant: Kathy Hattaway-Bengochea,

HCi Planning & Land Development Consultants

District: 1

Acreage: 100.20 gross acres

Request: To rezone four parcels containing 100.20 gross

acres from A-1, A-2, and R-CE-2 to PD with a development program consisting of 161 single family residential dwelling units, including 47

single family detached homes and 114 attached

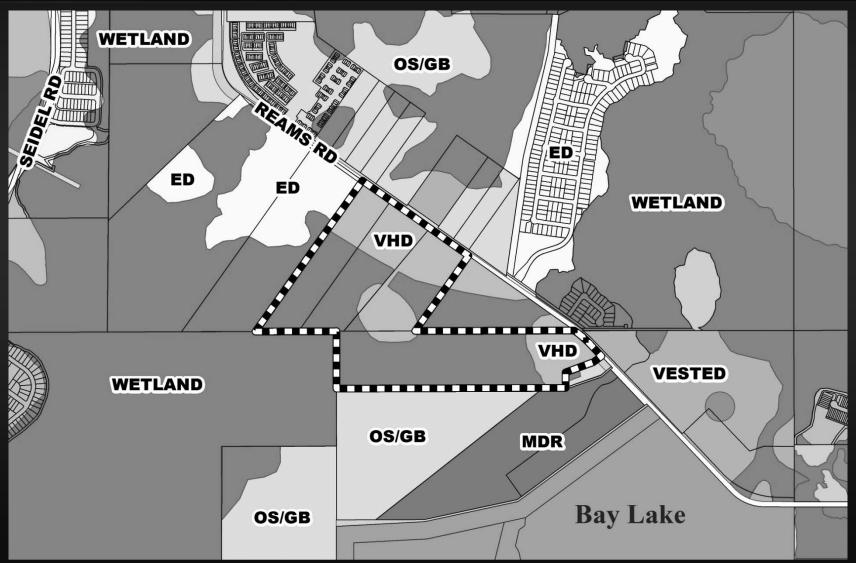
townhomes. The request also includes the use of

eighteen (18) Transferable Development Rights

(TDR) credits.

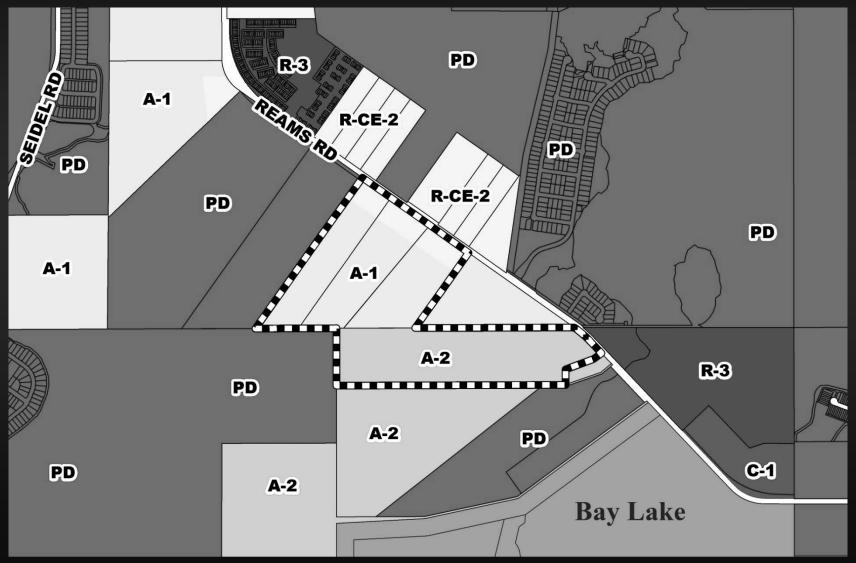


Reams Road Property Planned Development / Land Use Plan (PD/LUP) Future Land Use Map






Reams Road Property Planned Development / Land Use Plan (PD/LUP) Zoning Map



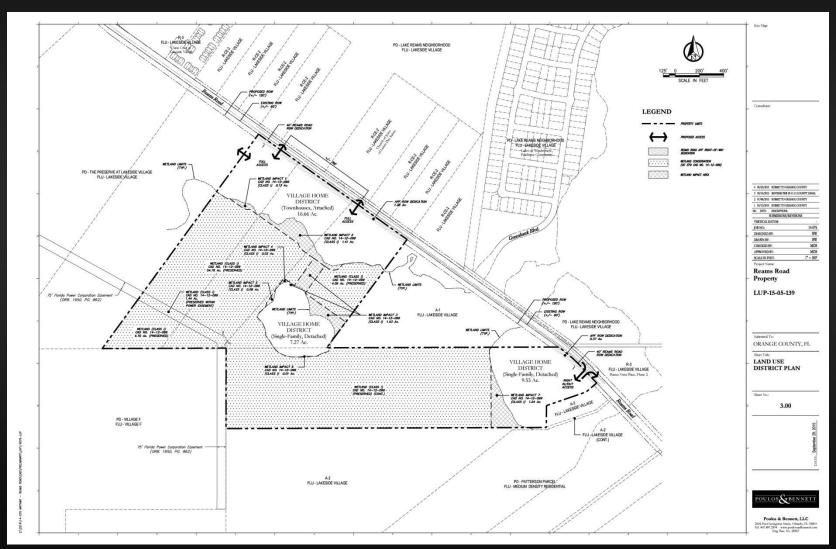


Reams Road Property Planned Development / Land Use Plan (PD/LUP) Aerial Map





Reams Road Property Planned Development / Land Use Plan (PD/LUP)





Action Requested

Make a finding of consistency with the Comprehensive Plan (CP) and approve the Reams Road Property Planned Development / Land Use Plan (PD/LUP) dated "Received July 8, 2015", subject to the conditions listed under the PZC Recommendation in the Staff Report.

District 1