#### **Board of County Commissioners**

### Public Hearings

March 15, 2016



### Vineland Pointe Planned Development / Land Use Plan (PD/LUP)

Case: CDR-15-05-145

Project: Vineland Pointe PD / LUP

Applicant: Tom R. Sullivan, Gray Robinson

District: 1

Acreage: 113.0 gross acres (overall PD)

33.5 gross acres (affected parcel only)

Request: To approve a substantial change to the

Vineland Pointe PD by increasing PD Phase 1 development entitlements from 440 residential units to 800 residential units and 120,793

square feet of commercial, and by adding

"Tourist Commercial" as a permitted use within

PD Phase 1.

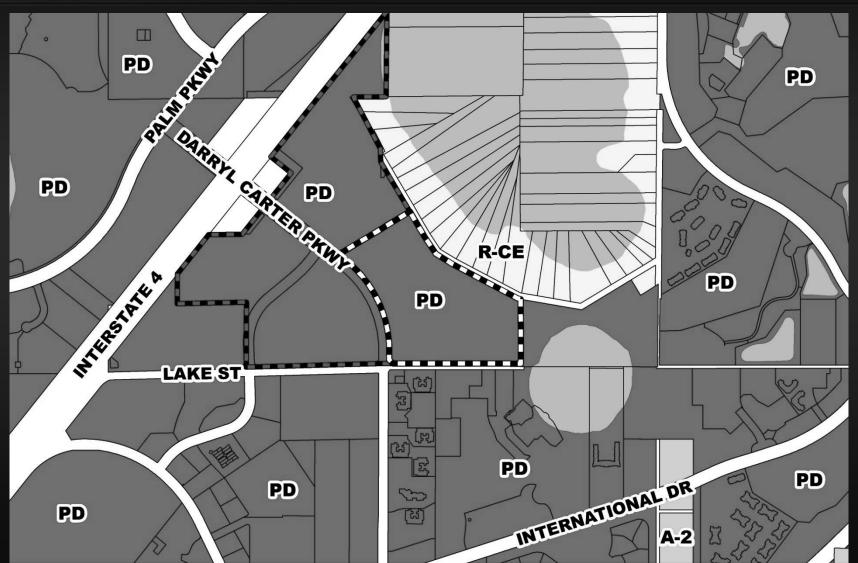


## Vineland Pointe Planned Development / Land Use Plan (PD/LUP) Future Land Use Map



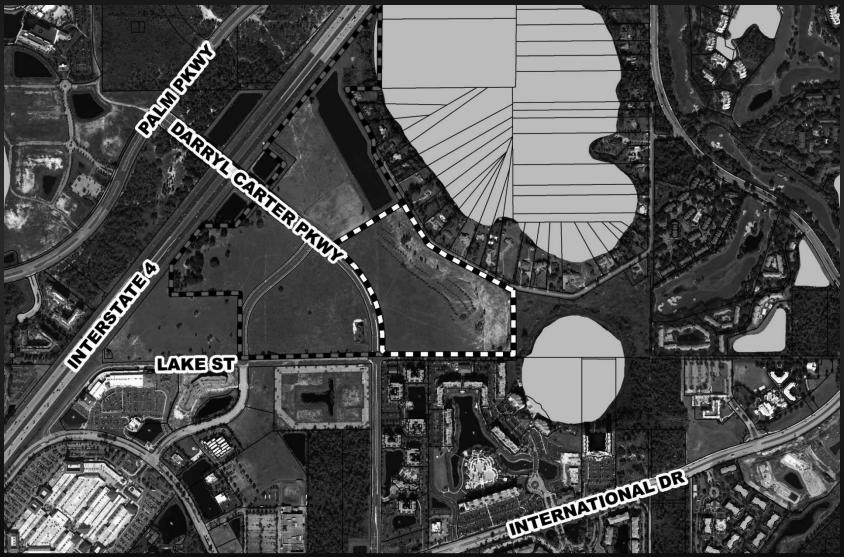



# Vineland Pointe Planned Development / Land Use Plan (PD/LUP) Zoning Map



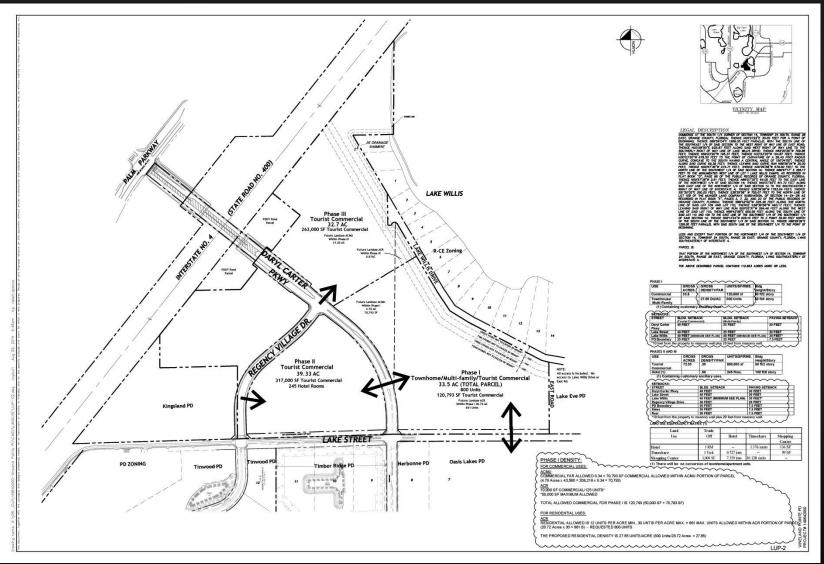


## Vineland Pointe Planned Development / Land Use Plan (PD/LUP) Aerial Map





### Vineland Pointe Planned Development / Land Use Plan (PD/LUP)





#### **Correction to DRC Condition #7**

7. Developer to meet terms of the Vineland Point Road Impact Fee Agreement and construct Vineland widening (OR Book 07703 / Page 1210).



#### **Action Requested**

Make a finding of consistency with the Comprehensive Plan (CP) and approve the substantial change to the Vineland Pointe Planned Development / Land Use Plan (PD/LUP) dated "Received August 6, 2015", subject to the recommended Development Review Committee (DRC) conditions listed in the Staff Report, with the correction to condition #7.

**District 1**