

Received on: March 15, 2022 Publish: April 3, 2022 Deadline: March 29, 2022

Date: March 10, 2022

- TO: Katie Smith, Deputy Clerk, Comptroller Clerk's Office
- THRU: Cheryl Gillespie, Agenda Development Supervisor Agenda Development Office, BCC
- FROM: Diana M. Almodovar, P.E., County Engineer, Public Works Department
- THRU:Julie Alber, Assistant Project Manager<br/>Development Engineering Division, Public Works Department<br/>Telephone:Telephone:407-836-7928<br/>iulie.alber@ocfl.net

### RE: Request for Public Hearing PTV-21-09-050 - Lourdes Cosme

- Applicant: Lourdes Cosme 1212 Shelter Rock Rd. Orlando, FL 32835
- Location: S34/T22/R28 Petition to vacate two 5 foot wide utility easements along the side property lines and a 10 foot wide utility easement along the rear property line of her residential lot located at 1212 Shelter Rock Road within The Hamptons Subdivision in west Orange County, containing a total of approximately 0.05 acres. Public interest was created by the plat of The Hamptons as recorded in Plat Book 26, Page 56, of the public records of Orange County, Florida. The parcel ID number is 34-22-28-3313-00-480. The parcel address is 1212 Shelter Rock Road, and the parcel lies in District 1.
- Estimated time required Two (2) minutes, not to exceed ten (10) minutes.

for public hearing:

Hearing controversial: No.

Advertising timeframes: Publish the petition, the Clerk's estimated hearing date, time and place at least 14 days prior to the date set for the public hearing. Publish the notice of adoption within 30 days of the hearing date.

### Request for Public Hearing PTV # 21-09-050 Lourdes Cosme.

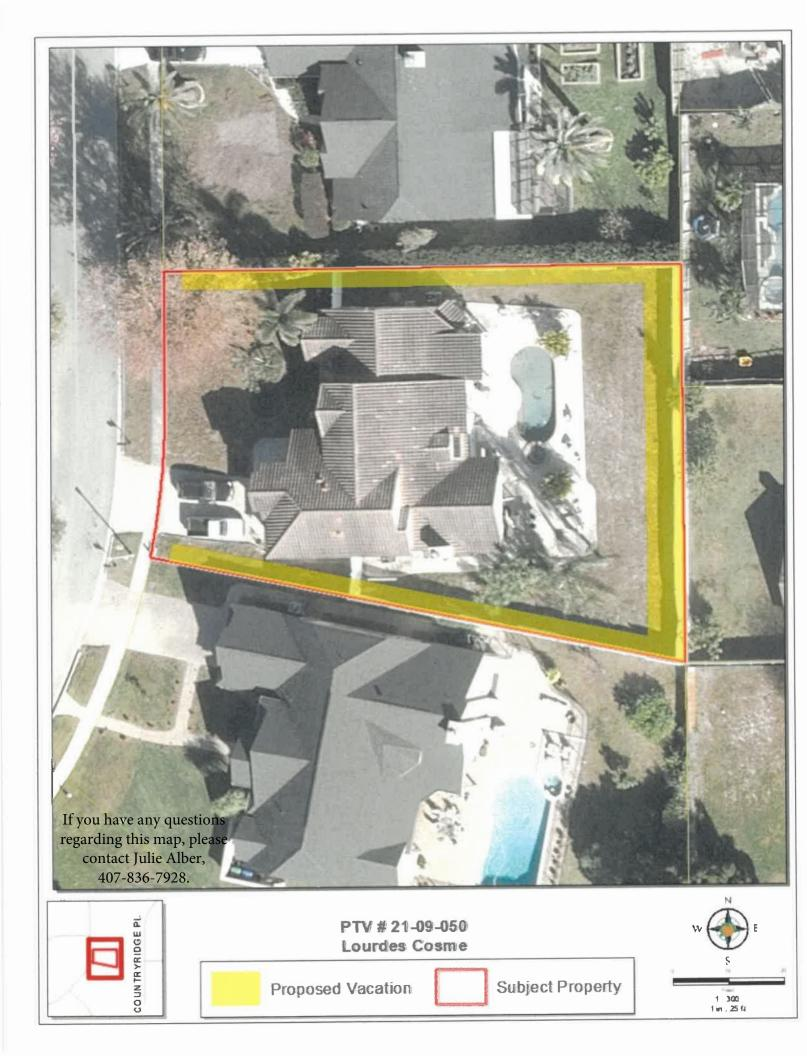
Applicant/Abutters to Be notified:	Yes – Mailing labels are attached.
Hearing by Fla. Statute # or code:	Pursuant to Section 336.10 of the Florida Statutes.
Spanish contact person:	Para más información acerca de esta vista pública, favor de comunicarse con la División de Ingeniería de Desarrollos (Development Engineering Division) al número 407-836-7921.

Materials being submitted as backup for public hearing request:

- 1. Complete originals and exhibits
- 2. Certified sketch and legal description
- 3. Receipt of payment of petition fees
- 4. Proof of property ownership
- 5. Mailing labels

### SPECIAL INSTRUCTIONS TO CLERK (IF ANY):

Please notify Julie Alber of the scheduled date and time. The Development Engineering Division will notify the customer.



### PUBLIC WORKS DEPARTMENT DEVELOPMENT ENGINEERING DIVISION REQUEST FOR COUNTY MAYOR'S APPROVAL MARCH 9, 2022

Request authorization to schedule a Public Hearing for Petition to Vacate 21-09-050. This is a request from Lourdes Cosme, to vacate two 5 foot wide utility easements along the side property lines and a 10 foot wide utility easement along the rear property line of her residential lot located at 1212 Shelter Rock Road within The Hamptons Subdivision in west Orange County, containing a total of approximately 0.05 acres, which lies in District 1. Staff has no objection to this request.

Requested Action	Juny L. Dening	3/10/22
	Mayor Jerry L. Demings	(Date)

### NOTE: FURTHER PROCESSING NECESSARY:

Please return to Julie Alber via interoffice mail.

Control Number <u>21-09-050</u> (For use by Orange County only)

### PETITION REQUESTING VACATION OF ORANGE COUNTY ROAD, RIGHT OF WAY OR EASEMENT

### To: Board of County Commissioners Orange County, Florida

The undersigned hereby petitions the Board of County Commissioners to vacate an existing right-of-way or easement and to disclaim any right Orange County and the public have in that right-of-way or easement.

The undersigned does hereby certify:

### PUBLIC INTEREST IN RIGHT OF WAY OR EASEMENT:

The title or interest of Orange County and the public in the above described right-of-way or easement is acquired and is evidenced in the following manner: (state whether public interest acquired by deed, dedication or prescription).

# Public interest was created per Plat Book 26, Page 56 of the Public Records of Orange County, Florida.

<u>ATTACH SKETCH AND DESCRIPTION</u>: Attached as Exhibit "A" is a sketch and legal description prepared by a registered land surveyor accurately showing and describing the above-described right-of-way or easement, and showing its location in relation to the surrounding property.

### SEE ATTACHED EXHIBIT 'A'

<u>ABUTTING PROPERTY OWNER:</u> Attached as Exhibit "B" is a list which constitutes a complete and accurate schedule of all abutting property owners (other than the petitioner). This exhibit <u>may</u> also include any letters received from abutting property owners resulting from courtesy letters sent to them.

### SEE ATTACHED EXHIBIT 'B'

<u>ACCESS TO OTHER PROPERTY</u>: The undersigned certifies that if this petition is granted and the right-of-way or easement is terminated, no other property owner will be denied access to and from his or her property.

<u>POSTING OF NOTICE</u>: The undersigned agrees to place a notice of petition to vacate on the subject property in a conspicuous and easily visible location no later than ten (10) days prior to the public hearing on the petition. This notice will be available at the Orange County Public Works Division after a Public Hearing has been scheduled.

<u>PUBLIC UTILITIES:</u> Attached as Exhibit "C" are certificates of public utility companies serving the area of the above-described property, and each utility company has certified that the vacating will not interfere with the utility services being provided.

### SEE ATTACHED EXHIBIT 'C'

<u>NO FEDERAL OR STATE HIGHWAY AFFECTED</u>: The undersigned certifies that, to the best of his or her knowledge, the above-described right-of-way or easement is not a part of any existing or proposed state or federal highway. It was not acquired or dedicated for state or federal highway purposes, and such right of way or easement is under the control and jurisdiction of the Board of County Commissioners.

<u>GROUNDS FOR GRANTING PETITION</u>: The undersigned submits as grounds and reasons in support of this petition the following: (State in detail why the petition should be granted)

Respectfully submitted by:

Petitioner's Signature

(Include title if applicable)

Lourdescosme

Print Name

Address: ter Rock Rd. 121 rlando FL 32835 Phone Number: (305 \_ 384 - 8764

### STATE OF FLORIDA

### COUNTY OF ORANGE

The foregoing instrument was acknowledged before me by means of physical presence or  $\Box$  online notarization, this 3 day of Never , 2021 who is personally known or who has produced DI \_\_\_\_\_as identification.

MEGAN KELLER lotary Public - State of Florida Commission # HH 156669 My Comm. Expires Jul 21, 2025

Signature of Notary Megan Heller Print Name

## EXHIBIT "A"

## LEGAL DESCRIPTION AND SKETCH OF DESCRIPTION

### SKETCH OF DESCRIPTION

PROJECT NAME: LOT 48, THE HAMPTONS PURPOSE: VACATE UTILITY EASEMENT

THIS IS NOT A BOUNDARY SURVEY NOT VALID WITHOUT SHEET 2

#### DESCRIPTION:

That part of the Utility Easement on Lot 48, The Hamptons, according to the plat thereof as recorded in Plat Book 26, Pages 56 through 57, Public Records of Orange County, Florida, more particularly described as follows:

Begin at the Northeast corner of said Lot 48; thence run S00'28'08"E along the East line of said Lot 48, a distance of 108.06 feet; thence run N78'29'18"W along the South line of said Lot 48, a distance of 142.65 feet to a point on a non-tangent curve concave to the West, having a radius of 205.00 feet; thence from a radial bearing of N78'29'18"W run Northeasterly along a line 5.00 feet East of and parallel to the East right of way line of Shelter Rock Road and along the arc of said curve through a central angle of 01°23'51", an arc distance of 5.00 feet; thence run S78'29'18"E, a distance of N10'48'46"E and a chord distance of 5.00 feet; thence run S78'29'18"E, a distance of 131.43 feet; thence run N00'28'08"W, a distance of 95.84 feet; thence run S89'31'45"W, a distance of 125.08 feet; thence run N00'28'08"W along a line 5.00 feet; thence run N89'31'45"E along the North line of said Lot 48, a distance of 135.08 feet to the Point of Beginning.

Contains 2,355 square feet or 0.054 acres, more or less.

#### SURVEYORS NOTES

- 1. Bearings based on East line of Lot 48 as being S00°28'08"E.
- 2. I hereby certify that the above described property is true and correct to the best of my knowledge and belief as recently drawn under my direction and that it meets the Standards of Practice for Land Surveying set forth in Florida Administrative Code Rule 5J-17.05 requirements.
- 3. Not valid without the signature and seal of a Florida Licensed Surveyor and Mapper.
- 4. The electronic signature hereon is in compliance with the Florida Administrative Code (FAC) 5J-17.062(3)
- 5 The seal appearing on this document was authorized by James R. Shannon, PLS 4671 on 03/10/2022 per 5J17-062(2).

JAMES R. SHANNON JR., P.L.S. #4671 NOT VALID WITHOUT THE SIGNATURE AND THE SEAL OF A FLORIDA LICENSED SURVEYOR AND MAPPER SHANNON SURVEYING, INC. 499 NORTH S.R. 434 – SUITE 2045 ALTAMONTE SPRINGS, FLORIDA, 32714 (407) 774–8372 LB # 6898

DATE OF SURVEY: <u>03/10/2022</u> DRAWN BY: <u>BP</u> SCALE: <u>1" = 30'</u> PB26-PG56-LOT48-UTILITY

SHEET 1 OF 2

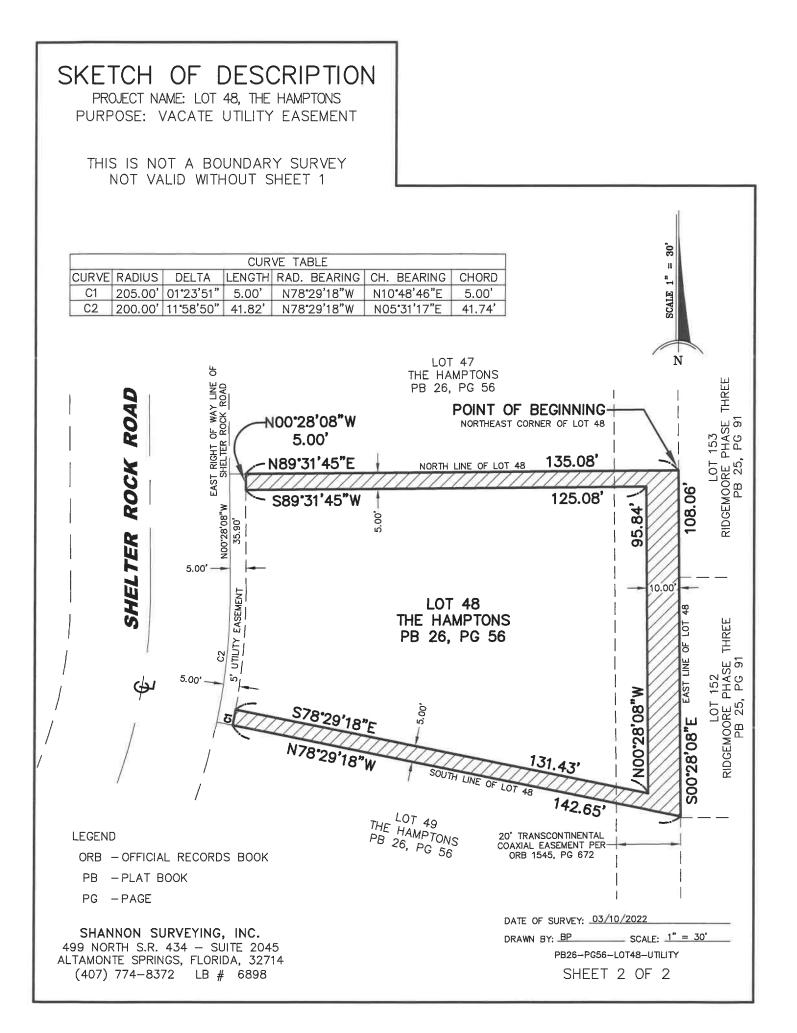


EXHIBIT "B"

ABUTTING PROPERTY OWNERS

Louider Cosmil Louider PL 328355 First-Class Mail Postage & Fees Paid USPS USPS Permit No. G-10 Sender: Please pint your name, address, and ZIP+4<sup>®</sup> in this box<sup>\*</sup> First-Class Mall Postage & Fees Paid USPS Permit No. G-10 Orlando, FL 3263 · Sender: Please print your name, address, and ZIP+4 In this box LOUV des OOS ME 1313 Sheltev ROCK Rd is hilled to be dealed by the product of the produc 32 EE99 9HED 22H9 20H6 0656 DELANDO FUED 9590 9402 6411 1104 5010 25 USPS TRACKING # **USPS TRACKING#** United States Postal Service United States Postal Service First-Class Mail Postage & Fees Paid USPS Permit No. G-10 First-Class Mail Postage & Fees Paid USPS Loudes Cosmo  $\bullet$  Sender: Please print your name, address, and ZIP+4  $\,$  in this box  $^{\bullet}$ Permit No. G-10 Orland PI 32833 Sender. Please print your name, address, and ZIP+4<sup>®</sup> in this box<sup>®</sup> Lourder dosme 1212 Shelter Rock Rd. Orlando FL 32535 all flood and a fight of the state of the st mhlanffahrderennenffitelaffiteluftelufteleter DALENDOR 228 1590 9402 6472 0346 6622 31 9590 9402 6472 0346 6633 68 **USPS TRACKING# USPS TRACKING #** United States Postal Service United States Postal Service NT TODO-UT

ority Mail Express® pistered Mail<sup>14</sup> sistered Mail<sup>14</sup> ature Confirmation mature Confirmation **Domestic Return Receipt** Addressee S Date of Delivery Chrony Nay Express Registred Mailth Prophered Mailth Prophered Mailthe Devery Signature Contimution Restricted Devery Domestic Raturn Receipt Addressee C. Date of Derivery D. Is delivery address different from Item 1? TYes If YES, enter delivery address below. COMPLETE THIS SECTION ON DELIVERY In Priorit Dail COMPLETE THIS SECTION ON DELIVERY Adult Signature
Definition
Control Signature
Control Multiperiod
Control Multiper 3. Service Type
3. Service Type
1. Addit Signature
1. Addit Signature
1. Addit Signature
1. Certified Maile
1. Collect on Delivery
1. Collect on Delivery Restricted Delivery B. Received by (Printed Name) sd Mall Restricted Delivery B. Received by (Printed Name) ed Mail Restricted Delivery Service Type A. Signature A. Signature × × 7021 0950 0002 2786 2663 las Xintens 1216 Shelter Rock Bel 7013 0600 0000 3755 6294 PS Form 3811, July 2020 PSN 7530-02-000-9053 9590 9402 6911 1104 5010 25 Attach this card to the back of the malipiece, Print your name and address on the reverse so that we can return the card to you. PS Form 3811, July 2020 PSN 7530-02-000-9053 Attach this card to the back of the maliplece, Orlando P1 3283. Fernanda Pauly Lopes Criando PL 32835 Print your name and address on the reverse Ricado Roberto Rocha 9590 9402 6472 0346 6622 31 1374 country indge 81 9 Artinia Number (Thanstar from cervice lane) SENDER: COMPLETE THIS SECTION so that we can return the card to you. SENDER: COMPLETE THIS SECTION or on the front If space permits. or on the front if space permits. Complete items 1, 2, and 3. Complete items 1, 2, and 3. 1. Article Addressed to: Prioutry Mail Express®
Repairmed Native
Repairmed Native
Repairmed Native
Signature Confirmation
Signature Confirmation
Restricted Delivery Domestic Return Receipt Phonty Mail Express®
Proprised Mail"
Regretered Mail Restricted
Definery Confirmation
Signature Confirmation
Regreture Confirmation Agent Domestic Return Receipt C Date of Delivery C. Date of Delivery Degent D. Is delivery address different from tern 1? [] Yes If YES, enter delivery address below: [] No D. Is delivery address different from item 17 D Yes If YES, enter delivery address below: D No COMPLETE THIS SECTION ON DELIVERY COMPLETE THIS SECTION ON DELIVERY 3. Service Type 1 Aduit Signature 1 Aduit Signature 1 Cartined Mail® 1 Cartined Mail® 1 Control on Delivery 1 Collect on Delivery Restricted Delivery on Delivery on Delivery Restricted Delivery B. Received by Arhited Name) red Mail Restricted Delivery Adult Signature Restricted Delivery Adult Signature Restricted Delivery Certified Mail® Certified Mail Restricted Delivery B. Received by (Printed Name) red Mell red Mail Restricted Delivery ver \$500) Mr. A. Signature A. Signaturo × × 0000000 Orlando FL 3283S 1206 Sherter Rock Rid 7014 0150 0002 2928 3815 Judya Kerwin Wellot 7013 0600 0000 3755 6270 Dodiya Handani Iugs Saddleridg Di 01 10100 FL32835 PS Form 3811, July 2020 PSN 7530-02-000-8050 Attach this card to the back of the maliplece, or on the front if space permits.
Atticle Addressed to: PS Form 3811. July 2020 PSN 7530-02-000-9053 9590 9402 6472 0346 6633 75 Print your name and address on the reverse 9690 9402 6472 0346 6633 68 Attach this card to the back of the maliplece. Point your hanke and address on the reverse so that we can return the card to you. SENDER: COMPLETE THIS SECTION no that we can return the Gard to you. SENDER: COMPLETE THIS SECTION or on the front if space permits. Complete items 1, 2, and 3. Complete items 1, 2, and 3, Arcolo Addressed to:

## EXHIBIT "C"

## **UTILITY LETTERS**

To: AT&T 1227 S. Division Ave. Orlando FL 32805

Attn: Thainel Braschi

Date: September 26, 2021

Subject: Letter Of No Objection/ Petition to Vacate:

Dear Thainel:

I am in the process of requesting that Orange County vacate that portion of a 20' Transcontinental Coaxeal Easement on the back of my house, as shown on the copy of the enclosed map. The site address is 1212 Shelter Rock Rd; Orlando FL 32835, and lies within the subdivision found in Plat Book 26, Pages 56-57. Part of the vacation process is to provide letters showing no objection from utility companies who have jurisdiction in the neighborhood.

Please review your records, complete the form below and return this letter to me. If you have any questions, please contact Lourdes Cosme at 305-384-8764.

Sincerely,

Lourdes Cosme 1212 Shelter Rock Rd, Orlando FL 32835 305-384-8764 lourdescosme33@yahoo.com

The subject parcel is Not within our service area. The subject parcel is within our service area. We do not have any facilities within the easement/right of way. We have no objection to the vacation. The subject parcel is within our service area. We object to the vacation.

\_ The subject parcel is within our service area. We object to the vacation.

Additional comments:

Signature:	Albandy;	
Print Name:	Mainel A Braschi	
Title:	Mgr Osp Plng & Engrg Design	
Date:	10/08/2021	

Construction Department 3767 All American Blvd Orlando Fl. 32810



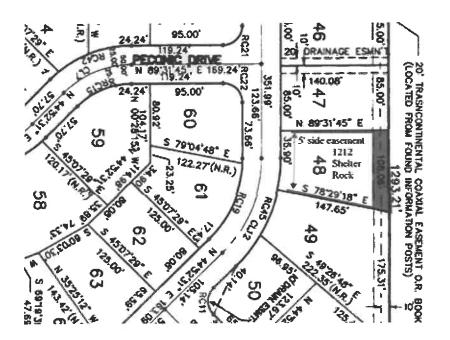
November 16, 2021

Julie Alber Assistant Project Manager Public Works 4200 S John Young Pkwy Orlando, Fl.

Re: Vacate Easement 5ft sides of lot 48

Dear Ms. Alber:

Spectrum has reviewed this request to vacate the following 5ft side easements on the north & south sides of lot 48 along with the 20ft rear easement. Spectrum has no objection to the vacation as shown in this highlight drawing below:



If you need and additional information, please contact me at my office 407-532-8511.

Sincerely, 7nacey Domostoy Tracey Domostoy Construction Supervisor Charter- Spectrum

Cc: E-mailed julie.alber@ocfl.net Chris@unicorp.com lourdescosme33@yahoo.com



Oct. 12, 2021

Via email: lourdescosme33@yahoo.com

Ms. Lourdes Cosme 1212 Shelter Rock Road Orlando, Florida 32835

### RE: Vacation of Platted Easement Orange County, Florida

Dear Ms. Cosme:

Please be advised that Duke Energy has "no objection" to the vacation and abandonment of the 5.00 foot Utility easements along the North and South AND the 10.00 foot Drainage easement along the East all being of Lot 48, THE HAMPTONS, as recorded in Plat Book 26, Page 56, of the Public Records of Orange County, Florida, <u>LESS</u> the West 5.00 Utility Easement along the front of said lot.

If I can be of further assistance, please do not hesitate to contact me.

Sincerely,

*Jrma Cuadra* Irma Cuadra Senior Research Specialist



PUBLIC WORKS DEPARTMENT, DEVELOPMENT ENGINEERING DIVISION Pedro L. Medina, P.E., Manager 4200 South John Young Parkway • Orlando, Florida 32839-9205 407-836-7904 • Fax 407-836-8003 e-mail: pedro.medina@ocfl.net

November 22, 2021

Domingo Colon Lake Apopka Natural Gas P.O. Box 783007 Winter Garden, FL 34778-3007

Petition to Vacate: The Hamptons

Dear Mr. Colon,

The owner of the property located at 1212 Shelter Rock Road is requesting to vacate two 5 foot wide utility easements along the side property lines and a 10 foot wide utility easement along the rear property line of her residential lot located at 1212 Shelter Rock Road within The Hamptons Subdivision in west Orange County. Public interest was created by the plat of The Hamptons as recorded in Plat Book 26, Page 56 of the public records of Orange County, Florida

The petitioner wishes to vacate in order to obtain building permits to construct a retaining all along the property line to deter erosion. Part of the vacation process is to provide letters showing no objection from utility companies who have jurisdiction in the neighborhood.

Please review your records, complete the form below and return this letter to me.

Sincerely,

Julie Alber

\_\_\_\_ The subject parcel is NOT within our service area.

 $\underline{X}$  The subject parcel is within our service area. We do not have any facilities within the right-of-way. We have no objection to the vacation.

\_\_\_\_\_ The subject parcel is within our service area. We object to the vacation.

Additional comments:

Signature: Print Name: Title: Date:

Domingo Coloff Gas Construction/Permitting Specialist 11/22/2021

September 15, 2021

To: Orange County Utilities 9150 Curry Ford Rd Orlando FL 32832 Attn: Alex Moncaleano Utilities Engineering

#### Subject: Letter Of No Objection/Petition to Vacate:

Dear Mr./Mrs.

I am in the process of requesting that Orange County vacate that portion of a 5' Utility Easements on the left and right side of the house as have included a map. The site address is 1212 Shelter Rock rd, Orlando Fl 32835 and lies within the subdivision found in Plat Book 26, Page 56-57. Part of the vacation process is to provide letters showing no objection from utility companies who have jurisdiction in the neighborhood. A \$60 check it's enclosed.

Please review your records, complete the form below and return this letter to me. If you have any questions, please contact Lourdes Cosme at 305-384-8764.

Sincerely,

Lourdes Cosme 1212 Shelter Rock Rd, Orlando, FL 32835

\_\_\_\_\_ The subject parcel is **NOT** within our service area.

- The subject parcel is within our service area. We do not have any facilities
- within the right-of-way. We have no objection to the vacation.
- The subject parcel is within our service area. We object to the vacation.

Additional comments:

X The subject parcel is within OCU service area. We **do** have facilities within the right-of-way. We do not have facilities within the requested area to vacate We have **no objection** to the vacation.

Signature: Print Name:	Alexander Moncaleano		
Title:	Assistant Project Manager Utilities Engineering		
Date:	November 2, 2021		

## **STAFF COMMENTS**



PUBLIC WORKS DEPARTMENT - DEVELOPMENT ENGINEERING DIVISION DIANA M. ALMODOVAR, P.E., *Manager* 4200 South John Young Parkway - Orlando, Florida 32839-9205 407-836-7974 - Fax 407-836-8003 e-mail: diana.almodovar@ocfl.net

March 9, 2022

Dear Lourdes Cosme

The following divisions have Approved the Petition to Vacate and have provided the following comments below.

**EPD Review** 

Please contact Nicole Salvatico at 407-836-1494 with any questions.

**Real Estate Management Review** 

Please contact Elizabeth (Beth) Jackson at 407-836-7099 with any questions.

# Property Record - 34-22-28-3313-00-480

Orange County Property Appraiser • http://www.ocpafl.org

### Property Summary as of 09/14/2021

#### **Property Name**

1212 Shelter Rock Rd

Names Cosme Lourdes

Municipality ORG - Un-Incorporated

**Property Use** 0103 - Single Fam Class III Mailing Address 1212 Shelter Rock Rd Orlando, FL 32835-8031

**Physical Address** 1212 Shelter Rock Rd Orlando, FL 32835



**QR Code For Mobile Phone** 



282234331300480 08/29/2006

### **Property Features**

### **Property Description**

THE HAMPTONS 26/56 LOT 48

### **Services for Location**

### Schools

Metrowest (Elementary)

Principal Office Phone Grades Dr. Xhuljeta Gjini 407.296.6450 2019: C | 2018: C | 2017: C



Olympia (High School)	
Principal	Christy Lyn Gorberg
Office Phone	407.905.6400
Grades	2019: A   2018: B   2017: B
Gotha (Middle School)	
Principal	Monica Emery
Office Phone	407.521.2360
Grades	2019: B   2018: C   2017: A

### Community/Neighborhood Association

Name	The Hamptons of Orlando Community Association, Inc.
Gated?	No
Number Of Households	128

### **Utilities/Services**

Electric	Duke Energy
Water	Orange County
Recycling (Friday)	Orange County
Trash (Friday)	Orange County
Yard Waste (Monday)	Orange County

### **Elected Officials**

State Senate	Randolph Bracy
County Commissioner	Nicole Wilson
State Representative	Geraldine F. "Geri" Thompson
US Representative	Val Demings
School Board Representative	Pam Gould
Orange County Property Appraiser	Amy Mercado

Specific Project Expenditure Report (Revised November 5, 2010)

For use as of March 1, 2011

For Staff Use Only: Initially submitted on Updated On

Project Name (as filed)

Case or Bid No.

### **ORANGE COUNTY SPECIFIC PROJECT EXPENDITURE REPORT**

This lobbying expenditure form shall be completed in full and filed with all application submittals. This form shall remain cumulative and shall be filed with the department processing your application. Forms signed by a principal's authorized agent shall include an executed Agent Authorization Form.

This	is	the initial Form:
This	is	a Subsequent Form:

8.1	~~	
	-	
	÷.,	

#### Part I Please complete all of the following:

Name and Address of Principal (legal name of entity or owner per Orange County tax rolls): Lourdus Cosme 1212 Shelfer Road Road Orlando, RC 37825

Name and Address of Principal's Authorized Agent, if applicable:

List the name and address of all lobbyists, consultants, contractors, subcontractors, individuals or business entities who will assist with obtaining approval for this project. (Additional forms may be used as necessary.)

1,	Name and address of individual or business entity:
2.	Name and address of individual or business entity:
3.	Name and address of individual or business entity:
4.	Name and address of individual or business entity: Are they registered Lobbyist? Yes or No
5.	Name and address of individual or business entity: Are they registered Lobbyist? Yes or No
6.	Name and address of individual or business entity:
7.	Name and address of individual or business entity: Are they registered Lobbyist? Yes or No
8.	Name and address of individual or business entity: Are they registered Lobbyist? Yes or No

	For Staff Use Only:
Specific Project Expenditure Report (Revised November 5, 2010)	Initially submitted on
For use as of March 1, 2011	Updated On
	Project Name (as filed)
	Case or Bid No.

#### Part II Expenditures:

For this report, an "expenditure" means money or anything of value given by the principal and/or his/her lobbyist for the purpose of lobbying, as defined in section 2-351, Orange County Code. This may include public relations expenditures including, but not limited to, petitions, fliers, purchase of media time, cost of print and distribution of publications. However, the term "expenditure" **does not** include:

- Contributions or expenditures reported pursuant to chapter 106, Florida Statutes:
- Federal election law, campaign-related personal services provided without compensation by individuals volunteering their time;
- Any other contribution or expenditure made by or to a political party:
- Any other contribution or expenditure made by an organization that is exempt from taxation under 26 U.S.C. s. 527 or s. 501(c)(4), in accordance with s.112.3215, Florida Statutes; and/or
- Professional fees paid to registered lobbyists associated with the project or item.

The following is a complete list of all lobbying expenditures and activities (including those of lobbyists, contractors, consultants, etc.) incurred by the principal or his/her authorized agent and expended in connection with the above-referenced project or issue. You need not include de minimus costs (under \$50) for producing or reproducing graphics, aerial photographs, photocopies, surveys, studies or other documents related to this project.

Date of Expenditure	Name of Party Incurring Expenditure	Description of Activity	Amount Paid
		TOTAL EXPENDED THIS REPORT	\$ \$

For Staff Use Only:
Initially submitted on
Updated On
Project Name (as filed)
Case or Bid No.

- ----

#### Part III **ORIGINAL SIGNATURE AND NOTARIZATION REQUIRED**

I hereby certify that information provided in this specific project expenditure report is true and correct based on my knowledge and belief. I acknowledge and agree to comply with the requirement of section 2-354, of the Orange County code, to amend this specific project expenditure report for any additional expenditure(s) incurred relating to this project prior to the scheduled Board of County Commissioner meeting. I further acknowledge and agree that failure to comply with these requirements to file the specific expenditure report and all associated amendments may result in the delay of approval by the Board of County Commissioners for my project or item, any associated costs for which I shall be held responsible. In accordance with s. 837.06, Florida Statutes, I understand and acknowledge that whoever knowingly makes a false statement in writing with the intent to mislead a public servant in the performance of his or her official duty shall be guilty of a misdemeanor in the second degree, punishable as provided in s. 775.082 or s. 775.083, Florida Statutes.

Date:  $\frac{l|3|2|}{2|}$ 

Signature of  $\triangle$  Principal or  $\triangle$  Principal's Authorized Agent

(check appropriate box) PRINT NAME AND TITLE: Louydes Cosyle / Uwner

#### STATE OF FLORIDA COUNTY OF Orange

I certify that the foregoing instrument was acknowledged before me this and day of Now, 20 21 by wards Come . He/she is personally known to me or has produced IL DL identification and did/did not take an oath.

Witness my hand and official seal in the county and state stated above on the 3rd day of Nay in the year 2021



Signature of Notary Public

Notary Public for the State of Florida My Commission Expires: 1Aug 8, 2322

Staff signature and date of receipt of form Staff reviews as to form and does not attest to the accuracy or veracity of the information provided herei

S:dcrosby\ ethics pkg - final forms and ords\2010 workgroup\specific project expenditure form 3-1-11

Page | 3 of 3

OC CE FORM 2D FOR DEVELOPMENT-RELATED ITEMS (November 5, 2010) For use after March 1, 2011

For Staff Use Only:	
Initially submitted on	
Updated on	
Project Name (as filed)	
Case Number	

### RELATIONSHIP DISCLOSURE FORM FOR USE WITH DEVELOPMENT RELATED ITEMS, EXCEPT THOSE WHERE THE COUNTY IS THE PRINCIPAL OR PRIMARY APPLICANT

This relationship disclosure form must be submitted to the Orange County department or division processing your application at the time of filing. In the event any information provided on this form should change, the Owner, Contract Purchaser, or Authorized Agent(s) must file an amended form on or before the date the item is considered by the appropriate board or body.

Part I

	rurdis Cosme	Deer City and 7	(in Code): 17.17	Shilter Road	Dat
Business A	dress (Street/P.O.		, ip Code). <u>+<i>V</i>(</u>	Smarta 100 4	<u></u>
0	hone ( )				
	)				
	)				
INFORMA	TION ON CONT	RACT PURCH	IASER, IF APP	LICABLE:	
Business A	dress (Street/P.O.	Box, City and Z	Cip Code):		
					-
Business I	hone ( )				
Facsimile	)				
INFORM	TION ON AUTH	IORIZED AGE also required to	) be attached)	ABLE:	
Business l	hone ( )				

OC CE FORM 2D FOR DEVELOPMENT-RELATED ITEMS (November 5, 2010) For use after March 1, 2011

For Staff Use Only:	
Initially submitted on	
Updated on	
Project Name (as filed)	_
Case Number	

Part II

IS THE OWNER, CONTRACT PURCHASER, OR AUTHORIZED AGENT A RELATIVE OF THE MAYOR OR ANY MEMBER OF THE BCC?

 $\underline{\qquad} YES \underline{\qquad} NO$ 

IS THE MAYOR OR ANY MEMBER OF THE BCC AN EMPLOYEE OF THE OWNER, CONTRACT PURCHASER, OR AUTHORIZED AGENT?

 $\underline{\qquad}$  YES  $\underline{\checkmark}$  NO

IS ANY PERSON WITH A DIRECT BENEFICIAL INTEREST IN THE OUTCOME OF THIS MATTER A BUSINESS ASSOCIATE OF THE MAYOR OR ANY MEMBER OF THE BCC? (When responding to this question please consider all consultants, attorneys, contractors/subcontractors and any other persons who may have been retained by the Owner, Contract Purchaser, or Authorized Agent to assist with obtaining approval of this item.)

\_\_\_\_YES \_\_\_\_\_\_NO

If you responded "YES" to any of the above questions, please state with whom and explain the relationship:

(Use additional sheets of paper if necessary)

OC CE FORM 2D FOR DEVELOPMENT-RELATED ITEMS (November 5, 2010) For use after March 1, 2011

For Staff Use Only:	
Initially submitted on	
Updated on	
Project Name (as filed)	
Case Number	

### Part III **ORIGINAL SIGNATURE AND NOTARIZATION REQUIRED**

I hereby certify that information provided in this relationship disclosure form is true and correct based on my knowledge and belief. If any of this information changes, I further acknowledge and agree to amend this relationship disclosure form prior to any meeting at which the above-referenced project is scheduled to be heard. In accordance with s. 837.06, Florida Statutes, I understand and acknowledge that whoever knowingly makes a false statement in writing with the intent to mislead a public servant in the performance of his or her official duty shall be guilty of a misdemeanor in the second degree, punishable as provided in s. 775.082 or s. 775.083, Florida Statutes.


Closme

Harries CloseDate: 1/3/2/Signature of  $\triangle Owner, \triangle Contract Purchaser<br/>or <math>\triangle Authorized Agent$ Date: 1/3/2/Print Name and Title of Person completing this form:buydes Cosme/Owner

STATE OF FLORIDA COUNTY OF Orange :

I certify that the foregoing instrument was acknowledged before me this 3 day of November, 2021 by Lourdes Cosme. He/she is personally known to me or has produced \_\_\_\_\_\_ FL DL\_\_\_\_\_ as identification and did/did not take an oath.

Witness my hand and official seal in the county and state stated above on the \_3 day of November, in the year 2021.



form oc ce 2d (relationship disclosure form - development) 3-1-11

## INVOICE



### Orange County Public Works Department 4200 South John Young Parkway Orlando, FL 32839

Invoice To : Lourdes Cosme 1212 Shelter Rock Rd. Orlando, FL 32835		Invoice Invoice Folder #	Date	: , : :	4834471 , Jan 25, 2022 21 198830 000 00 PTV
Case Number :	PTV-21-09-050				
Project Name :	1212 Shelter Rock Road				
FEE DESCRIPTION			A	MOUN.	r T
PTV Application Fee	- 1002-072-2700-4180			1,003.0	0
	ΤΟΤΑ	L:		1,003.0	0
	PAYMENT RECEIVED	<b>D</b> :		0.0	0
	BALANC	E:		1,003.0	- 0

AMSCO		TERNAT	IONA	L MON				000
The Money Supers	tore				1031	222	2776	268
B1 PA OF AMSCOT ORPORATION 0. BOX 25137	DER OF ORAN			ter Roc	kRd	\$10	01/14 200.	00
* 2222776268	NOT VALID FOR M	ND AND 00 MORE THAN ONE TH ISCOT CC BJECT TO THE SERVICE S DOCUMENT HAS					PURCHASER'S S	SIGNATURE O
AMSCO		ITAINS AN "A TERNAT	22 - Se	artificiai L MON	EY O	RDE	- hold at <b>R</b> 27761	
The Money Supersi B1 Pa		GE COUNTY	BCC		1031	222		/2022
				r Rock	-Rd		\$\$3.	Sec.
0. BOX 25137 TAMPA, FL 33622-5137 * 2222776269 le through BancFirst	NOT VALID FOR M		OUSAND FIVE ORPOI	RATION	NE REVERSE		DUNCHASER'S	
0. BOX 25137 TAMPA, FL 33622-5137 * 2222776269 le through BancFirst	CHASER * THREE AND I NOT VALID FOR N AN IRCHASER AND PAYEE ARE SU THE FACE OF THIS	AORE THAN ONE TH SCOT CC BJECT TO THE SERVICE S DOCUMENT HAS		RATION THER TERMS ON BACKGROUN	J The Reverse D on Whit		PURCHASERS	AGNATURE
0. BOX 25137 TAMPA, FL 33622-5137 * 2222776269 le through BancFirst	CHASER * THREE AND I NOT VALID FOR N AN IRCHASER AND PAYEE ARE SU THE FACE OF THIS	ORE THAN ONE THE SCOT CC BUECT TO THE SERVICE DOCUMENT HAS		RATION	J The Reverse D on Whit		PURCHASERS	RGNATURE