# Interoffice Memorandum

September 22, 2020

TO: Mayor Jerry L. Demings and the Board of County Commissioners

FROM: Joseph C. Kunkel, P. E., Director, Public Works Department

CONTACT PERSON: Raymond L.A. Williams, P.E., Manager ( Public Works Engineering Division PHONE NUMBER: (407) 836-7909

PHONE NUMBER: (407) 830-7909

SUBJ: Memorandum of Agreement between Florida Department of Transportation and Orange County Florida for S.R. 434 and Kennedy Boulevard Right-of-Way

The Public Works Department is currently in the right-of-way acquisition phase of the proposed improvements to Kennedy Boulevard from west of Forest City Road (S.R. 434) to east of Wymore Road. Concurrently, the State of Florida, Department of Transportation (FDOT) is finalizing plans to improve Forest City Road (S.R. 434), from State Road 424 to the Seminole County line.

Both FDOT and the County have determined that there are rights-of-way which the County has acquired at the four quadrants of the intersection of Forest City Road (S.R. 434) and Kennedy Boulevard, which are necessary for the construction, operation and maintenance of both projects. FDOT and the County have therefore agreed to establish a Memorandum of Agreement (MOA) that outlines the terms for the parties to work cooperatively on both projects.

The MOA provides for the County to grant a permanent easement over portions of the County owned rights-of-way at no cost to FDOT, which will allow FDOT to construct and maintain the intersection signalization required for both projects.

The County Attorney's Office, Real Estate Management Division, Risk Management Division, and the Engineering Division have reviewed the Memorandum of Agreement and find it acceptable.

Action Requested: Approval and execution of Memorandum of Agreement by and between State of Florida, Department of Transportation and Orange County for right-of-way acquisition and roadway improvements on S.R. 434 at Kennedy Boulevard. District 2

JCK/RLAW/DEC/ilc

Attachments

MOU Orange County FM #239422-1-52-01

APPROVED BY ORANGE COUNTY BOARD OF COUNTY COMMISSIONERS

BCC Mtg. Date: October 13, 2020

# MEMORANDUM OF AGREEMENT

THIS AGREEMENT, made and entered into effective as of the date the last party executes this Agreement, by and between the STATE OF FLORIDA, DEPARTMENT OF TRANSPORTATION, hereinafter called the "DEPARTMENT" and ORANGE COUNTY, a Charter County and a Political Subdivision of the State of Florida (hereinafter referred to as the "COUNTY").

WHEREAS, the **DEPARTMENT** has a roadway improvement project to improve S.R. 434 from S.R. 424 to the Seminole County line, herein the "Project," which is included in the **DEPARTMENT'S** Work Program as FM #239422-1-52-01 ("Department Work Program") and the Project is included in the **COUNTY'S** Capital Improvement Program; and

WHEREAS, the County has a current roadway improvement project to improve Kennedy Boulevard and All American Boulevard that intersects with the **DEPARTMENT'S** Project at the intersection of Kennedy Boulevard/All American Boulevard and S.R. 434; and

WHEREAS, the **COUNTY'S** project requires right of way acquisition that is necessary for the **COUNTY** to construct the **COUNTY'S** project, including the acquisition of real property located at all four (4) quadrants of the intersection of S.R. 434 with Kennedy Boulevard and All American Boulevard that can be utilized by the **COUNTY** for the placement of signalization equipment at the intersection; and

WHEREAS, the **COUNTY** is willing to convey a permanent easement ("easement") over the **COUNTY'S** right of way, as set forth in further detail below, to allow for the **DEPARTMENT** to construct, build, install and maintain equipment and facilities related to the signalization of the intersection, which is part of the **DEPARTMENT'S** Work Program and which is included in the **COUNTY'S** Capital Improvement Program.

# NOW THEREFORE, the **DEPARTMENT** and the **COUNTY** agree as follows:

1. The recitals set forth herein are true and correct and are incorporated herein.

2. The COUNTY agrees to convey a permanent easement in favor of the **DEPARTMENT** to allow the **DEPARTMENT** to construct, build, install, maintain, and reconstruct, as may be necessary from time to time, at the **DEPARTMENT'S** sole cost and expense signalization equipment necessary to operate the traffic signalization system for the intersection.

3. The COUNTY agrees to use its best efforts to convey the easement interest to the DEPARTMENT no later than December 18, 2020, at no cost to the DEPARTMENT.

4. The cost of acquisition of the right of way for the signalization by the COUNTY, if any is necessary, will be at the sole cost of the COUNTY, but all other costs and expenses relating to the signalization equipment shall be paid by the DEPARTMENT.

5. The parties acknowledge and agree that in the event the COUNTY fails to convey the easement to the DEPARTMENT on or before December 18, 2020, then the DEPARTMENT will construct the DEPARTMENT'S Project in a manner that does not rely on the easement interest described herein and will be the signalization designed by the DEPARTMENT for the Project that can be constructed without the conveyance of the easement by the COUNTY to the DEPARTMENT; provided, however, that the DEPARTMENT and the County shall mutually cooperate and agree with each other with respect to any design or construction changes caused by the COUNTY'S inability to convey the easement before December 18, 2020.

6. The proposed signalization system is depicted in Exhibit "A" attached hereto and made a part hereof. The depictions of the easement area(s) are attached hereto as composite Exhibit "B" and made a part hereof.

# MOU Orange County FM #239422-1-52-01

7. Nothing contained herein shall constitute a waiver of sovereign immunity or the provisions of Section 768.28, Florida Statutes, by the **COUNTY**, or a consent to be sued by any party or other person. This Agreement shall not constitute an agreement by either party to assume any liability for the acts, omissions and/or negligence of the other party. This Agreement sets forth the entire agreement and understanding between the parties with regard to the specific matters addressed herein and supersedes all prior negotiations. Each party shall bear their own attorney's fees and costs with respect to this Agreement. This Agreement shall be construed under the laws of the State of Florida. This Agreement may be executed in one or more counterparts each of which shall be determined to be an original and part of the same document.

IN WITNESS WHEREOF, the COUNTY and the DEPARTMENT have executed this Agreement as of the dates set forth below.

# STATE OF FLORIDA DEPARTMENT OF TRANSPORTATION

Name: Loreen C. Bobo, P.E.

 Director of Transportation Operations

 Date:
 11/12/2020

Attest:

Lich

**Executive Secretary** 

Legal Review:



**ORANGE COUNTY, FLORIDA** 

WON By:

for Jerry L. Demings Orange County Mayor OCJ 1 3 2020

Date:

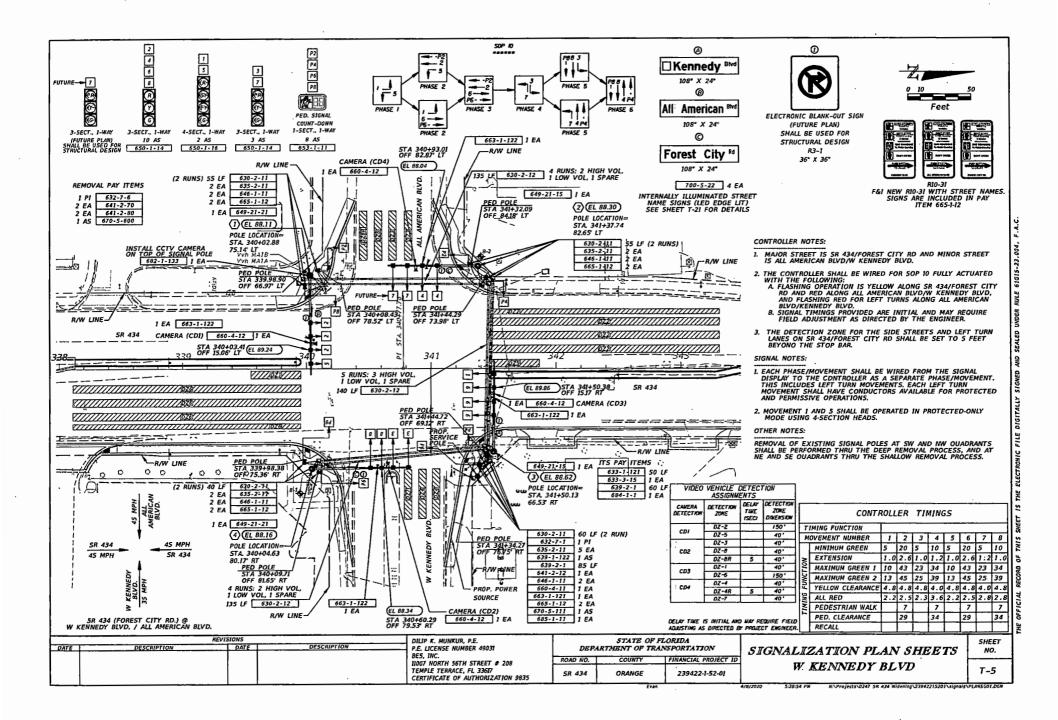
ATTEST: Phil Diamond, CPA, County Comptroller As Clerk of the Board of County Commissioners

Hotil fried By: Deputy Clerk OCT 1 3 2020 Date:

# MEMORANDUM OF AGREEMENT

# EXHIBIT "A"

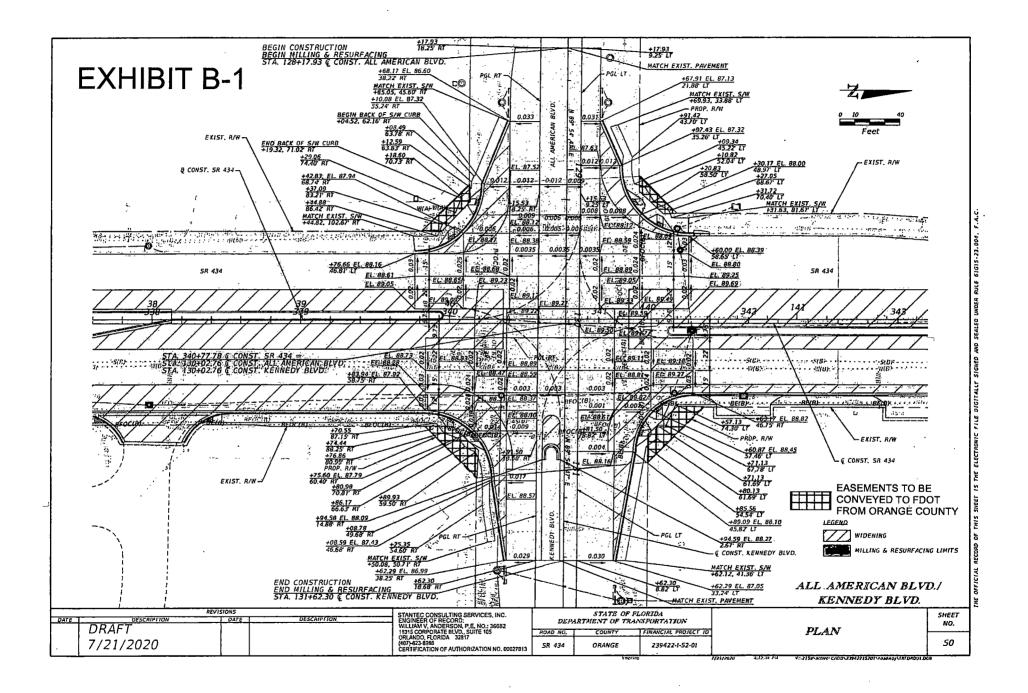
FDOT Proposed Signalization System at the intersection of Kennedy Boulevard/All American Boulevard and S.R. 434



# MEMORANDUM OF AGREEMENT

# COMPOSITE EXHIBIT "B" EXHIBIT B-1 and EXHIBIT B-2

Exhibit B-1: Depiction of the Easement Area(s) at the Intersection of Kennedy Boulevard/All American Boulevard and S.R. 434



# Exhibit B-2: Descriptions of the Right-of-Way(s) acquired by Orange County at the Intersection of Kennedy Boulevard/All American Boulevard and S.R. 434

Parcel 1002 Parcel 1002A Parcel 1003 Parcel 7003A Parcel 7003B Parcel 1084 Parcel 7084A Parcel 7084B Parcel 1087 Parcel 1100

SCHEDULE "A" KENNEDY BOULEVARD PARCEL No.: 1002 PURPOSE: RIGHT-OF-WAY ESTATE: FEE SIMPLE

> PARCEL 1002 LEGAL DESCRIPTION

ALL THAT TRACT OR PARCEL OF LAND LYING IN THE SOUTHEAST 1/4 OF SECTION 33, TOWNSHIP 21 SOUTH, RANGE 29 EAST, ORANGE COUNTY, FLORIDA, BEING A PORTION OF LOT 2, FOREST CITY CORNERS, ACCORDING TO THE PLAT THEREOF, AS RECORDED IN PLAT BOOK 20, PAGE 4, PUBLIC RECORDS OF ORANGE COUNTY, FLORIDA: AND BEING MORE PARTICULARLY DESCRIBED AS FOLLOWS:

COMMENCING AT THE NORTHEAST CORNER OF THE SOUTHEAST QUARTER OF SAID SECTION 33; THENCE N89"54"10"W. ALONG THE NORTH LINE OF THE SOUTHEAST 1/4 OF SAID SECTION 33, A DISTANCE OF 1601.17 FEET TO A POINT: THENCE S00'26'58"E A DISTANCE OF 39.85 FEET TO THE POINT OF INTERSECTION OF THE SOUTHERLY RIGHT-OF-WAY LINE OF ALL AMERICAN BOULEVARD AND THE WEST LINE OF SAID LOT 2, SAID POINT ALSO BEING THE POINT OF BEGINNING; THENCE SB3'31'00"E ALONG SAID SOUTHERLY RIGHT-OF-WAY LINE A DISTANCE OF 101.30 FEET TO A POINT: THENCE S89'18'02"E ALONG SAID SOUTHERLY RIGHT-OF-WAY LINE A DISTANCE OF 76.50 FEET TO A POINT; THENCE S4374'19"E ALONG SAID SOUTHERLY RIGHT-OF-WAY LINE A DISTANCE OF 31.56 FEET TO A POINT ON THE WESTERLY RIGHT-OF-WAY LINE OF FOREST CITY ROAD (STATE ROAD 434); THENCE SOO 26'58"E ALONG SAID WESTERLY RIGHT-OF-WAY LINE A DISTANCE OF 26.80 FEET TO A POINT; THENCE N44'44'11"W A DISTANCE OF 44.87 FEET TO A POINT; THENCE S89'54'45"W A DISTANCE OF 138.06 FEET TO A POINT; THENCE N77'41'11"W A DISTANCE OF 29.83 FEET TO A POINT ON THE WEST LINE OF SAID LOT 2; THENCE NO0°26'58"W ALONG SAID WEST LINE, A DISTANCE OF 24.14 FEET TO THE POINT OF BEGINNING.

CONTAINING 4,443 SQUARE FEET MORE OR LESS.

GENE	RAL N	OTES:
------	-------	-------

- 2.
- THE PURPOSE OF THIS SKETCH IS TO DELINEATE THE DESCRIPTION ATTACHED HERETO. THIS DOES NOT REPRESENT A BOUNDARY SURVEY. THE SURVEYOR HAS NOT ABSTRACTED THE LANDS SHOWN HEREON FOR EASEMENTS AND OR RIGHT-OF-WAY RECORDS. THE BEARINGS SHOWN HEREON ARE BASED ON THE NORTH LINE OF THE S.E. 1/4 OF SECTION 33, TOWNSHIP 21 SOUTH, RANGE 29 EAST, BEING, 3. N BB'S4'10" W, AN ASSUMED DATUM. UNLESS IT BEARS THE SIGNATURE AND ORIGINAL RAISED SEAL OF A FLORIDA LICENSED SURVEYOR AND MAPPER, THIS SKETCH IS FOR INFORMATIONAL 4.
- PURPOSES ONLY 5. THIS SKETCH MAY HAVE BEEN REDUCED IN SIZE BY REPRODUCTION. THIS MUST BE CONSIDERED WHEN OBTAINING SCALED DATA.
- REVISIONS:

REVISIONS: 1. REVISED LEGAL DESCRIPTION, ADDED CROSS ACCESS EASEMENT, AND ADDED PLAT BOOK INFORMATION 8/27/10. PAGE

For:	ORANGE	COUNTY	ENG.	DEPT.	
Date: AUGUST. 2010					
Project No.: 101-01					
Drou	JSH	Chier	4.	нру	

LEGAL DESCRIPTION **KENNEDY BOULEVARD** 

2700 WESTHALL LANE SUTTE 137 MAITLAND, FLORIDA 32751 VOICE: (407) 660-2322 FAX: 660-8223

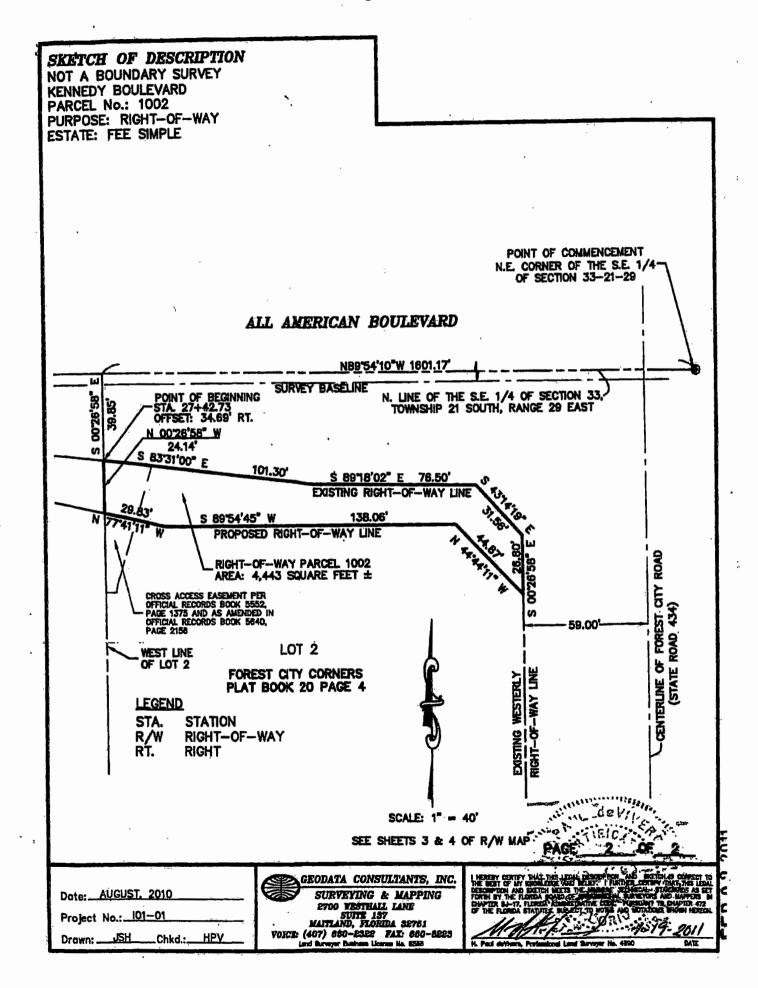
OF

3

f

GEODATA CONSULTANTS, INC.

SURVEYING & MAPPING



SCHEDULE "A" KENNEDY BOULEVARD PARCEL No.: 1002A

# LEGAL DESCRIPTION

ALL THAT TRACT OR PARCEL OF LAND LYING IN THE SOUTHEAST 1/4 OF SECTION 33, TOWNSHIP 21 SOUTH, RANGE 29 EAST, ORANGE COUNTY, FLORIDA, BEING A PORTION OF LOT 2, FOREST CITY CORNERS, ACCORDING TO THE PLAT THEREOF, AS RECORDED IN PLAT BOOK PAGE 4, PUBLIC RECORDS OF ORANGE COUNTY, FLORIDA, AND BEING MORE 20. PARTICULARLY DESCRIBED AS FOLLOWS:

COMMENCING AT THE NORTHEAST CORNER OF THE SOUTHEAST 1/4 OF SECTION 33, TOWNSHIP 21 SOUTH, RANGE 29 EAST, ORANGE COUNTY, FLORIDA, BEING A FOUND RAILROAD SPIKE WITH NO IDENTIFICATION; THENCE NORTH 89'54'10" WEST ALONG THE NORTH LINE OF THE SOUTHEAST 1/4 OF SAID SECTION 33, A DISTANCE OF 1601.17 FEET TO A POINT; THENCE SOUTH 00'26'58" EAST, A DISTANCE OF 36.47 FEET TO THE POINT OF INTERSECTION OF THE EXISTING SOUTHERLY RIGHT OF WAY LINE AS PER LANDS DESCRIBED IN OFFICIAL RECORDS BOOK 4088, PAGES 4479 THROUGH 4483 OF THE PUBLIC RECORDS OF ORANGE COUNTY, FLORIDA AND THE WEST LINE OF LOT 2, FOREST CITY CORNERS, ACCORDING TO THE PLAT THEREOF, AS RECORDED IN PLAT BOOK 20, PAGE 4, PUBLIC RECORDS OF ORANGE COUNTY, FLORIDA, SAID POINT ALSO BEING THE POINT OF BEGINNING; THENCE THE FOLLOWING THREE COURSES ALONG SAID EXISTING SOUTHERLY RIGHT OF WAY LINE; THENCE SOUTH 83'42'51" EAST. A DISTANCE OF 97.65 FEET TO A POINT: THENCE SOUTH 89'54'10" EAST, A DISTANCE OF 80.38 FEET TO A POINT; THENCE SOUTH 37'04'18" EAST, A DISTANCE OF 33.24 FEET TO A POINT. THENCE DEPARTING SAID SOUTHERLY RIGHT OF WAY LINE, RUN NORTH 4314'19" WEST, A DISTANCE OF 29.65 FEET TO A POINT ON THE NORTHERLY LINE OF LANDS DESCRIBED IN OFFICIAL RECORDS BOOK 10368, PAGES 1257 THROUGH 1260 OF THE PUBLIC RECORDS OF ORANGE COUNTY, FLORIDA; THENCE THE FOLLOWING TWO COURSES ALONG SAID NORTHERLY LINE; THENCE NORTH 8918'02" WEST, A DISTANCE OF 76.50 FEET TO A POINT; THENCE NORTH 83'31'00" WEST, A DISTANCE OF 101.30 FEET TO A POINT ON THE WEST LINE OF SAID LOT 2: THENCE NORTH 00"26'58" WEST ALONG SAID WEST LINE, A DISTANCE OF 3.38 FEET TO THE POINT OF BEGINNING.

CONTAINING 757 SQUARE FEET MORE OR LESS.

#### GENERAL NOTES:

- THE PURPOSE OF THIS SKETCH IS TO DELINEATE THE DESCRIPTION ATTACHED HERETO. THIS DOES NOT REPRESENT A 1. BOUNDARY SURVEY.
- A CERTIFICATE OF TITLE INFORMATION PREPARED BY FIRST AMERICAN TITLE INSURANCE COMPANY, DATED DECEMBER 17, 2 2013, FILE NUMBER 2037-3086273/13.00143, WAS REVIEWED BY THE SURVEYOR. EXCEPTIONS LISTED THEREIN (IF ANY) WHICH AFFECT THE PARCEL DESCRIBED HEREON, WHICH CAN BE DELINEATED OR NOTED, ARE SHOWN HEREON.
- 3. THE BEARINGS SHOWN HEREON ARE BASED ON THE NORTH LINE OF THE SOUTHEAST 1/4 OF SECTION 33, TOWNSHIP 21
- SOUTH, RANGE 29 EAST, HAVING A BEARING OF NORTH 89'54'10" WEST, AN ASSUMED DATUM. UNLESS IT BEARS THE SIGNATURE AND ORIGINAL RAISED SEAL OF A FLORIDA LICENSED SURVEYOR AND MAPPER, THIS SKETCH IS FOR INFORMATIONAL PURPOSES ONLY. 4.
- THIS SKETCH MAY HAVE BEEN REDUCED IN SIZE BY REPRODUCTION. THIS MUST BE CONSIDERED WHEN OBTAINING 5 SCALED DATA
- ALL RECORDING REFERENCES SHOWN ON THIS SKETCH REFER TO THE PUBLIC RECORDS OF ORANGE COUNTY, FLORIDA, 6. UNLESS OTHERWISE NOTED.
- 7. THIS SKETCH IS NOT A SURVEY.

## REVISIONS

1. UPDATED SKETCH 2/22/2014.

For: ORANGE COUNTY Date: AUGUST 2012 Project No .: 004-01

Drawn: PMM Chkd .: JMS

LEGAL DESCRIPTION **KENNEDY BOULEVARD** 

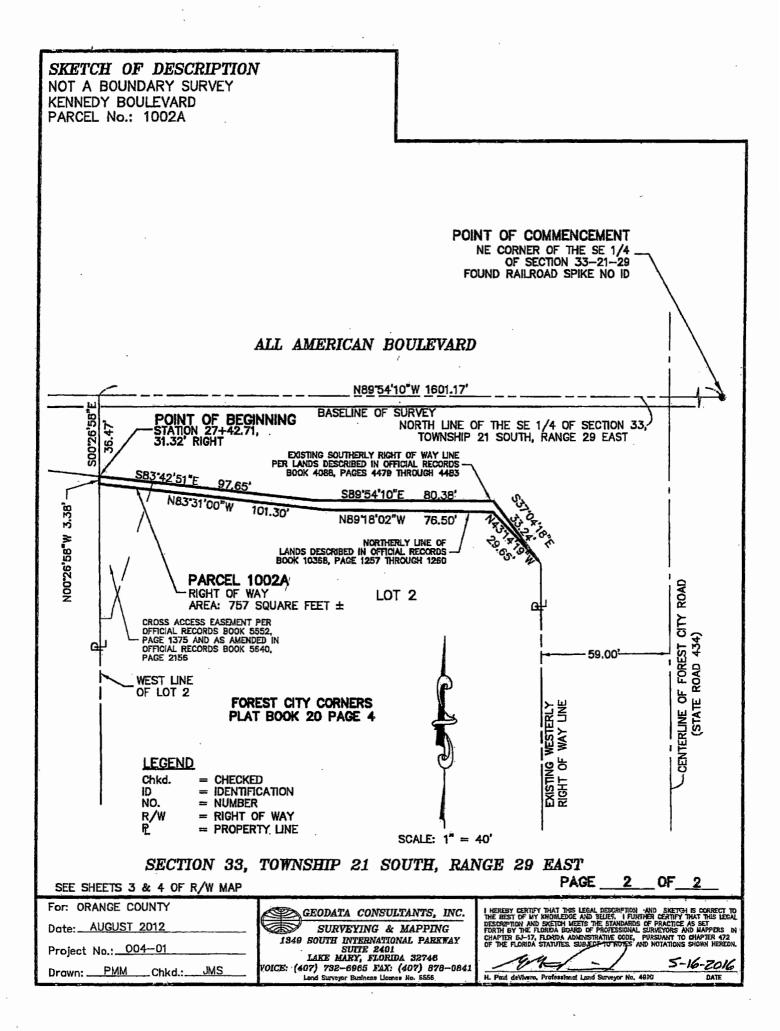
GEODATA CONSULTANTS, INC. SURVEYING & MAPPING 1849 SOUTH INTERNATIONAL PARKWAY SUITE 2401 LAKE MARY, FLORIDA 32746 VOICE: (407) 732-8965 FAX: (407) 878-0841 Land Surveyor Busheas License No. 6556

1

OF

2

PAGE



SCHEDULE "A" KENNEDY BOULEVARD PARCEL No.: 1003

# LEGAL DESCRIPTION

ALL THAT TRACT OR PARCEL OF LAND LYING IN THE SOUTHEAST 1/4 OF SECTION 33. TOWNSHIP 21 SOUTH, RANGE 29 EAST, ORANGE COUNTY, FLORIDA, BEING A PORTION OF LOT 1. EATONVILLE COMMERCIAL CENTER, ACCORDING TO THE PLAT THEREOF, AS RECORDED IN PLAT BOOK 57, PAGES 52 THROUGH 57 OF THE PUBLIC RECORDS OF ORANGE COUNTY, FLORIDA. AND BEING MORE PARTICULARLY DESCRIBED AS FOLLOWS:

COMMENCING AT THE NORTHEAST CORNER OF THE SOUTHEAST 1/4 OF SECTION 33. TOWNSHIP 21 SOUTH. RANGE 29 EAST, ORANGE COUNTY, FLORIDA, BEING A FOUND RAILROAD SPIKE WITH NO IDENTIFICATION; THENCE NORTH 89"54'10" WEST ALONG THE NORTH LINE OF THE SOUTHEAST 1/4 OF SAID SECTION 33, A DISTANCE OF 950.14 FEET TO A POINT; THENCE SOUTH 00'05'50" WEST. A DISTANCE OF 53.06 FEET TO THE POINT OF INTERSECTION OF THE EXISTING RIGHT OF WAY LINE OF KENNEDY BOULEVARD PER ORANGE COUNTY ROAD PLAT BOOK 1, PAGES 88 THROUGH 95 OF THE PUBLIC RECORDS OF ORANGE COUNTY, FLORIDA, AND THE EAST LINE OF LOT 1, EATONVILLE COMMERCIAL CENTER, ACCORDING TO THE PLAT THEREOF, AS RECORDED IN PLAT BOOK 57, PAGES 52 THROUGH 57 OF THE PUBLIC RECORDS OF ORANGE COUNTY, FLORIDA, SAID POINT ALSO BEING THE POINT OF BEGINNING; THENCE CONTINUE SOUTH 00'05'50" WEST ALONG SAID EAST LINE, A DISTANCE OF 8.68 FEET TO A POINT; THENCE SOUTH 89'54'46" WEST ALONG A LINE 8.68 FEET SOUTH OF AND PARALLEL TO SAID EXISTING RIGHT OF WAY LINE OF KENNEDY BOULEVARD. A DISTANCE OF 286.05 FEET TO A POINT; THENCE SOUTH 44"33'36" WEST, A DISTANCE OF 49.25 FEET TO A POINT ON THE EASTERLY RIGHT OF WAY LINE OF FOREST CITY ROAD (STATE ROAD 434) PER SAID PLAT; THENCE NORTH 00"26'39" WEST ALONG SAID EASTERLY RIGHT OF WAY LINE, A DISTANCE OF 18.38 FEET TO A POINT ON SAID SOUTHERLY RIGHT OF WAY LINE OF KENNEDY BOULEVARD: THENCE NORTH 44'33'36" EAST ALONG SAID SOUTHERLY RIGHT OF WAY LINE. A DISTANCE OF 35.61 FEET TO A POINT; THENCE NORTH 89"54"46" EAST ALONG THE NORTH LINE OF SAID LOT 1 AND ALONG SAID EXISTING RIGHT OF WAY LINE, A DISTANCE OF 295.77 FEET TO THE POINT OF BEGINNING.

CONTAINING 3.077 SQUARE FEET MORE OR LESS.

#### GENERAL NOTES:

- THE PURPOSE OF THIS SKETCH IS TO DELINEATE THE DESCRIPTION ATTACHED HERETO. THIS DOES NOT REPRESENT A 1. BOUNDARY SURVEY.
- A CERTIFICATE OF TITLE INFORMATION PREPARED BY FIRST AMERICAN TITLE INSURANCE COMPANY, DATED DECEMBER 17, 2. 2013, FILE NUMBER 2037-3086278/13.00143, WAS REVIEWED BY THE SURVEYOR. EXCEPTIONS LISTED THEREIN (IF ANY) WHICH AFFECT THE PARCEL DESCRIBED HEREON, WHICH CAN BE DELINEATED OR NOTED, ARE SHOWN HEREON.
- 3. THE BEARINGS SHOWN HEREON ARE BASED ON THE NORTH LINE OF THE SOUTHEAST 1/4 OF SECTION 33, TOWNSHIP 21
- SOUTH, RANGE 29 EAST, HAVING A BEARING OF NORTH 89'54'10" WEST, AN ASSUMED DATUM. UNLESS IT BEARS THE SIGNATURE AND ORIGINAL RAISED SEAL OF A FLORIDA LICENSED SURVEYOR AND MAPPER, THIS 4. SKETCH IS FOR INFORMATIONAL PURPOSES ONLY.
- THIS SKETCH MAY HAVE BEEN REDUCED IN SIZE BY REPRODUCTION. THIS MUST BE CONSIDERED WHEN OBTAINING 5. SCALED DATA
- ALL RECORDING REFERENCES SHOWN ON THIS SKETCH REFER TO THE PUBLIC RECORDS OF ORANGE COUNTY, FLORIDA, 6. UNLESS OTHERWISE NOTED.
- THIS SKETCH IS NOT A SURVEY. 7.

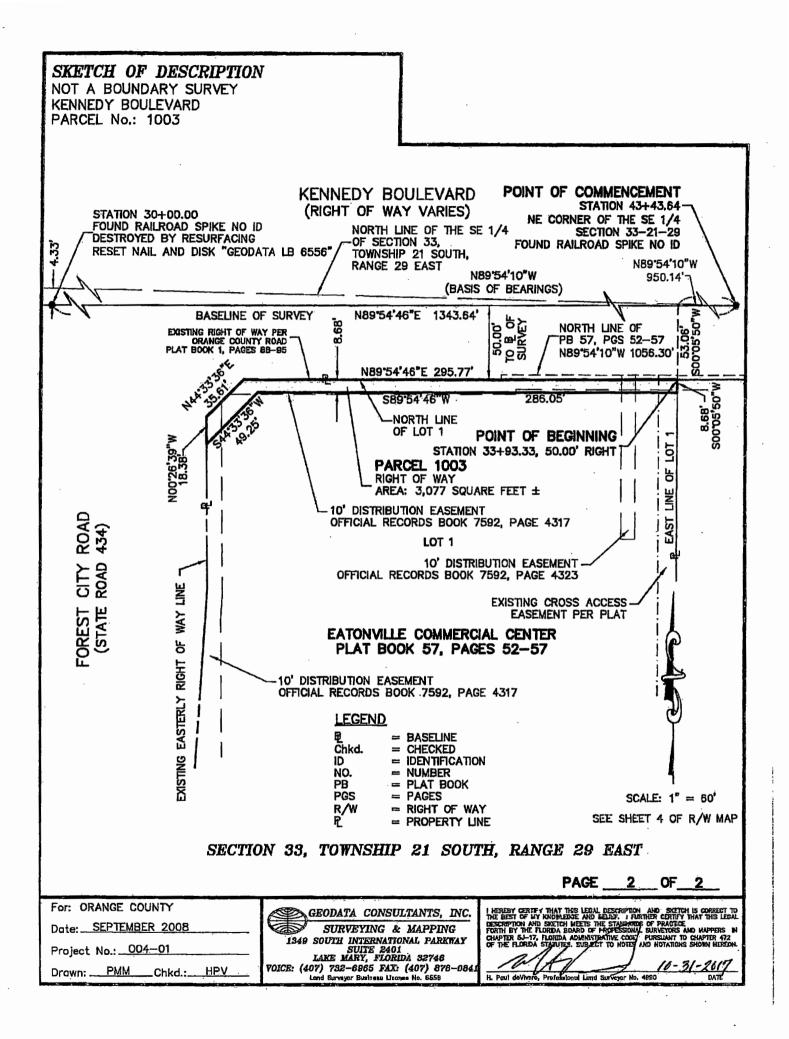
# REVISIONS

- 1. UPDATED SKETCH AND LEGAL DESCRIPTION PER ORANGE COUNTY COMMENTS 1/10/2005.
- UPDATED SKETCH AND LEGAL DESCRIPTION 2/22/2014. 2
- 3. UPDATED SKETCH AND LEGAL DESCRIPTION 4/20/2016.

PAGE	-1	_OF_
------	----	------

2

For: ORANGE COUNTY		GEODATA CONSULTANTS, INC.
Date: SEPTEMBER 2008	LEGAL DESCRIPTION	SURVEYING & MAPPING
Project No.: 004-01	KENNEDY BOULEVARD	1349 SOUTH INTERNATIONAL PARKWAY SUITE 2401 LAKE MARY, FLORIDA 32746
Drawn: PMM Chkd.: HPV		VOICE: (407) 732-6965 FAX: (407) 878-0841 Land Surveyor Burenaus License No. 6556



SCHEDULE "A" KENNEDY BOULEVARD PARCEL No.: 7003A

# LEGAL DESCRIPTION

ALL THAT TRACT OR PARCEL OF LAND LYING IN THE SOUTHEAST 1/4 OF SECTION 33, TOWNSHIP 21 SOUTH, RANGE 29 EAST, ORANGE COUNTY, FLORIDA, BEING A PORTION OF LOT 1, EATONVILLE COMMERCIAL CENTER, ACCORDING TO THE PLAT THEREOF, AS RECORDED IN PLAT BOOK 57, PAGES 52 THROUGH 57 OF THE PUBLIC RECORDS OF ORANGE COUNTY, FLORIDA, AND BEING MORE PARTICULARLY DESCRIBED AS FOLLOWS:

COMMENCING AT THE NORTHEAST CORNER OF THE SOUTHEAST 1/4 OF SECTION 33, TOWNSHIP 21 SOUTH, RANGE 29 EAST, ORANGE COUNTY, FLORIDA, BEING A FOUND RAILROAD SPIKE WITH NO IDENTIFICATION: THENCE NORTH 89°54'10" WEST ALONG THE NORTH LINE OF THE SOUTHEAST 1/4 OF SAID SECTION 33, A DISTANCE OF 950.14 FEET TO A POINT; THENCE SOUTH 00°05'50" WEST. A DISTANCE OF 61.74 FEET TO A POINT ON THE PROPOSED RIGHT OF WAY LINE OF KENNEDY BOULEVARD; THENCE SOUTH 89'54'46" WEST ALONG SAID PROPOSED RIGHT OF WAY LINE OF KENNEDY BOULEVARD, A DISTANCE OF 25.56 FEET TO THE POINT OF BEGINNING; THENCE SOUTH 00'05'09" EAST, A DISTANCE OF 5.00 FEET TO A POINT; THENCE SOUTH 89'54'46" WEST ALONG A LINE 5 FEET SOUTH OF AND PARALLEL TO SAID PROPOSED RIGHT OF WAY LINE OF KENNEDY BOULEVARD, A DISTANCE OF 265.43 FEET TO A POINT ON SAID PROPOSED RIGHT OF WAY LINE OF KENNEDY BOULEVARD; THENCE THE FOLLOWING TWO COURSES ALONG SAID PROPOSED RIGHT OF WAY LINE OF KENNEDY BOULEVARD; THENCE RUN NORTH 44"33'36" EAST, A DISTANCE OF 7.03 FEET TO A POINT; THENCE NORTH 89'54'46" EAST, A DISTANCE OF 260.49 FEET TO THE POINT OF BEGINNING.

CONTAINING 1,315 SQUARE FEET MORE OR LESS.

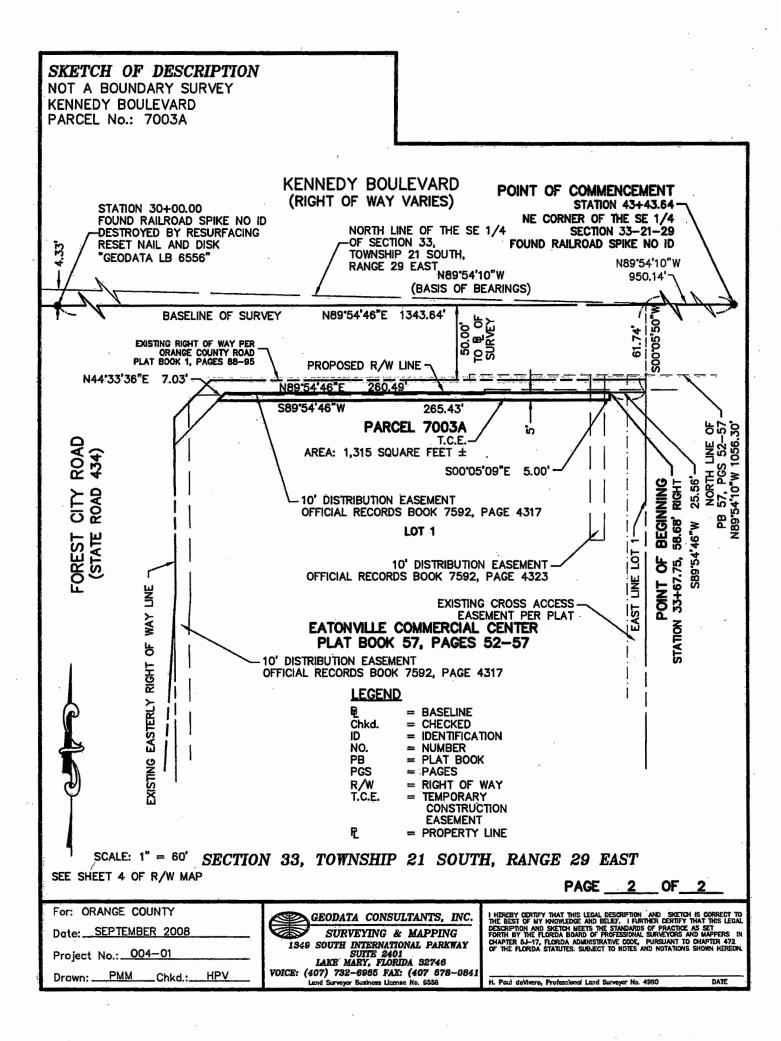
# GENERAL\_NOTES:

- THE PURPOSE OF THIS SKETCH IS TO DELINEATE THE DESCRIPTION ATTACHED HERETO. THIS DOES NOT REPRESENT A 1. BOUNDARY SURVEY.
- A CERTIFICATE OF TITLE INFORMATION PREPARED BY FIRST AMERICAN TITLE INSURANCE COMPANY, DATED DECEMBER 17. 2. 2013, FILE NUMBER 2037-3086278/13.00143, WAS REVIEWED BY THE SURVEYOR. EXCEPTIONS LISTED THEREIN (IF ANY) WHICH AFFECT THE PARCEL DESCRIBED HEREON, WHICH CAN BE DELINEATED OR NOTED, ARE SHOWN HEREON.
- 3. THE BEARINGS SHOWN HEREON ARE BASED ON THE NORTH LINE OF THE SOUTHEAST 1/4 OF SECTION 33, TOWNSHIP 21
- SOUTH, RANGE 29 EAST, HAVING A BEARING OF NORTH 89'54'10" WEST, AN ASSUMED DATUM. UNLESS IT BEARS THE SIGNATURE AND ORIGINAL RAISED SEAL OF A FLORIDA LICENSED SURVEYOR AND MAPPER, THIS 4. SKETCH IS FOR INFORMATIONAL PURPOSES ONLY.
- THIS SKETCH MAY HAVE BEEN REDUCED IN SIZE BY REPRODUCTION. THIS MUST BE CONSIDERED WHEN OBTAINING 5. SCALED DATA
- 6. ALL RECORDING REFERENCES SHOWN ON THIS SKETCH REFER TO THE PUBLIC RECORDS OF ORANGE COUNTY, FLORIDA, UNLESS OTHERWISE NOTED.
- 7. THIS SKETCH IS NOT A SURVEY.

# **REVISIONS:**

- 1. REVISED SKETCH AND LEGAL DESCRIPTION PER COUNTY COMMENTS 9/17/04.
- 2. UPDATED SKETCH AND LEGAL DESCRIPTION 5/15/2014.
- 3. UPDATED SKETCH AND LEGAL DESCRIPTION 4/21/2016.
- 4. REVISED PARCEL CONFIGURATION AND LEGAL DESCRIPTION, SPLIT PARCEL 7003 TO 7003A AND 7003B 06/12/2017.
- 5. REVISED PER ORANGE COUNTY COMMENTS 7/31/2017.

For: ORANGE COUNTY		GEODATA CONSULTANTS, INC.
Date:SEPTEMBER_2008	LEGAL DESCRIPTION	SURVEYING & MAPPING
Project No.:004-01	KENNEDY BOULEVARD	1349 SOUTH INTERNATIONAL PARKWAY SUITE 2401 LAKE MARY, FLORIDA 32746
Drawn: <u>PMM</u> Chkd.: <u>HPV</u>		VOICE: (407) 732-6985 FAX: (407 878-0841



SCHEDULE "A" KENNEDY BOULEVARD PARCEL No.: 7003B

# LEGAL DESCRIPTION

ALL THAT TRACT OR PARCEL OF LAND LYING IN THE SOUTHEAST 1/4 OF SECTION 33, TOWNSHIP 21 SOUTH, RANGE 29 EAST, ORANGE COUNTY, FLORIDA, BEING A PORTION OF LOT 1, EATONVILLE COMMERCIAL CENTER, ACCORDING TO THE PLAT THEREOF, AS RECORDED IN PLAT BOOK 57, PAGES 52 THROUGH 57 OF THE PUBLIC RECORDS OF ORANGE COUNTY, FLORIDA, AND BEING MORE PARTICULARLY DESCRIBED AS FOLLOWS:

COMMENCING AT THE NORTHEAST CORNER OF THE SOUTHEAST 1/4 OF SECTION 33, TOWNSHIP 21 SOUTH, RANGE 29 EAST, ORANGE COUNTY, FLORIDA, BEING A FOUND RAILROAD SPIKE WITH NO IDENTIFICATION: THENCE NORTH 89"54'10" WEST ALONG THE NORTH LINE OF THE SOUTHEAST 1/4 OF SAID SECTION 33, A DISTANCE OF 950.14 FEET TO A POINT; THENCE SOUTH 00'05'50" WEST, A DISTANCE OF 61.74 FEET TO A POINT ON THE PROPOSED RIGHT OF WAY LINE OF KENNEDY SAID POINT ALSO BEING THE POINT OF BEGINNING; BOULEVARD. THENCE CONTINUE SOUTH 00'05'50" WEST ALONG THE EAST LINE OF LOT 1, EATONVILLE COMMERCIAL CENTER, ACCORDING TO THE PLAT THEREOF, AS RECORDED IN PLAT BOOK 57, PAGES 52 THROUGH 57 OF THE PUBLIC RECORDS OF ORANGE COUNTY, FLORIDA, A DISTANCE OF 16.00 FEET TO A POINT; THENCE SOUTH 89'54'46" WEST ALONG A LINE 16 FEET SOUTH OF AND PARALLEL TO SAID PROPOSED RIGHT OF WAY LINE OF KENNEDY BOULEVARD, A DISTANCE OF 25.51 FEET TO A POINT; THENCE NORTH 00'05'09" WEST. A DISTANCE OF 16.00 FEET TO A POINT ON SAID PROPOSED RIGHT OF WAY LINE OF KENNEDY BOULEVARD; THENCE NORTH 89'54'46" EAST ALONG SAID PROPOSED RIGHT OF WAY LINE OF KENNEDY BOULEVARD. A DISTANCE OF 25.56 FEET TO THE POINT OF BEGINNING.

# CONTAINING 409 SQUARE FEET MORE OR LESS.

#### GENERAL NOTES:

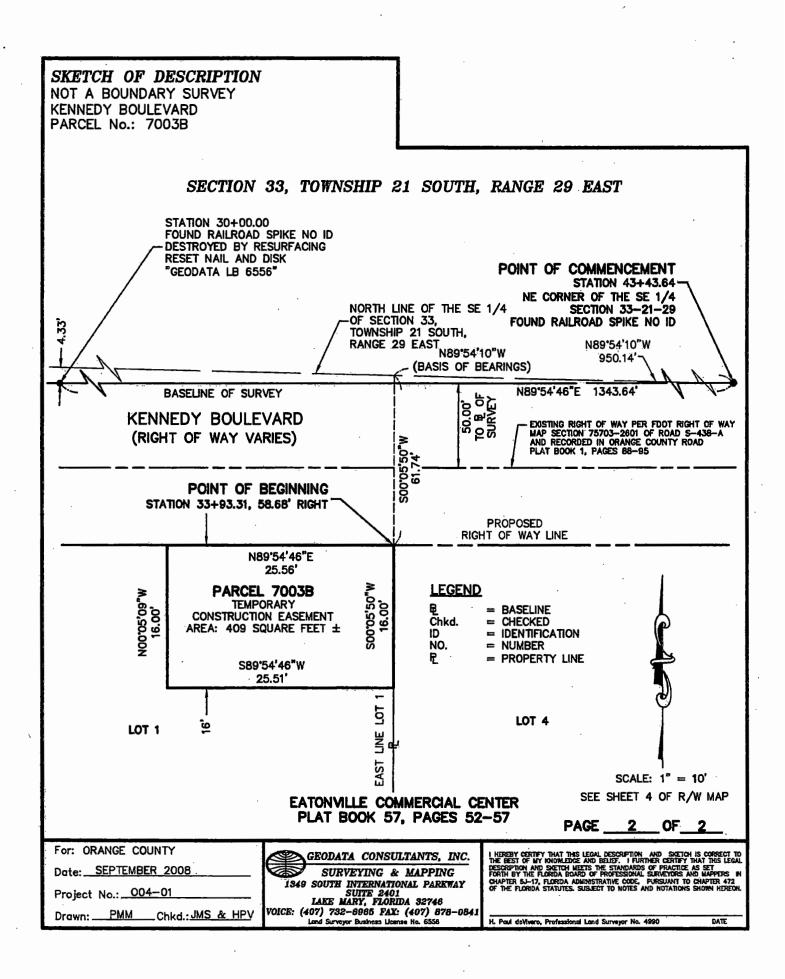
- THE PURPOSE OF THIS SKETCH IS TO DELINEATE THE DESCRIPTION ATTACHED HERETO. THIS DOES NOT REPRESENT A 1. BOUNDARY SURVEY.
- A CERTIFICATE OF TITLE INFORMATION PREPARED BY FIRST AMERICAN TITLE INSURANCE COMPANY, DATED DECEMBER 17, 2. 2013, FILE NUMBER 2037-3086278/13.00143, WAS REVIEWED BY THE SURVEYOR. EXCEPTIONS LISTED THEREIN (IF ANY) WHICH AFFECT THE PARCEL DESCRIBED HEREON, WHICH CAN BE DELINEATED OR NOTED, ARE SHOWN HEREON.
- THE BEARINGS SHOWN HEREON ARE BASED ON THE NORTH LINE OF THE SOUTHEAST 1/4 OF SECTION 33, TOWNSHIP 21 3. SOUTH, RANGE 29 EAST, HAVING A BEARING OF NORTH 89'54'10" WEST, AN ASSUMED DATUM. UNLESS IT BEARS THE SIGNATURE AND ORIGINAL RAISED SEAL OF A FLORIDA LICENSED SURVEYOR AND MAPPER, THIS
- 4. SKETCH IS FOR INFORMATIONAL PURPOSES ONLY.
- THIS SKETCH MAY HAVE BEEN REDUCED IN SIZE BY REPRODUCTION. THIS MUST BE CONSIDERED WHEN OBTAINING 5. SCALED DATA.
- ALL RECORDING REFERENCES SHOWN ON THIS SKETCH REFER TO THE PUBLIC RECORDS OF ORANGE COUNTY, FLORIDA, 6. UNLESS OTHERWISE NOTED.
- 7. THIS SKETCH IS NOT A SURVEY.

# **REVISIONS:**

- 1. REVISED SKETCH AND LEGAL DESCRIPTION PER COUNTY COMMENTS 9/17/04.
- 2. UPDATED SKETCH AND LEGAL DESCRIPTION 5/15/2014.
- 3. REVISED PARCEL CONFIGURATION AND LEGAL DESCRIPTION, SPLIT PARCEL 7003 TO 7003A AND 7003B 06/12/2017.

Project No.: 004-01 KENNEDY BOULEVARD	SURVEYING & MAPPING SOUTH INTERNATIONAL PARKWAY SUITE 2401 LAKE MARY, FLORIDA 32746 407) 732-8985 FAX: (407) 878-0841 Lord Surveyor Business License No. 8556
---------------------------------------	------------------------------------------------------------------------------------------------------------------------------------------------------------------------------

PAGE 1 OF 2



SCHEDULE "A"

KENNEDY BOULEVARD PARCEL No.: 1084

## LEGAL DESCRIPTION

ALL THAT TRACT OR PARCEL OF LAND LYING IN THE NORTHEAST 1/4 OF SECTION 33, TOWNSHIP 21 SOUTH, RANGE 29 EAST, ORANGE COUNTY, FLORIDA, AND BEING MORE PARTICULARLY DESCRIBED AS FOLLOWS:

COMMENCING AT THE NORTHEAST CORNER OF THE SOUTHEAST 1/4 OF SECTION 33, TOWNSHIP 21 SOUTH, RANGE 29 EAST, ORANGE COUNTY, FLORIDA, BEING A FOUND RAILROAD SPIKE WITH NO IDENTIFICATION; THENCE NORTH 89'54'10" WEST ALONG THE SOUTH LINE OF THE NORTHEAST 1/4 OF SAID SECTION 33, A DISTANCE OF 1103.67 FEET TO A POINT; THENCE NORTH 00"22'34" WEST, A DISTANCE OF 36.45 FEET TO A POINT ON THE EXISTING NORTHERLY RIGHT OF WAY LINE OF KENNEDY BOULEVARD PER ORANGE COUNTY ROAD PLAT BOOK 1, PAGES 88 THROUGH 95 OF THE PUBLIC RECORDS OF ORANGE COUNTY, FLORIDA, SAID POINT ALSO BEING THE POINT OF BEGINNING; THENCE SOUTH 89'54'46" WEST ALONG SAID EXISTING NORTHERLY RIGHT OF WAY LINE OF KENNEDY BOULEVARD, A DISTANCE OF 150.68 FEET TO A POINT ON THE EXISTING EASTERLY RIGHT OF WAY LINE OF FOREST CITY ROAD (STATE ROAD 434) PER ORANGE COUNTY DOCUMENT NUMBER 20160396510; THENCE NORTH 41'06'06" WEST ALONG SAID EASTERLY RIGHT OF WAY LINE OF FOREST CITY ROAD, A DISTANCE OF 46.47 FEET TO A POINT ON THE EXISTING EASTERLY RIGHT OF WAY LINE OF FOREST CITY ROAD PER ORANGE COUNTY RIGHT OF WAY MAP OF FOREST CITY ROAD, COUNTY PROJECT LG-1402; THENCE NORTH 00"22'34" WEST ALONG SAID EXISTING EASTERLY RIGHT OF WAY LINE OF FOREST CITY ROAD, A DISTANCE OF 18.30 FEET TO A POINT; THENCE SOUTH 45'13'22" EAST, A DISTANCE OF 53.23 FEET TO A POINT; THENCE NORTH 89'54'46" EAST ALONG A LINE 15.82 FEET NORTH OF AND PARALLEL TO SAID EXISTING RIGHT OF WAY LINE OF KENNEDY BOULEVARD, A DISTANCE OF 143.46 FEET TO A POINT ON THE EAST LINE OF LANDS DESCRIBED IN OFFICIAL RECORDS BOOK 8422, PAGE 4326 OF THE PUBLIC RECORDS OF ORANGE COUNTY, FLORIDA; THENCE SOUTH 00'22'34" EAST ALONG SAID EAST LINE, A DISTANCE OF 15.82 FEET TO THE POINT OF BEGINNING.

CONTAINING 3,036 SQUARE FEET MORE OR LESS.

#### GENERAL NOTES:

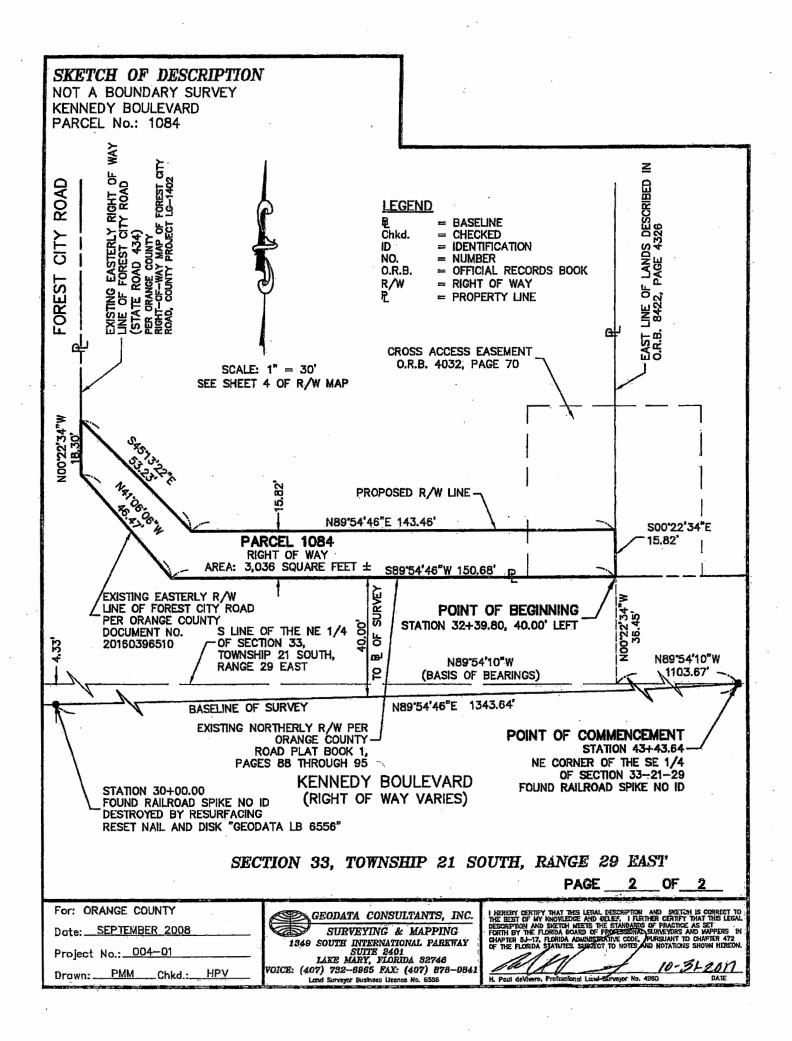
- THE PURPOSE OF THIS SKETCH IS TO DELINEATE THE DESCRIPTION ATTACHED HERETO. THIS DOES NOT REPRESENT A 1. BOUNDARY SURVEY.
- 2. A CERTIFICATE OF TITLE INFORMATION PREPARED BY FIRST AMERICAN TITLE INSURANCE COMPANY, DATED DECEMBER 17, 2013, FILE NUMBER 2037-3086607/13.00143, WAS REVIEWED BY THE SURVEYOR. EXCEPTIONS LISTED THEREIN (IF ANY) WHICH AFFECT THE PARCEL DESCRIBED HEREON, WHICH CAN BE DELINEATED OR NOTED, ARE SHOWN HEREON.
- THE BEARINGS SHOWN HEREON ARE BASED ON THE SOUTH LINE OF THE NORTHEAST 1/4 OF SECTION 33, TOWNSHIP 21 SOUTH, RANGE 29 EAST, HAVING A BEARING OF NORTH 89'54'10" WEST, AN ASSUMED DATUM. UNLESS IT BEARS THE SIGNATURE AND ORIGINAL RAISED SEAL OF A FLORIDA LICENSED SURVEYOR AND MAPPER, THIS з.
- 4. SKETCH IS FOR INFORMATIONAL PURPOSES ONLY.
- 5. THIS SKETCH MAY HAVE BEEN REDUCED IN SIZE BY REPRODUCTION. THIS MUST BE CONSIDERED WHEN OBTAINING SCALED DATA.
- 6. ALL RECORDING REFERENCES SHOWN ON THIS SKETCH REFER TO THE PUBLIC RECORDS OF ORANGE COUNTY, FLORIDA, UNLESS OTHERWISE NOTED.
- 7. THIS SKETCH IS NOT A SURVEY.

## REVISIONS

- REVISED SKETCH AND LEGAL DESCRIPTION PER ORANGE COUNTY COMMENTS 4/24/2006. 1.
- REVISED SKETCH AND LEGAL DESCRIPTION PER ORANGE COUNTY COMMENTS 9/30/2004.
- UPDATED SKETCH AND LEGAL DESCRIPTION 3/13/2014. 3.
- UPDATED SKETCH AND LEGAL DESCRIPTION 4/20/2016. 4.
- 5 UPDATED SKETCH AND LEGAL DESCRIPTION 9/19/2016.

PAGE	1	OF_	2
------	---	-----	---

For: ORANGE COUNTY		GEODATA CONSULTANTS, INC.
Date:SEPTEMBER_2008	LEGAL DESCRIPTION	SURVEYING & MAPPING
Project No.: 004-01	KENNEDY BOULEVARD	1349 SOUTH INTERNATIONAL PARKWAY SUITE 2401 LAKE MARY, FLORIDA 32748
Drawn:Chkd.;HPV		VOICE: (407) 732-6965 FAX: (407) 878-0841



SCHEDULE "A" KENNEDY BOULEVARD PARCEL No.: 7084A

# LEGAL DESCRIPTION

ALL THAT TRACT OR PARCEL OF LAND LYING IN THE NORTHEAST 1/4 OF SECTION 33, TOWNSHIP 21 SOUTH. RANGE 29 EAST, ORANGE COUNTY, FLORIDA, AND BEING MORE PARTICULARLY DESCRIBED AS FOLLOWS:

COMMENCING AT THE NORTHEAST CORNER OF THE SOUTHEAST 1/4 OF SECTION 33, TOWNSHIP 21 SOUTH, RANGE 29 EAST, ORANGE COUNTY, FLORIDA, BEING A FOUND RAILROAD SPIKE WITH NO IDENTIFICATION: THENCE NORTH 89'54'10" WEST ALONG THE SOUTH LINE OF THE NORTHEAST 1/4 OF SAID SECTION 33. A DISTANCE OF 1103.67 FEET TO A POINT; THENCE NORTH 00'22'34" WEST. A DISTANCE OF 52.26 FEET TO A POINT ON THE PROPOSED RIGHT OF WAY LINE OF KENNEDY BOULEVARD; THENCE SOUTH 89'54'46" WEST ALONG SAID PROPOSED RIGHT OF WAY LINE OF KENNEDY BOULEVARD, A DISTANCE OF 31.07 FEET TO THE POINT OF BEGINNING; THENCE CONTINUE SOUTH 89'54'46" WEST ALONG SAID PROPOSED RIGHT OF WAY LINE OF KENNEDY BOULEVARD, A DISTANCE OF 112.39 FEET TO A POINT; THENCE CONTINUE ALONG SAID PROPOSED RIGHT OF WAY LINE OF KENNEDY BOULEVARD NORTH 45°13'22" WEST, A DISTANCE OF 7.09 FEET TO A POINT; THENCE NORTH 89'54'46" EAST ALONG A LINE 5 FEET NORTH OF AND PARALLEL TO SAID PROPOSED RIGHT OF WAY LINE OF KENNEDY BOULEVARD, A DISTANCE 117.39 FEET TO A POINT; THENCE SOUTH 00°22'34" EAST, A DISTANCE OF 5.00 FEET TO THE POINT OF BEGINNING.

# CONTAINING 574 SQUARE FEET MORE OR LESS.

# GENERAL NOTES:

- THE PURPOSE OF THIS SKETCH IS TO DELINEATE THE DESCRIPTION ATTACHED HERETO. THIS DOES NOT REPRESENT A 1. BOUNDARY SURVEY.
- A CERTIFICATE OF TITLE INFORMATION PREPARED BY FIRST AMERICAN TITLE INSURANCE COMPANY, DATED DECEMBER 17, 2. 2013, FILE NUMBER 2037-3086607/13.00143, WAS REVIEWED BY THE SURVEYOR. EXCEPTIONS LISTED THEREIN (IF ANY) WHICH AFFECT THE PARCEL DESCRIBED HEREON, WHICH CAN BE DELINEATED OR NOTED, ARE SHOWN HEREON.
- THE BEARINGS SHOWN HEREON ARE BASED ON THE SOUTH LINE OF THE NORTHEAST 1/4 OF SECTION 33, TOWNSHIP 21 3.
- SOUTH, RANGE 29 EAST, HAVING A BEARING OF NORTH 89'54'10" WEST, AN ASSUMED DATUM. UNLESS IT BEARS THE SIGNATURE AND ORIGINAL RAISED SEAL OF A FLORIDA LICENSED SURVEYOR AND MAPPER, THIS SKETCH IS FOR INFORMATIONAL PURPOSES ONLY. 4.
- 5. THIS SKETCH MAY HAVE BEEN REDUCED IN SIZE BY REPRODUCTION. THIS MUST BE CONSIDERED WHEN OBTAINING SCALED DATA.
- ALL RECORDING REFERENCES SHOWN ON THIS SKETCH REFER TO THE PUBLIC RECORDS OF ORANGE COUNTY, FLORIDA, 6. UNLESS OTHERWISE NOTED.
- THIS SKETCH IS NOT A SURVEY. 7.

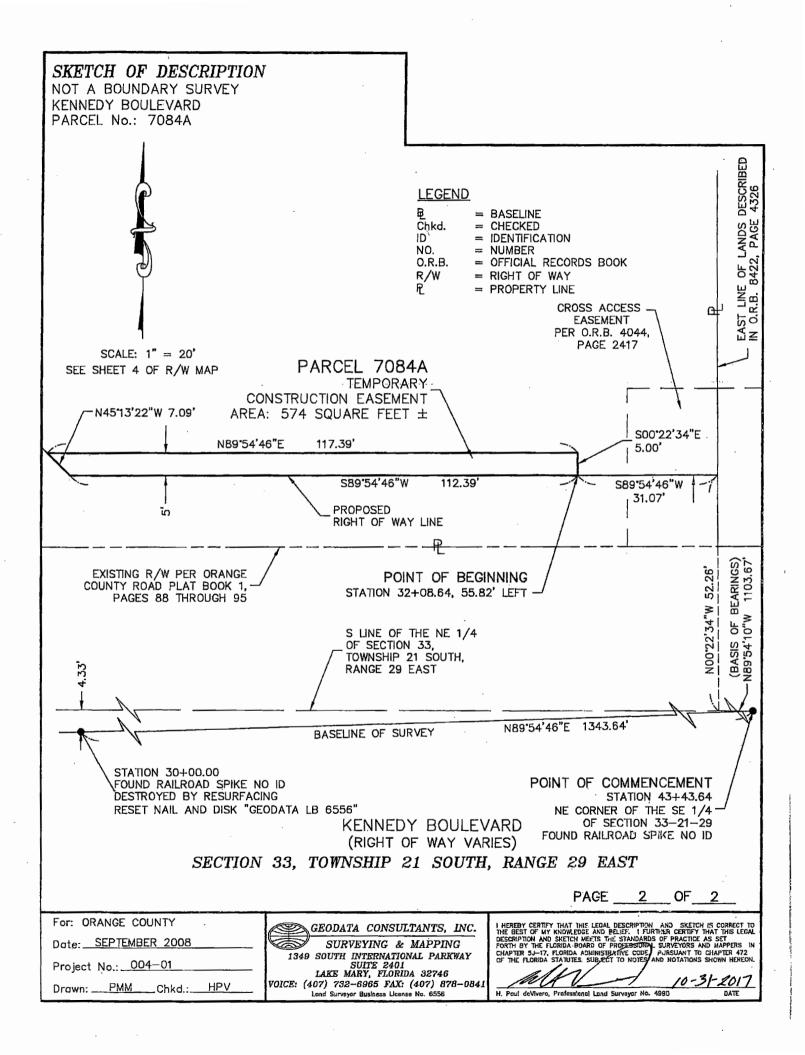
#### REVISIONS:

For

- 1. REVISED SKETCH AND LEGAL DESCRIPTION PER ORANGE COUNTY COMMENTS 4/24/2006.
- REVISED SKETCH AND LEGAL DESCRIPTION PER ORANGE COUNTY COMMENTS 9/30/2004. 2
- UPDATED SKETCH AND LEGAL DESCRIPTION 3/13/2014. 3.
- UPDATED SKETCH AND LEGAL DESCRIPTION 4/21/2016. 4
- REVISED PARCEL CONFIGURATION AND LEGAL DESCRIPTION, SPLIT PARCEL 7084 TO 7084A AND 7084B 06/12/2017. 5.

PAGE 1 OF 2

For: ORANGE COUNTY		GEODATA CONSULTANTS, INC.
Date: SEPTEMBER 2008	LEGAL DESCRIPTION	SURVEYING & MAPPING
Project No.: 004-01	KENNEDY BOULEVARD	1349 SOUTH INTERNATIONAL PARKWAY SUITE 2401 LAKE MARY, FLORIDA 32746
Drawn: PMM Chkd.: HPV	i	VOICE: (407) 732-6965 FAX: (407) 878-0841



SCHEDULE "A"

KENNEDY BOULEVARD PARCEL No.: 7084B

# LEGAL DESCRIPTION

ALL THAT TRACT OR PARCEL OF LAND LYING IN THE NORTHEAST 1/4 OF SECTION 33, TOWNSHIP 21 SOUTH, RANGE 29 EAST, ORANGE COUNTY, FLORIDA, AND BEING MORE PARTICULARLY DESCRIBED AS FOLLOWS:

COMMENCING AT THE NORTHEAST CORNER OF THE SOUTHEAST 1/4 OF SECTION 33, TOWNSHIP 21 SOUTH, RANGE 29 EAST, ORANGE COUNTY, FLORIDA, BEING A FOUND RAILROAD SPIKE WITH NO IDENTIFICATION; THENCE NORTH 89°54'10" WEST ALONG THE SOUTH LINE OF THE NORTHEAST 1/4 OF SAID SECTION 33, A DISTANCE OF 1103.67 FEET TO A POINT; THENCE NORTH 00°22'34" WEST, A DISTANCE OF 52.26 FEET TO A POINT ON THE PROPOSED RIGHT OF WAY LINE OF KENNEDY BOULEVARD, SAID POINT ALSO BEING THE POINT OF BEGINNING; THENCE SOUTH 89°54'46" WEST ALONG SAID PROPOSED RIGHT OF WAY LINE OF KENNEDY BOULEVARD, A DISTANCE OF 31.07 FEET TO A POINT; THENCE NORTH 00°22'34" WEST, A DISTANCE OF 20.00 FEET TO A POINT; THENCE NORTH 89°54'46" EAST ALONG A LINE 20 FEET NORTH OF AND PARALLEL TO SAID PROPOSED RIGHT OF WAY LINE OF KENNEDY BOULEVARD, A DISTANCE OF 31.07 FEET TO A POINT; OF WAY LINE OF KENNEDY BOULEVARD, A DISTANCE OF 31.07 FEET TO A POINT; THENCE NORTH 00°22'34" WEST, A DISTANCE OF 20.00 FEET TO A POINT; THENCE NORTH 89°54'46" EAST ALONG A LINE 20 FEET NORTH OF AND PARALLEL TO SAID PROPOSED RIGHT OF WAY LINE OF KENNEDY BOULEVARD, A DISTANCE OF 31.07 FEET TO A POINT ON THE EAST LINE OF LANDS DESCRIBED IN OFFICIAL RECORDS BOOK 8422, PAGE 4326 OF THE PUBLIC RECORDS OF ORANGE COUNTY, FLORIDA; THENCE SOUTH 00°22'34" EAST ALONG SAID EAST LINE, A DISTANCE OF 20.00 FEET TO THE POINT OF BEGINNING.

CONTAINING 621 SQUARE FEET MORE OR LESS.

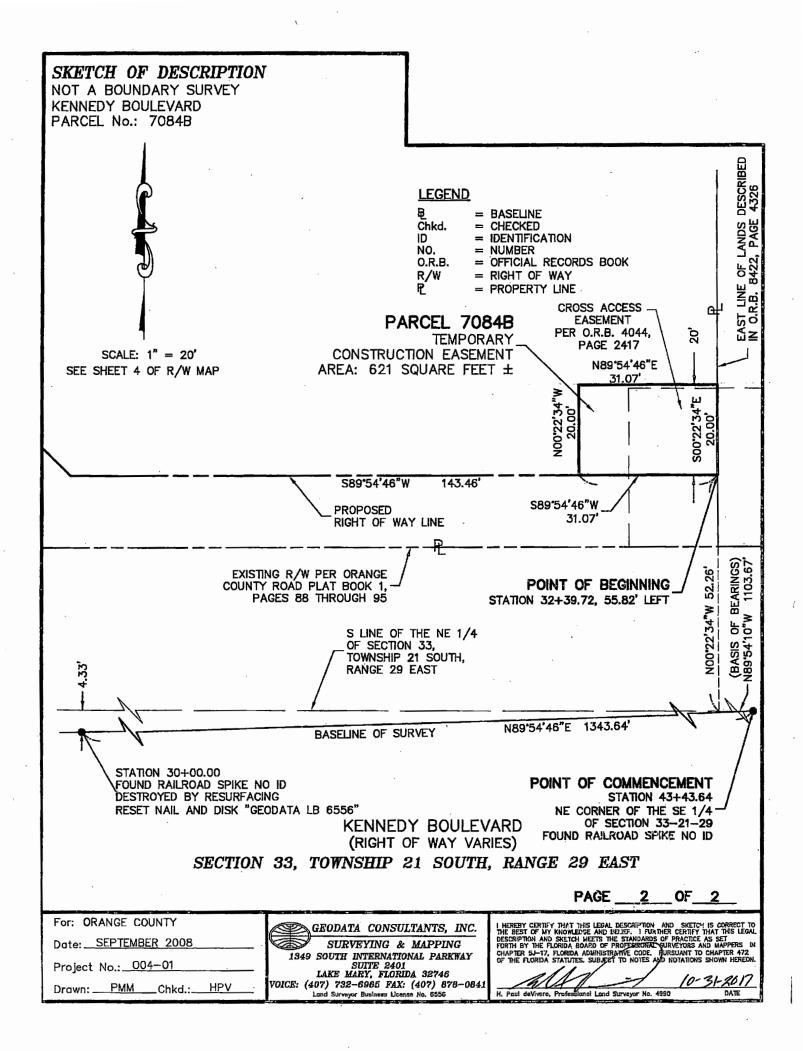
## GENERAL NOTES:

- 1. THE PURPOSE OF THIS SKETCH IS TO DELINEATE THE DESCRIPTION ATTACHED HERETO. THIS DOES NOT REPRESENT A BOUNDARY SURVEY.
- 2. A CERTIFICATE OF TITLE INFORMATION PREPARED BY FIRST AMERICAN TITLE INSURANCE COMPANY, DATED DECEMBER 17, 2013, FILE NUMBER 2037-3086607/13.00143, WAS REVIEWED BY THE SURVEYOR. EXCEPTIONS LISTED THEREIN (IF ANY) WHICH AFFECT THE PARCEL DESCRIBED HEREON, WHICH CAN BE DELINEATED OR NOTED, ARE SHOWN HEREON.
- 3. THE BEARINGS SHOWN HEREON ARE BASED ON THE SOUTH LINE OF THE NORTHEAST 1/4 OF SECTION 33, TOWNSHIP 21 SOUTH, RANGE 29 EAST, HAVING A BEARING OF NORTH 89 54'10" WEST, AN ASSUMED DATUM.
- 4. UNLESS IT BEARS THE SIGNATURE AND ORIGINAL RAISED SEAL OF A FLORIDA LICENSED SURVEYOR AND MAPPER, THIS SKETCH IS FOR INFORMATIONAL PURPOSES ONLY.
- 5. THIS SKETCH MAY HAVE BEEN REDUCED IN SIZE BY REPRODUCTION. THIS MUST BE CONSIDERED WHEN OBTAINING SCALED DATA.
- 6. ALL RECORDING REFERENCES SHOWN ON THIS SKETCH REFER TO THE PUBLIC RECORDS OF ORANGE COUNTY, FLORIDA, UNLESS OTHERWISE NOTED.
- 7. THIS SKETCH IS NOT A SURVEY.

# REVISIONS:

- 1. REVISED SKETCH AND LEGAL DESCRIPTION PER ORANGE COUNTY COMMENTS 4/24/2006.
- 2. REVISED SKETCH AND LEGAL DESCRIPTION PER ORANGE COUNTY COMMENTS 9/30/2004.
- 3. UPDATED SKETCH AND LEGAL DESCRIPTION 3/13/2014.
- 4. UPDATED SKETCH AND LEGAL DESCRIPTION 4/21/2016.
- 5. REVISED PARCEL CONFIGURATION AND LEGAL DESCRIPTION, SPLIT PARCEL 7084 TO 7084A AND 7084B 06/12/2017.

		PAGE
For: ORANGE COUNTY		GEODATA CONSULTANTS, INC.
Date: SEPTEMBER 2008	LEGAL DESCRIPTION	SURVEYING & MAPPING
Project No.:004-01	KENNEDY BOULEVARD	1349 SOUTH INTERNATIONAL PARKWAY SUITE 2401 LAKE MARY, FLORIDA 32746
Drawn:PMMChkd.:HPV		VOICE: (407) 732-6965 FAX: (407) 878-0841 Land Surveyar Business License No. 6556



SCHEDULE "A" KENNEDY BOULEVARD PARCEL No.: 1087

# LEGAL DESCRIPTION

ALL THAT TRACT OR PARCEL OF LAND LYING IN THE NORTHEAST 1/4 OF SECTION 33, TOWNSHIP 21 SOUTH, RANGE 29 EAST, ORANGE COUNTY, FLORIDA, AND BEING MORE PARTICULARLY DESCRIBED AS FOLLOWS:

COMMENCING AT THE NORTHEAST CORNER OF THE SOUTHEAST 1/4 OF SECTION 33, TOWNSHIP 21 SOUTH, RANGE 29 EAST, ORANGE COUNTY, FLORIDA, BEING A FOUND RAILROAD SPIKE WITH NO IDENTIFICATION; THENCE NORTH 89'54'10" WEST ALONG THE SOUTH LINE OF THE NORTHEAST 1/4 OF SAID SECTION 33, A DISTANCE OF 1545.01 FEET TO A POINT; THENCE NORTH 00'24'46" WEST, A DISTANCE OF 31.33 FEET TO A POINT ON THE EXISTING RIGHT OF WAY LINE OF ALL AMERICAN BOULEVARD AS RECORDED IN OFFICIAL RECORDS BOOK 3945, PAGE 1411 OF THE PUBLIC RECORDS OF ORANGE COUNTY, FLORIDA; THENCE CONTINUE NORTH 00"24'46" WEST ALONG THE WEST LINE OF THE EAST 203 FEET OF THE SOUTH 1/2 OF THE SOUTHEAST 1/4 OF THE SOUTHWEST 1/4 OF THE NORTHEAST 1/4 OF SAID SECTION 33, A DISTANCE OF 4.05 FEET TO THE POINT OF BEGINNING: THENCE CONTINUE ALONG SAID WEST LINE NORTH 00'24'46" WEST. A DISTANCE OF 7.91 FEET TO A POINT; THENCE NORTH 89'54'46" EAST, A DISTANCE OF 101.82 FEET TO A POINT ON THE EAST LINE OF LANDS DESCRIBED IN OFFICIAL RECORDS BOOK 5995, PAGE 707 OF THE PUBLIC RECORDS OF ORANGE COUNTY, FLORIDA; THENCE SOUTH 44'01'54" WEST ALONG SAID EAST LINE, A DISTANCE OF 11.85 FEET TO A POINT ON THE SOUTH LINE OF SAID LANDS: THENCE NORTH 89'43'04" WEST ALONG SAID SOUTH LINE, A DISTANCE OF 93.52 FEET TO THE POINT OF BEGINNING.

CONTAINING 803 SQUARE FEET MORE OR LESS.

## GENERAL NOTES:

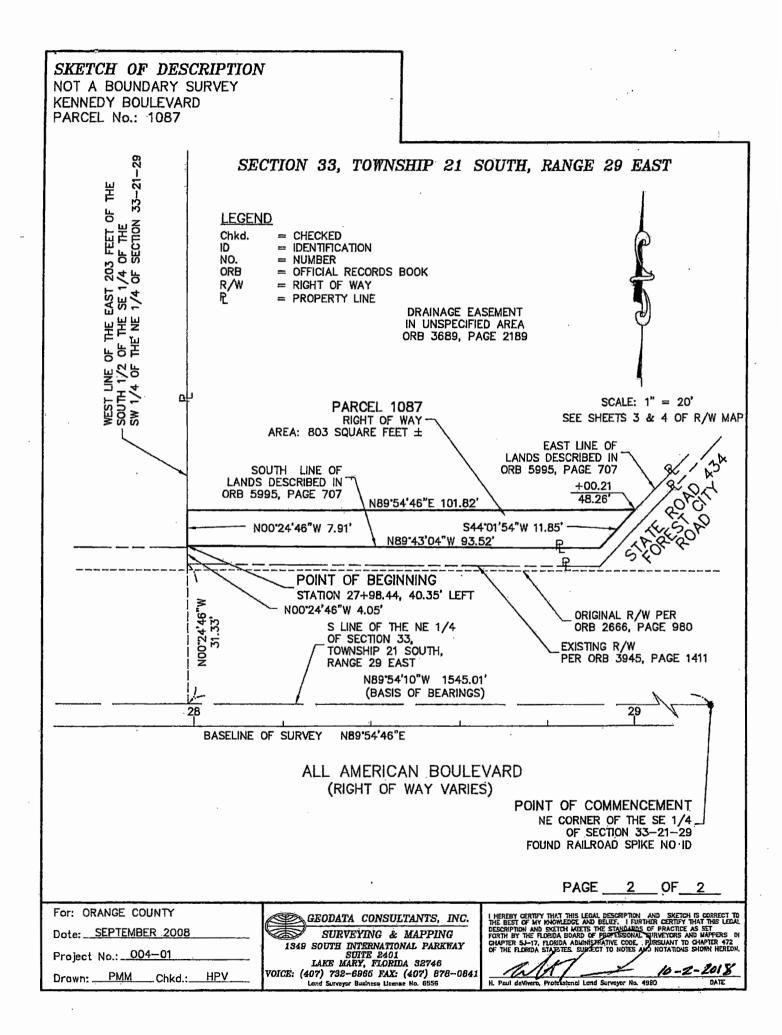
- THE PURPOSE OF THIS SKETCH IS TO DELINEATE THE DESCRIPTION ATTACHED HERETO. THIS DOES NOT REPRESENT A 1. BOUNDARY SURVEY.
- A CERTIFICATE OF TITLE INFORMATION PREPARED BY FIRST AMERICAN TITLE INSURANCE COMPANY, DATED FEBRUARY 26, 2. 2016, FILE NUMBER 2037-3515827/16.00018, WAS REVIEWED BY THE SURVEYOR. EXCEPTIONS LISTED THEREIN (IF ANY) WHICH AFFECT THE PARCEL DESCRIBED HEREON, WHICH CAN BE DELINEATED OR NOTED, ARE SHOWN HEREON.
- THE BEARINGS SHOWN HEREON ARE BASED ON THE SOUTH LINE OF THE NORTHEAST 1/4 OF SECTION 33, TOWNSHIP 21 3. SOUTH, RANGE 29 EAST, HAVING A BEARING OF NORTH 89'54'10" WEST, AN ASSUMED DATUM. UNLESS IT BEARS THE SIGNATURE AND ORIGINAL RAISED SEAL OF A FLORIDA LICENSED SURVEYOR AND MAPPER, THIS
- 4 SKETCH IS FOR INFORMATIONAL PURPOSES ONLY.
- 5. THIS SKETCH MAY HAVE BEEN REDUCED IN SIZE BY REPRODUCTION. THIS MUST BE CONSIDERED WHEN OBTAINING SCALED DATA
- ALL RECORDING REFERENCES SHOWN ON THIS SKETCH REFER TO THE PUBLIC RECORDS OF ORANGE COUNTY, FLORIDA, 6 UNLESS OTHERWISE NOTED.
- THIS SKETCH IS NOT A SURVEY. 7.

# REVISIONS

- 1. REVISED SKETCH AND LEGAL DESCRIPTION PER COUNTY COMMENTS 9/30/2004.
- 2. REVISED SKETCH AND LEGAL DESCRIPTION PER COUNTY COMMENTS 4/24/2006.
- 3. UPDATED SKETCH AND LEGAL DESCRIPTION 3/17/2014.
- 4. UPDATED SKETCH AND LEGAL DESCRIPTION 9/18/2018.

PAGE 1 OF 2

For: ORANGE COUNTY		GEODATA CONSULTANTS, INC.
Date: SEPTEMBER 2008	LEGAL DESCRIPTION	SURVEYING & MAPPING
Project No.: 004-01	KENNEDY BOULEVARD	1349 SOUTH INTERNATIONAL PARKWAY SUITE 2401 LAKE MARY, FLORIDA 32746
Drown:PMM Chkd.:HPV		VOICE: (407) 732-6965 FAX: (407) 878-0841



SCHEDULE "A"

KENNEDY BOULEVARD PARCEL No.: 1100

## LEGAL DESCRIPTION

ALL THAT TRACT OR PARCEL OF LAND LYING IN THE NORTHEAST 1/4 OF SECTION 33, TOWNSHIP 21 SOUTH, RANGE 29 EAST, ORANGE COUNTY, FLORIDA, AND BEING MORE PARTICULARLY DESCRIBED AS FOLLOWS:

COMMENCING AT THE NORTHEAST CORNER OF THE SOUTHEAST 1/4 OF SECTION 33, TOWNSHIP 21 SOUTH, RANGE 29 EAST, ORANGE COUNTY, FLORIDA, BEING A FOUND RAILROAD SPIKE WITH NO IDENTIFICATION; THENCE NORTH 89'54'10" WEST ALONG THE SOUTH LINE OF THE NORTHEAST 1/4 OF SAID SECTION 33, A DISTANCE OF 1545.01 FEET TO A POINT; THENCE NORTH 00 24'46" WEST, A DISTANCE OF 31.33 FEET TO A POINT ON THE EXISTING RIGHT OF WAY LINE OF ALL AMERICAN BOULEVARD AS RECORDED IN OFFICIAL RECORDS BOOK 3945, PAGE 1411 OF THE PUBLIC RECORDS OF ORANGE COUNTY, FLORIDA, SAID POINT ALSO BEING THE POINT OF BEGINNING; THENCE CONTINUE NORTH 00'24'46" WEST ALONG THE WEST LINE OF THE EAST 203 FEET OF THE SOUTH 1/2 OF THE SOUTHEAST 1/4 OF THE SOUTHWEST 1/4 OF THE NORTHEAST 1/4 OF SAID SECTION 33. A DISTANCE OF 4.05 FEET TO A POINT ON THE SOUTH LINE OF LANDS DESCRIBED IN OFFICIAL RECORDS BOOK 5995, PAGE 707 OF THE PUBLIC RECORDS OF ORANGE COUNTY, FLORIDA; THENCE SOUTH 89'43'04" EAST ALONG SAID SOUTH LINE A DISTANCE OF 93.52 FEET TO A POINT ON THE EAST LINE OF SAID LANDS: THENCE NORTH 44'01'54" EAST ALONG SAID EAST LINE A DISTANCE OF 11.85 FEET TO A POINT; THENCE NORTH 89'54'46" EAST, A DISTANCE OF 3.94 FEET TO A POINT ON THE EXISTING RIGHT OF WAY LINE OF STATE ROAD 434; THENCE SOUTH 44'01'54" WEST ALONG SAID EXISTING RIGHT OF WAY LINE OF STATE ROAD 434, A DISTANCE OF 17.50 FEET TO A POINT ON THE EXISTING RIGHT OF WAY LINE OF ALL AMERICAN BOLULEVARD; THENCE NORTH 89'43'04" WEST ALONG SAID EXISTING RIGHT OF WAY LINE OF ALL AMERICAN BOULEVARD, A DISTANCE OF 93.51 FEET TO THE POINT OF BEGINNING.

CONTAINING 420 SQUARE FEET MORE OR LESS.

#### GENERAL NOTES:

For: ORANGE COUNTY

Project No.: 004-01

Dote: <u>SEPTEMBER 2018</u>

- THE PURPOSE OF THIS SKETCH IS TO DELINEATE THE DESCRIPTION ATTACHED HERETO. THIS DOES NOT REPRESENT A 1. BOUNDARY SURVEY.
- A CERTIFICATE OF TITLE INFORMATION PREPARED BY FIRST AMERICAN TITLE INSURANCE COMPANY, DATED FEBRUARY 26, 2 2016, FILE NUMBER 2037-3515827/16.00018, WAS REVIEWED BY THE SURVEYOR. EXCEPTIONS LISTED THEREIN (IF ANY) WHICH AFFECT THE PARCEL DESCRIBED HEREON, WHICH CAN BE DELINEATED OR NOTED, ARE SHOWN HEREON.
- THE BEARINGS SHOWN HEREON ARE BASED ON THE SOUTH LINE OF THE NORTHEAST 1/4 OF SECTION 33, TOWNSHIP 21 3.
- SOUTH, RANGE 29 EAST, HAVING A BEARING OF NORTH 89'54'10" WEST, AN ASSUMED DATUM. UNLESS IT BEARS THE SIGNATURE AND ORIGINAL RAISED SEAL OF A FLORIDA LICENSED SURVEYOR AND MAPPER, THIS 4. SKETCH IS FOR INFORMATIONAL PURPOSES ONLY.
- THIS SKETCH MAY HAVE BEEN REDUCED IN SIZE BY REPRODUCTION. THIS MUST BE CONSIDERED WHEN OBTAINING 5. SCALED DATA.
- ALL RECORDING REFERENCES SHOWN ON THIS SKETCH REFER TO THE PUBLIC RECORDS OF ORANGE COUNTY, FLORIDA, 6. UNLESS OTHERWISE NOTED.
- 7. THIS SKETCH IS NOT A SURVEY.

PAGE	1	OF_	_2

GEODATA CONSULTANTS, INC. SURVEYING & MAPPING **1349 SOUTH INTERNATIONAL PARKWAY** SUITE 2401 LAKE MARY, FLORIDA 32746 VOICE: (407) 732-6965 FAX: (407) 878-0841 Land Surveyor Business Ucense No. 6556

Drawn: PMM Chkd .: HPV

LEGAL DESCRIPTION

KENNEDY BOULEVARD

