

Lake Pickett Cluster Parcel 4 & 5 Preliminary Subdivision Plan (PSP)

Case: CDR-16-05-171

Project Name: Lake Pickett Cluster Parcel 4 & 5 PSP

Applicant: Douglas Hoffman, Pulte Home Corporation

District: 5

Acreage: 145.38 gross acres

Location: East of Chuluota Road / North of Old Lake Pickett Road

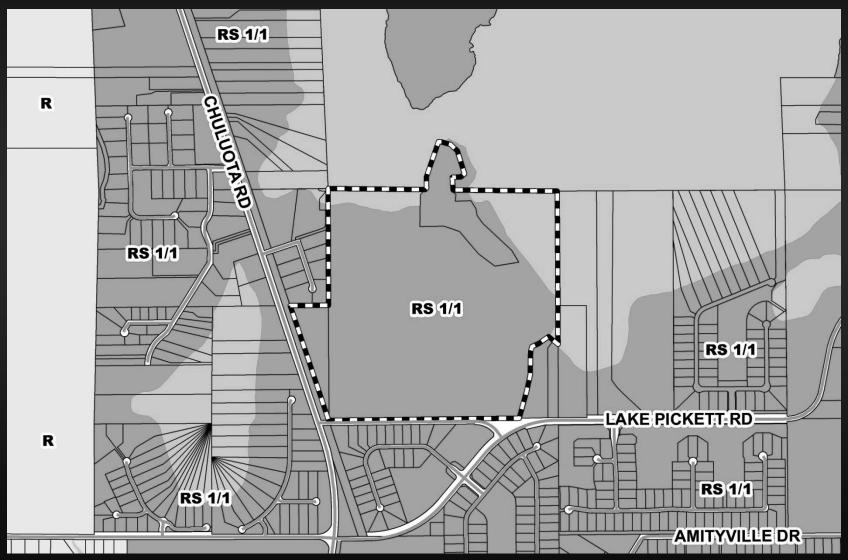
Request: To add a gated entrance and to construct Pond 1 in

Phase 2.



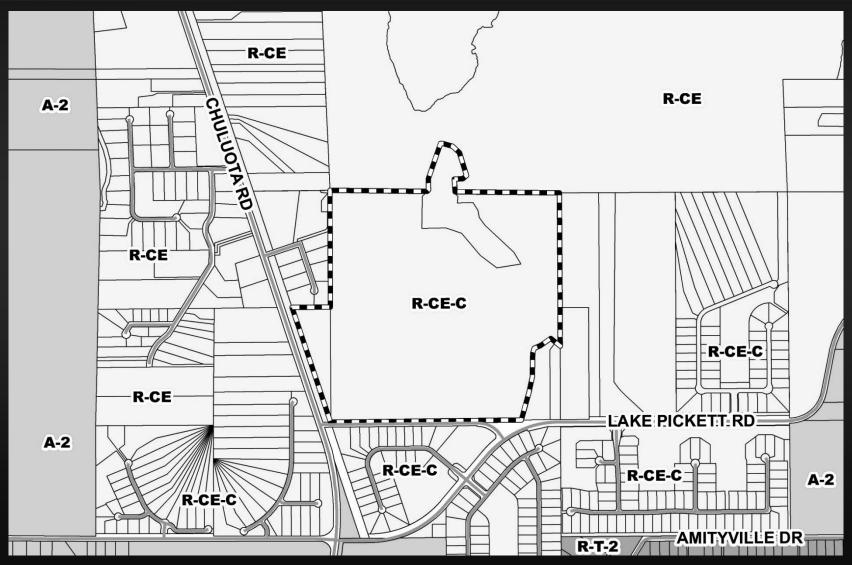
Lake Pickett Cluster Parcel 4 & 5 Preliminary Subdivision Plan (PSP)

Future Land Use Map





Lake Pickett Cluster Parcel 4 & 5 Preliminary Subdivision Plan (PSP) Zoning Map



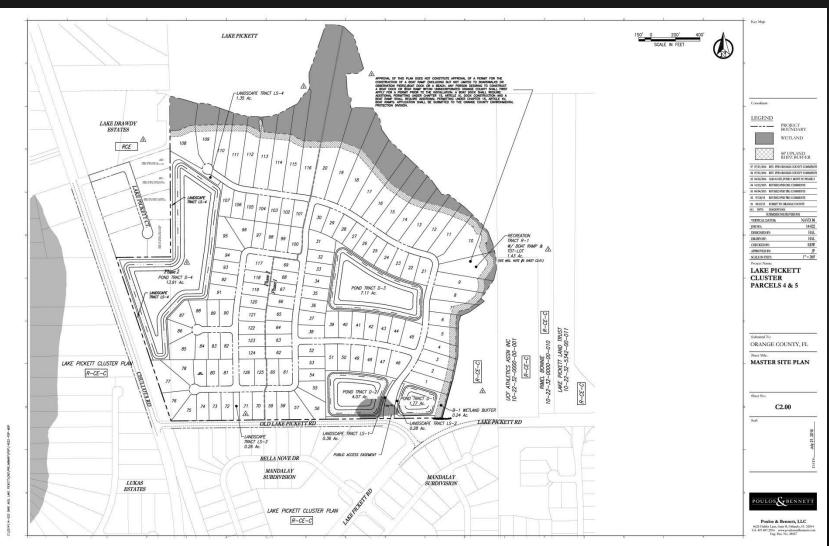


Lake Pickett Cluster Parcel 4 & 5 Preliminary Subdivision Plan (PSP) Aerial Map





Lake Pickett Cluster Parcel 4 & 5 Preliminary Subdivision Plan (PSP)





Action Requested

Make a finding of consistency with the Comprehensive Plan (CP) and approve the Lake Pickett Cluster Parcel 4 & 5 PSP dated "Received July 22, 2016", subject to the conditions listed under the DRC Recommendation in the Staff Report.

District 5