Interoffice Memorandum



TO:

REAL ESTATE MANAGEMENT ITEM 8

| DATE: | April 20, 2018 |
|-------|----------------|
|-------|----------------|

Mayor Teresa Jacobs and the Board of County Commissioners

THROUGH: Paul Sladek, Manager Real Estate Management Division

FROM: Mary Tiffault, Title Examiner Real Estate Management Division

CONTACT PERSON: Paul Sladek, Manager

DIVISION: Real Estate Management Phone: (407) 836-7090

ACTION REQUESTED:

D: APPROVAL OF TEMPORARY DRAINAGE EASEMENT FROM KATHIE E. YATES, TOMMY E. YATES, GARY C. YATES, AND GLEN L. YATES, INDIVIDUALLY AND AS CO-PERSONAL REPRESENTATIVES OF THE ESTATE OF ELOISE YATES, DECEASED TO ORANGE COUNTY AND AUTHORIZATION TO RECORD INSTRUMENT

PROJECT: Estates at Sawgrass Plantation (PR 17-05-020)

District 4

PURPOSE: To provide for access, construction, operation, and maintenance of drainage facilities as a requirement of development.

ITEM:Temporary Drainage Easement
Cost:Donation
Total size:11,760 square feet

APPROVALS: Real Estate Management Division Public Works Department

REMARKS: Grantor to pay all recording fees.

MAY 2 2 2018

THIS IS A DONATION

Project: Estates at Sawgrass Plantation (PR 17-05-020)

TEMPORARY DRAINAGE EASEMENT

THIS INDENTURE, Made this <u>18</u>th day of <u>December</u> A.D., 20<u>17</u>, between Kathie E. Yates, Tommy E. Yates, Gary C. Yates and Glen L. Yates, Individually and as Co-Personal Representatives of the Estate of Eloise Yates, deceased, GRANTORS, whose address is 1671 Blueberry Drive, Sneads, Florida, 32460, and Orange County, a charter county and political subdivision of the state of Florida, whose address is P. O. Box 1393, Orlando, Florida 32802-1393, GRANTEE.

WITNESSETH, That the Grantors, in consideration of the sum of $\frac{10.99}{10.99}$ and other valuable considerations, paid by the Grantee, the receipt whereof is hereby acknowledged, does hereby give and grant to the Grantee and its assigns, an easement for drainage purposes, with full authority to enter upon, construct, and maintain, as the Grantee and its assigns may deem necessary, a drainage ditch, pipe, or facility over, under, and upon the following described lands situate in Orange County aforesaid, towit:

SEE ATTACHED EXHIBIT "A"

Property Appraiser's Parcel Identification Number: a portion of 19-24-30-0000-00-001

TO HAVE AND TO HOLD said easement unto said GRANTEE and its assigns forever; provided, however, the easement hereby granted shall automatically terminate, without the necessity of the GRANTORS undertaking vacation proceedings or obtaining any release from the GRANTEE, at such time as GRANTORS or their successors or assigns shall cause the property over which the easement passes to be included in a subdivision plat recorded among the public records of Orange County, Florida.

THE Grantee herein and its assigns shall have the right to clear and keep clear all trees, undergrowth, and other obstructions that may interfere with normal operation or maintenance of the drainage ditch, pipe, or facility, out of and away from the herein granted easement, and the Grantors, their heirs, successors, and assigns agree not to build, construct, or create, nor permit others to build, construct, or create any buildings or other structures on the herein granted easement that may interfere with the normal operation or maintenance of the drainage ditch, pipe, or facility.

IN WITNESS WHEREOF, the said GRANTOR has hereto set her hand.

Signed, sealed and delivered in the presence of:

Witness

Printed Name

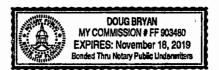
Printed Name

(Signature of TWO witnesses required by Florida law)

STATE OF FLORIDA COUNTY OF JACKSON

THE FOREGOING instrument was acknowledged before me this 18^{+1} of **DECEMBER**, 20<u>17</u> by Kathie E. Yates, Individually and as Co-Personal Representative of the Estate of Eloise Yates, deceased, who [1] is personally known to me or [] has produced ______ as identification.

(Notary Seal)



Kathie E. Yates, Individually and as Co-Personal Representative of the Estate of Eloise Yates, deceased

Notary Signature

SOUG BRYAN

Printed Notary Name

Notary Public in and for the County and State aforesaid

My Commission Expires:

IN WITNESS WHEREOF, the said GRANTOR has hereto set his hand.

Signed, sealed and delivered in the presence of:

Witness

Convie Barnes Printed Name

Witness

Printed Name

(Signature of TWO witnesses required by Florida law)

STATE OF COUNTY OF

THE FOREGOING instrument was acknowledged before me this 22 of 20, 20 by Tommy E. Yates, Individually and as Co-Personal Representative of the Estate of Eloise Yates, deceased, who have been as identified as a sub-



Tommy E. Vates, Individually and as Co-Personal Representative of the Estate of Eloise Yates, deceased

Notary\Signature

Rita Anderson

Printed Notary Name

Notary Public in and for the County and State aforesaid

My Commission Expires:

IN WITNESS WHEREOF, the said GRANTOR has hereto set his hand.

Signed, sealed and delivered in the presence of:

Witness


Printed Name

(Signature of TWO witnesses required by Florida law)

STATE OF **COUNTY OF**

THE FOREGOING instrument was acknowledged before me this $\underline{/8^{11}}$ of $\underline{De Cembel}$, 20 $\underline{/1}$ by Gary C. Yates, Individually and as Co-Personal Representative of the Estate of Eloise Yates, deceased, who [X] is personally known to me or [] has produced ______ as identification.

(Notary Seal)



Gary C. Yates, Individually and as Co-Personal Representative of the Estate of Eloise Yates, deceased

Imen Jones- Dawkins Printed Notary Name

Notary Public in and for the County and State aforesaid

My Commission Expires:

IN WITNESS WHEREOF, the said GRANTOR has hereto set his hand.

Signed, sealed and delivered in the presence of:

Witness

Printed Name


Printed Name

(Signature of TWO witnesses required by Florida law)

STATE OF FLARIDA COUNTY OF JACKSON

THE FOREGOING instrument was acknowledged before me this 18^{42} of **DECEMBER**, 20<u>17</u> by Glen L. Yates, Individually and as Co-Personal Representative of the Estate of Eloise Yates, deceased, who [4] is personally known to me or [] has produced ______ as identification.

(Notary Seal)



Notary Signature

Printed Notary Name

Notary Public in and for the County and State aforesaid

My Commission Expires:

This instrument prepared by: Mary Tiffault, a staff employee in the course of duty with the Real Estate Management Division of Orange County, Florida

S:\Forms & Master Docs\Project Document Files\1_Misc. Documents\E\Estates at Sawgrass Plantation (PR 17-05-020) TDE.doc 10-12-17srb Revised 10-18-17srb

Glen L. Yates, Individually and as Co-Personal Representative of the Estate of Eloise Yates, deceased

EXHIBIT A

Legal Description

A portion of Section 19, Township 24 South, Range 30 East, Orange County, Florida, being more particularly described as follows:

Commence at the northeast corner of SAWGRASS POINTE, PHASE 1, according to the plat thereof, as recorded in Plat Book 84, Pages 103 through 110, Public Records of Orange County, Florida; said point lying on the southerly right-of-way line of Wetherbee Road as described and recorded in Official Records Book 9121, Page 1134, Public Records of Orange County, Florida; thence run N 86'51'25" E, along said southerly right-of-way line, a distance of 391.76 feet; thence, departing said southerly right-of-way line, run S 03'08'35" E, a distance of 604.12 feet; thence run S 45'08'48" E, a distance of 770.00 feet; thence run S 51'34'47" E, a distance of 34.75 feet for the POINT OF BEGINNING; thence continue S 51'34'47" E, a distance of 20.60 feet; thence run S 44'51'12" W, a distance of 126.20 feet; thence run N 45'08'48" W, a distance of 10.00 feet; thence run N 44'51'12" E, a distance of 115.59 feet; thence run N 06'43'31" W, a distance of 13.36 feet to the POINT OF BEGINNING.

Containing 1,306 square feet, more or less.

Not a Boundary Survey.

The legal description was prepared by the Surveyor.

See Sheet 2 of 2 for sketch.

The subdivision shown hereon is proposed.

O.R.B. - Official Records Book

SKETCH OF DESCRIPTION ONLY - NOT A SURVEY

NO CORNERS WERE SET AND GANUNG-BELTON ASSOCIATES, INC. ASSUMES NO RESPONSIBILITY BEYOND ACCEPTED MATHEMATICAL CLOSURES. ALL BEARINGS AND DISTANCES SHOWN HEREON ARE SUBJECT TO FIELD VERIFICATION.

Alaston

Sketch of Description

Temporary Drainage Easement

situated in

Section 19, Township 24 South, Range 30 East Orange County, Florida

| PREPARED FOR: Park Square H | lomes | | SKETCH OF DESCRIPTION NOT VALID WITHOUT, THE ORIGINAL RAISED SEAL, AND SIGNATURE DE A FLORIDA LICENSED SURVEYOR AND MAPPER, ADDITIONS OR DELETIONS TO THIS SKETCH OF |
|---|-------------------|-------------------------|--|
| GANUNG - BELTON A | | sheet 1 of 2 date | DESCRIPTION BY SOMEONE OTHER THAN THE SIGNING PARTY IS PROHIBITED WITHOUT WRITTEN CORSENT OF THE SIGNING PARTY. GOALES NO. 77194 |
| CDDD professional surveyo | ors and mappers | 7/21/17 SCALE | |
| 1275 E. Robinson Street, Orlando, FL 3280 | 01 (407) 894–6656 | As Noted | And PLS VA 1274236 |

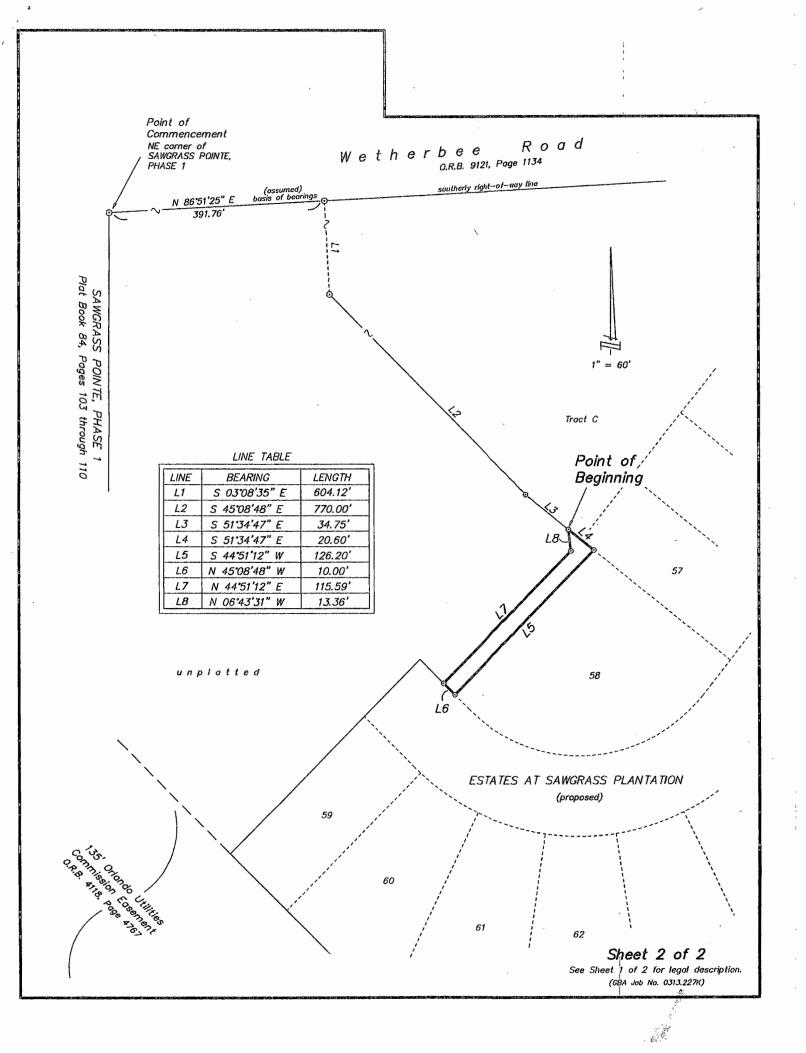


EXHIBIT A

Legal Description

A portion of Section 19, Township 24 South, Range 30 East, Orange County, Florida, being more particularly described as follows:

Commence at the northeast corner of SAWGRASS POINTE, PHASE 1, according to the plat thereof, as recorded in Plat Book 84, Pages 103 through 110, Public Records of Orange County, Florida; said point lying on the southerly right-of-way line of Wetherbee Road as described and recorded in Official Records Book 9121, Page 1134, Public Records of Orange County, Florida; thence run N 86'51'25" E, along said southerly right-of-way line, a distance of 391.76 feet; thence, departing said southerly right-of-way line, run S 03'0'8'35" E, a distance of 604.12 feet; thence run S 45'0'8'48" E, a distance of 100.00 feet for the POINT OF BEGINNING; thence continue S 45'0'8'48" E, a distance of 56.43 feet; thence run S 44'51'12" W, a distance of 120.00 feet to a point on the southwesterly line of an existing 135 foot wide Orlando Utilities Commission Easement, as described and recorded in Official Records Book 4118, Page 4767, Public Records of Orange County, Florida; thence run N 45'0'8'48" W, along said southwesterly line, a distance of 25.00 feet; thence run N 44'51'12" E, a distance of 25.00 feet; thence run N 44'51'12" E, a distance of 120.00 feet to a point on the southwesterly line, an existing 135 foot wide Orlando Utilities Commission Easement, as described and recorded in Official Records Book 4118, Page 4767, Public Records of Orange County, Florida; thence run N 45'0'8'48" W, along said southwesterly line, a distance of 25.00 feet; thence run N 72'28'12" E, a distance of 56.43 feet; thence run N 44'51'12" E, a distance of 120.00 feet to the POINT OF BEGINNING.

Containing 0.24 acres, more or less.

Not a Boundary Survey.

See Sheet 2 of 2 for sketch.

The legal description was prepared by the Surveyor.

The subdivision shown hereon is proposed.

O.R.B. - Official Records Book

SKETCH OF DESCRIPTION ONLY - NOT A SURVEY

NO CORNERS WERE SET AND GANUNG-BELTON ASSOCIATES, INC. ASSUMES NO RESPONSIBILITY BEYOND ACCEPTED MATHEMATICAL CLOSURES. ALL BEARINGS AND DISTANCES SHOWN HEREON ARE SUBJECT TO FIELD VERIFICATION. Sketch of Description

Temporary Drainage Easement

situated in

Section 19, Township 24 South, Range 30 East Orange County, Florida

| PREPARED FOR: | Park Square Homes | JOB NO. 0313.227D2 | SKETCH OF DESCRIPTION NOT VALID WITHOUT THE ORIGINAL RNSED SEAL AND SIGNATURE OF A FLORIDA LICENSED SURVEYOR AND MAPPER ADDITIONS OR DELETIONS TO THIS SKETCH OF |
|------------------|--|-------------------------------|--|
| | GANUNG - BELTON ASSOCIATES, INC. | SHEET 1 of 2 DATE 12/19/16 | OSSERPTION BY SOMEONE OTHER THAN THE SIGNING PARTY IS PROHIBITED WITHOUT WRITTEN CONSENT OF THE SIGNING PARTY. GBA-ED-No. 7199 |
| GDD | professional surveyors and mappers | REV. 7/24/17 scale | |
| 1275 E. Robinson | Street, Orlando, FL 32801 (407) 894-6656 | As Noted | ara pla ka |

