

Interoffice Memorandum

Date: December 6, 2018

12-06-18P04:45

TO:

Katie Smith, Deputy Clerk, Comptroller Clerk's Office

12-06-18P03:51 RCVD

THRU: Cheryl Gillespie, Agenda Development Supervisor

Agenda Development Office, BCC

FROM: Diana M. Almodovar, P.E., County Engineer, Public Works Department

THRU: Julie Alber, Assistant Project Manager

Development Engineering Division, Public Works Department

Telephone:

407-836-7928

E-mail address:

julie.alber@ocfl.net

RE:

Request for Public Hearing PTV-18-03-007 - Matthew and Rebecca

Wallace

Applicant:

Matthew and Rebecca Wallace

4090 Summerwood Ave.

Orlando, FL 32812

Location:

S17/T23/R30 Petition to vacate a portion of a variable width drainage easement, containing approximately 1,275 square feet. Public interest was created by the plat of Lake Conway Woods, as recorded in Plat Book 4, Page 41, of the public records of Orange County, Florida. The parcel ID number is 17-23-30-4391-20-690. The parcel address is 4090 Summerwood Avenue, and the parcel

lies in District 3.

Estimated time required

for public hearing:

Two (2) minutes, not to exceed ten (10) minutes.

Hearing controversial:

No.

Advertising timeframes:

Publish the petition, the Clerk's estimated hearing date, time and place at least 14 days prior to the date set for the public hearing. Publish the notice of adoption within

30 days of the hearing date.

Applicant/Abutters to

Yes - Mailing labels are attached. January 6, 2019

Be notified:

PUBLIC WORKS DEPARTMENT DEVELOPMENT ENGINEERING DIVISION REQUEST FOR COUNTY MAYOR'S APPROVAL December 5, 2018

Request authorization to schedule a Public Hearing for Petition to Vacate 18-03-007. This is a request from Matthew and Rebecca Wallace to vacate a portion of a 20 foot wide drainage easement in District 3. Staff has no objection to this request.

Requested Action
Approved by

Mayor Jerry L. Demings

(Date)

NOTE: FURTHER PROCESSING NECESSARY:

Please return to Julie Alber via interoffice mail.





PTV-18-03-007 Matthew and Rebecca Wallace

Proposed Vacation



Subject Property



Feet 1:360 1 in:30 ft

Control Number 18-03-007
(For use by Orange County only)

PETITION REQUESTING VACATION OF ORANGE COUNTY ROAD, RIGHT OF WAY OR EASEMENT

To: Board of County Commissioners

Orange County, Florida

The undersigned hereby petitions the Board of County Commissioners to vacate an existing right-of-way or easement and to disclaim any right Orange County and the public have in that right-of-way or easement.

The undersigned does hereby certify:

PUBLIC INTEREST IN RIGHT OF WAY OR EASEMENT:

The title or interest of Orange County and the public in the above described right-of-way or easement is acquired and is evidenced in the following manner: (state whether public interest acquired by deed, dedication or prescription).

Public interest was created per Plat Book 4, Page 41 of the Public Records of Orange County, Florida.

<u>ATTACH SKETCH AND DESCRIPTION</u>: Attached as Exhibit "A" is a sketch and legal description prepared by a registered land surveyor accurately showing and describing the above-described right-of-way or easement, and showing its location in relation to the surrounding property.

SEE ATTACHED EXHIBIT 'A'

<u>ABUTTING PROPERTY OWNER:</u> Attached as Exhibit "B" is a list which constitutes a complete and accurate schedule of all abutting property owners (other than the petitioner). This exhibit <u>may</u> also include any letters received from abutting property owners resulting from courtesy letters sent to them.

SEE ATTACHED EXHIBIT 'B'

ACCESS TO OTHER PROPERTY: The undersigned certifies that if this petition is granted and the right-of-way or easement is terminated, no other property owner will be denied access to and from his or her property.

<u>POSTING OF NOTICE</u>: The undersigned agrees to place a notice of petition to vacate on the subject property in a conspicuous and easily visible location no later than ten (10) days prior to the public hearing on the petition. This notice will be available at the Orange County Public Works Division after a Public Hearing has been scheduled.

<u>PUBLIC UTILITIES:</u> Attached as Exhibit "C" are certificates of public utility companies serving the area of the above-described property, and each utility company has certified that the vacating will not interfere with the utility services being provided.

SEE ATTACHED EXHIBIT 'C'

NO FEDERAL OR STATE HIGHWAY AFFECTED: The undersigned certifies that, to the best of his or her knowledge, the above-described right-of-way or easement is not a part of any existing or proposed state or federal highway. It was not acquired or dedicated for state or federal highway purposes, and such right of way or easement is under the control and jurisdiction of the Board of County Commissioners.

<u>GROUNDS FOR GRANTING PETITION:</u> The undersigned submits as grounds and reasons in support of this petition the following: (State in detail why the petition should be granted)

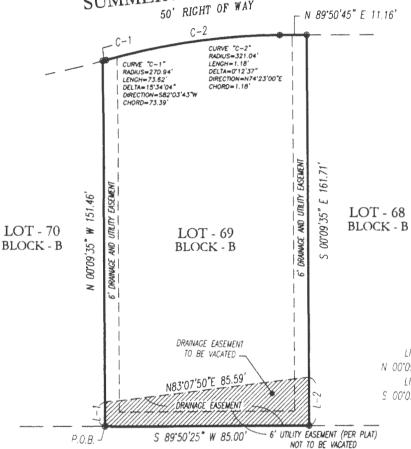
Respectfully submitted by: Petitioner's Signature (Include title if applicable)	Matthew Wallace Print Name
Address: 4090 SUMMERWOOD AVE ORLANDO FL 32812	
Phone Number: (407) 758-5525	
STATE OF FLORIDA	
COUNTY OF ORANGE	
of, on beh by me duly sworn, deposes and says th signed the foregoing petition, that he/she and on behalf of all petitioners; that he/sh statements therein contained are true.	personally appeared Matthew Wallace all of, who first hat he/she is the petitioner named in and who is duly authorized to make this verification for the had read the foregoing petition and that the la/She is personally known to me or produced and did/did not take an oath.
Sworn to and subscribed before me this 2	25 day of JULK 2018
Notary Public State of My commission expires:	MEKENSIE HALE MY COMMISSION # GG 211839 EXPIRES: April 26, 2022

EXHIBIT "A" LEGAL DESCRIPTION AND SKETCH OF DESCRIPTION

SKETCH OF DESCRIPTION

FOR VACATION OF A DRAINAGE EASEMENT 4090 SUMMERWOOD AVENUE, ORLANDO, FLORIDA 32812 "THIS IS NOT A SURVEY"





LAKE CONWAY ESTATES SECTION SIX Plat Book Z, Page 17



SCALE 1": 30'

Legal Description: That portion of Lot 69, Block B, LAKE CONWAY WOODS, according to the plat thereof, as recorded in Plat Book 4, Page 41, of the Public Records of Orange County Florida, more particularly described as follows: Beginning on the Southwest Corner of said Lot 69, Block B, LAKE CONWAY WOODS, Thence North 00'09'35" West along the West line of Lot 69, Block B, a distance of 10.00 Feet; Thence North 83°07'50" East, a distance of 85.59 Feet; Thence South 00°09'35" East along the East line of Lot 69, Black B, a distance of 20.00 Feet; Thence south 89.50'25" West along the South line of Lot 69, Block B, a distance of 85.00 Feet to the Point of Beginning. Containing 1275.00 Square Feet, equivalent to 0.029 Acres, more or less.

LINE "L-1" N 00'09'35" W 10.00' LINE "L-2" S 00'09'35" E 20.00'

Legend: L = LINE P.O.C. = Point of Commencing P.O.B. = Point of Beginning



Surveyor's Notes:

- 1. This is not a Survey
- 2. Bearings shown hereon are based on the SOUTH LINE OF LOT 69, BLOCK B, being S89'50'25"W (PER PLAT).

 3. The 6' Utility Easement is not to be Vacated

Leb/on G/oup

LAND SURVEYING AND MAPPING CORP. LICENSE BUSINESS #7615

*BOUNDARY * TOPOGRAPHY *CONSTRUCTION SUPPORT *HIDROGRAPHY *GPS SERVICES



2236 Winter Woods Blvd Suite 1000 Winter Park, Florida 32792 Phone (407) 781-9329 Fax (407) 517-4393 Website WWW.LEBRONGROUP.COM Email info@lebrongroup.com

Signature and raised seal



Certified by:

Date: November 14, 2018

Hector Lebron Florida Professional Surveyor and Mapper

Jose Raul Negron License Number LS 6634 License Number LS 6850 Florida Professional Surveyor and Mapper

CODE#4090SUMMERWOODAVENUE20170552 "Not valid without the signature and raised Seal of a Florida Registered Professional Surveyor and Mapper "

Job number: 2017-0552 Date: June 8, 2018

REVISION: REVISION: --

Reviewed By. H.L.A. Drawn By: J.R.N.

Sheet no

1 OF

EXHIBIT "B" ABUTTING PROPERTY OWNERS

Donald O Orourke Linda G Orourke 3739 St. Mortiz St. Orlando, Fl 32812

July 23, 2018

Petition to Vacate Easement:

U.S. Postal Service™ TIFIED MAIL® RECEIPT Domestic Mail Only ഗ ORLANDONEFE 77 AUBUS 0 0 Extra Services & Fees (check box, add fee Return Receipt (electronic) Postmark 000 Certified Mail Restricted Deliv \$0.0 Adult Signature Required \$Ŭ.Ü Adult Signature Restricted Deliv 0680 \$0.50 Total Postage and Fees \$3.95 018 Orouske clando

l am in the process of requesting that Orange County vacate t easement, as shown on the enclosed map. The address is 4090 Summerwood Ave. Orlando, FL 32812 and lies within the Conway Woods subdivision found in Plat Book 4, Page 41. Part of the vacation process is to provide letters to property owners which abut the property to notify them of the modification to the easement. The current easement has an abandoned underground drainage pipe which is no longer in service. The current utility easement surrounding the property lines will remain only the drainage easement will be vacated. No action or modification will need to be taken on your part this is simply a notification that I am vacating easement on my property.

If you have any questions, please contact me (Matthew Wallace) at 407-758-5525 or ee.matt@gmail.com.

Invitation Homes 1717 Main St. Suite 2000 Dallas, TX 75201-4657

Re: Property located at 3733 St. Moritz St. Orlando, FL 32812

July 23, 2018

Petition to Vacate Easement:

l am in the process of requesting that Orange County vacate the easement, as shown on the enclosed map. The address is 4090 Summerwood Ave. Orlando, FL 32812 and lies within the Conway Woods subdivision found in Plat Book 4, Page 41. Part of the vacation process is to provide letters to property owners which abut the property to notify them of the modification to the easement. The current easement has an abandoned underground drainage pipe which is no longer in service. The current utility easement surrounding the property lines will remain only the drainage easement will be vacated. No action or modification will need to be taken on your part this is simply a notification that I am vacating easement on my property.

If you have any questions, please contact me (Matthew Wallace) at 407-758-5525 or <u>ee.matt@gmail.com</u>.



Florian Smith June Smith 4096 Summerwood Ave. Orlando, FL 32812

July 23, 2018

Petition to Vacate Easement:

U.S. Postal Service TIFIED MAIL® RECEIPT S 9971 \$3.45 \$Ŭ.ÛÛ Return Receipt (electronic) \$0.00 Certified Mail Restricted D \$0.00 Adult Signature Required \$0.00 Adult Signature Restricted De 80 \$0.50 0 Total Postage and Fees \$3.95 7018 32812

easement, as shown on the enclosed map. The address is 4090 Summerwood Ave. Orlando, FL 32812 and lies within the Conway Woods subdivision found in Plat Book 4, Page 41. Part of the vacation process is to provide letters to property owners which abut the property to notify them of the modification to the easement. The current easement has an abandoned underground drainage pipe which is no longer in service. The current utility easement surrounding the property lines will remain only the drainage easement will be vacated. No action or modification will need to be taken on your part this is simply a notification that I am vacating easement on my property.

If you have any questions, please contact me (Matthew Wallace) at 407-758-5525 or ee.matt@gmail.com.

Harold Lou Charles 4084 Summerwood Ave. Orlando, FL 32812

July 23, 2018

Petition to Vacate Easement:

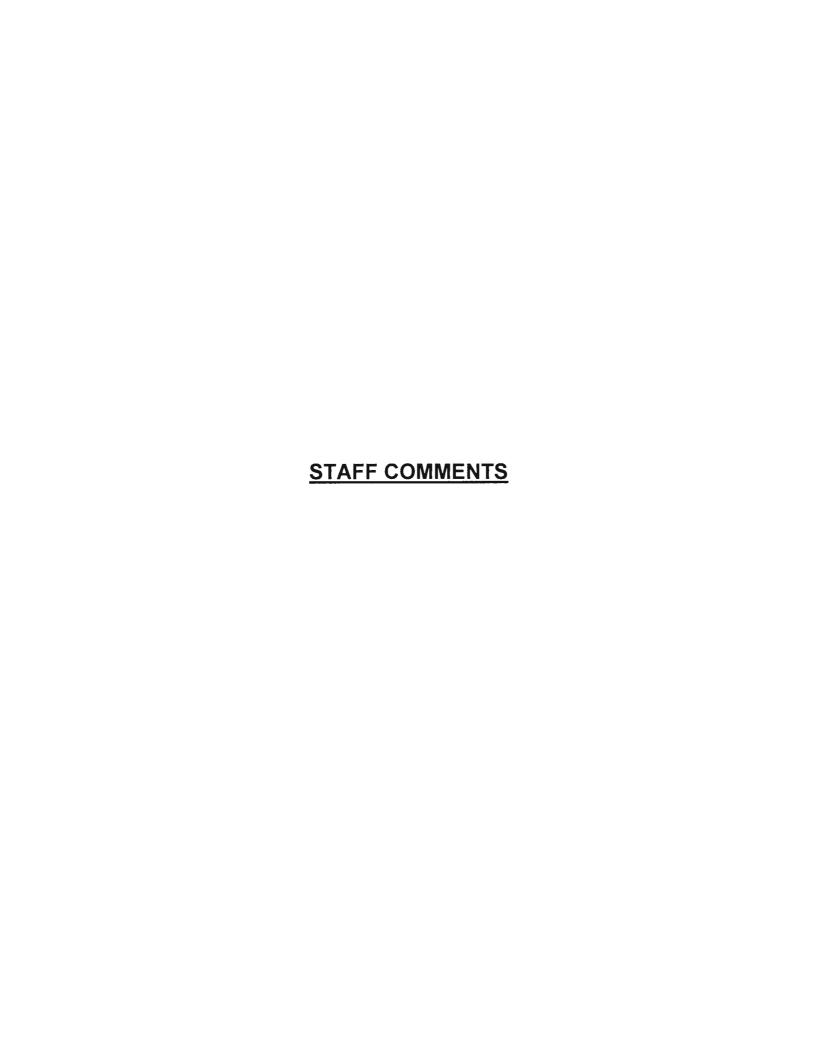
lam in the process of requesting that Orange County vacate easement, as shown on the enclosed map. The address is 4000 Sulfilling 3800, April 2015 PSN 7530-02-000-9047 See R and lies within the Conway Woods subdivision found in Plat Book 4, Page 41. Part of the vacation process is to provide letters to property owners which abut the property to notify them of the modification to the easement. The current easement has an abandoned underground drainage pipe which is no longer in service. The current utility easement surrounding the property lines will remain only the drainage easement will be vacated. No action or modification will need to be taken on your part this is simply a notification that I am vacating easement on my property.

If you have any questions, please contact me (Matthew Wallace) at 407-758-5525 or ee.matt@gmail.com.



EXHIBIT 'C' – NOT APPLICABLE

This request is for the vacation of a Drainage Easement





PUBLIC WORKS DEPARTMENT - DEVELOPMENT ENGINEERING DIVISION DIANA M. ALMODOVAR, P.E., *Manager*

4200 South John Young Parkway - Orlando, Florida 32839-9205 407-836-7974 - Fax 407-836-8003 e-mail: diana.almodovar@ocfl.net

November 9, 2018

Dear Matt Wallace

The following divisions have Approved the Petition to Vacate and have provided the following comments below.

EPD Review

Please contact Sarah Given at (407) 836-1457 with any questions.

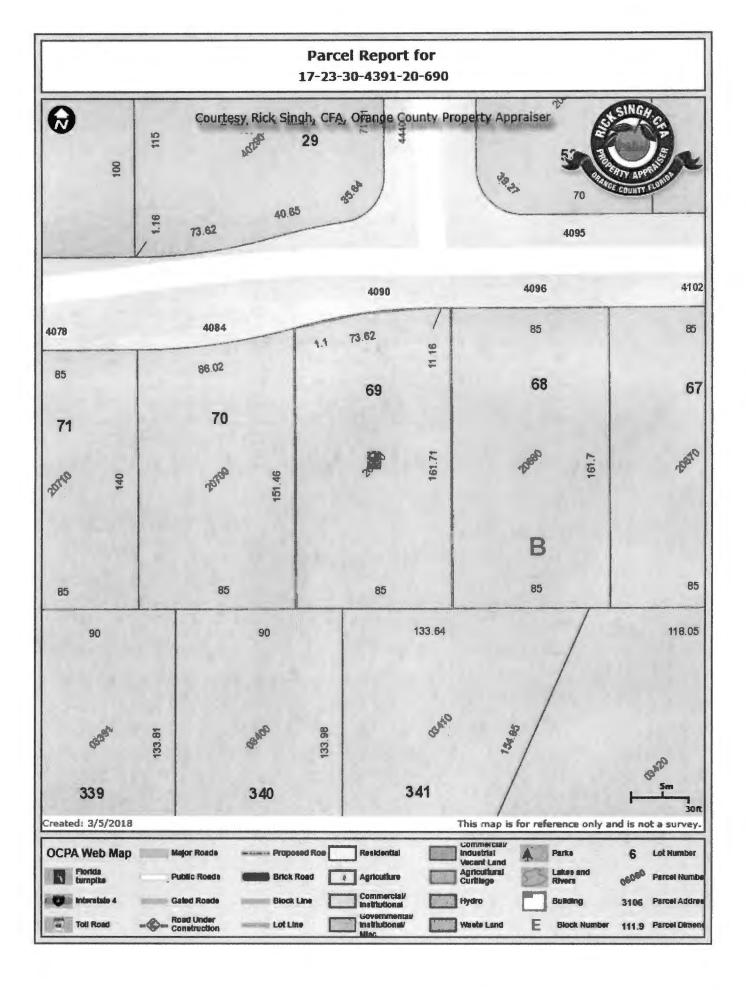
Real Estate Management Review

Please contact Steve Lorman at (407) 836-7065 with any questions.

Roads & Drainage Review

Roads & Drainage has no objection to vacating that portion of the Drainage Easement along the rear of the parcel.

Please contact George Shupp at with any questions.



Property Record - 17-23-30-4391-20-690

Orange County Property Appraiser • http://www.ocpafl.org

Property Summary as of 11/09/2018

Property Name

4090 Summerwood Ave

Names

Wallace Matthew Wallace Rebecca

Municipality

ORG - Un-Incorporated

Property Use

0103 - Single Fam Class III

Mailing Address

4090 Summerwood Ave Orlando, FL 32812-7942

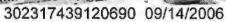
Physical Address

4090 Summerwood Ave Orlando, FL 32812



QR Code For Mobile Phone







Property Features

Property Description

LAKE CONWAY WOODS 4/41 LOT 69 BLK B

Total Land Area

13,493 sqft (+/-)

0.31 acres (+/-)

GIS Calculated

Land

Land Use Code

Zoning Land Units Unit Price Land Value Class Unit Price Class Value

4090 Summerwood Ave Page 2 of 2

0100 - Single Family R-1A 1 LOT(S) \$78,000.00 \$78,000 \$0.00 \$78,000

Buildings

Model Code	01 - Single Fam Residence	Subarea Description	Sqft	Value
Type Code	0103 - Single Fam Class III	BAS - Base Area	270	\$28,839
Building Value	\$283,416	BAS - Base Area	3081	\$329,082
Estimated New Cost	\$391,459	FGR - Fin Garage	576	\$30,761
Actual Year Built	1974	FOP - F/Opn Prch	104	\$2,777

 Beds
 4

 Baths
 3.0

 Floors
 1

Gross Area 4031 sqft
Living Area 3351 sqft
Exterior Wall Cb.Stucco
Interior Wall Drywall

Extra Features

Description	Date Built	Units	Unit Price	XFOB Value
FPL2 - Average Fireplace	01/01/1974	1 Unit(s)	\$2,500.00	\$2,500

Services for Location

Utilities/Services

ElectricDuke EnergyWaterOrange CountyRecycling (Monday)Orange CountyTrash (Monday)Orange CountyYard Waste (Tuesday)Orange County

Elected Officials

State Senate Linda Stewart
School Board Representative Linda Kobert
US Representative Val Demings
State Representative Mike Miller
County Commissioner Pete Clarke
Orange County Property
Appraiser Rick Singh

			For Staff Use Only:
Specific Project Expenditure Report (Revised November 5, 2010)			Initially submitted on
For use	as of March	1, 2011	Updated On
		1	Project Name (as filed) Case or Bid No
		ORANGE COUNTY SPI	ECIFIC PROJECT EXPENDITURE REPORT
This	form sha	Ill remain cumulative and shall be	leted in full and filed with all application submittals. e filed with the department processing your application. t shall include an executed Agent Authorization Form.
			This is a Subsequent Form:
For staff use only	Part I Please	complete all of the following:	
	Name a	nd Address of Principal (legal name	e of entity or owner per Orange County tax rolls):
	Name a	nd Address of Principal's Authorize	ed Agent, if applicable:
			ts, consultants, contractors, subcontractors, individuals or business oproval for this project. (Additional forms may be used as necessary.
	1.	Name and address of individual or	business entity:
		Are they registered Lobbyist? Yes	or NoX
	2	Name and address of individual or	business entity:
	2	Are they registered Lobbyist? Yes	
	3.	Name and address of individual or Are they registered Lobbyist? Yes	business entity:
		Are they registered boodyist: Tes	
	4.		business entity:
		Are they registered Lobbyist? Yes	or No <u>X</u>
	5.	Name and address of individual or	business entity:
		Are they registered Lobbyist? Yes	or No X
	6	Name and address of individual or	huginess entity:
	0.	Are they registered Lobbyist? Yes	
			_
	7.	Name and address of individual or Are they registered Lobbyist? Yes	business entity:
		The file registered Loodyist: 105	_ " " ~ _

8. Name and address of individual or business entity: ____ Are they registered Lobbyist? Yes ____ or No X___

	For Staff Use Only:
Specific Project Expenditure Report (Revised November 5, 2010)	Initially submitted on
For use as of March 1, 2011	Updated On
	Project Name (as filed)
	Case or Bid No.

Part II Expenditures:

For this report, an "expenditure" means money or anything of value given by the principal and/or his/her lobbyist for the purpose of lobbying, as defined in section 2-351, Orange County Code. This may include public relations expenditures including, but not limited to, petitions, fliers, purchase of media time, cost of print and distribution of publications. However, the term "expenditure" does not include:

- Contributions or expenditures reported pursuant to chapter 106, Florida Statutes;
- Federal election law, campaign-related personal services provided without compensation by individuals volunteering their time;
- Any other contribution or expenditure made by or to a political party;
- Any other contribution or expenditure made by an organization that is exempt from taxation under 26 U.S.C. s. 527 or s. 501(c)(4), in accordance with s.112.3215, Florida Statutes; and/or
- Professional fees paid to registered lobbyists associated with the project or item.

The following is a complete list of all lobbying expenditures and activities (including those of lobbyists, contractors, consultants, etc.) incurred by the principal or his/her authorized agent and expended in connection with the above-referenced project or issue. You need not include de minimus costs (under \$50) for producing or reproducing graphics, aerial photographs, photocopies, surveys, studies or other documents related to this project.

Date of Expenditure	Name of Party Incurring Expenditure	Description of Activity	Amount Paid
		TOTAL EXPENDED THIS REPORT	\$ 0

For Staff Use Only: Initially submitted on Specific Project Expenditure Report (Revised November 5, 2010) Updated On _____ For use as of March 1, 2011 Project Name (as filed) Case or Bid No. Part III

ORIGINAL SIGNATURE AND NOTARIZATION REQUIRED

I hereby certify that information provided in this specific project expenditure report is true and correct based on my knowledge and belief. I acknowledge and agree to comply with the requirement of section 2-354, of the Orange County code, to amend this specific project expenditure report for any additional expenditure(s) incurred relating to this project prior to the scheduled Board of County Commissioner meeting. I further acknowledge and agree that failure to comply with these requirements to file the specific expenditure report and all associated amendments may result in the delay of approval by the Board of County Commissioners for my project or item, any associated costs for which I shall be held responsible. In accordance with s. 837.06, Florida Statutes, I understand and acknowledge that whoever knowingly makes a false statement in writing with the intent to mislead a public servant in the performance of his or her official duty shall be guilty of a misdemeanor in the second degree, punishable as provided in s. 775.082 or s. 775.083, Florida Statutes.

Date: 11/7/18	M

Signature of a Principal or a Principal's Authorized Agent

(check appropriate box)

PRINT NAME AND TITLE: Matthew Wallace - DWNER

STATE OF FLORIDA COUNTY OF Orange I certify that the foregoing instrument was acknowledged before me this 25 day of July , 2018 by . He/she is personally known to me or has produced

Witness my hand and official seal in the county and state stated above on the day of

in the year leus Sch

MEKENSIE HALE MY COMMISSION # GG 211839 EXPIRES: April 26, 2022 **Bonded Thru Notary Public Underwriters**

identification and did/did not take an oath.

Signature of Notary Public Notary Public for the State of Florida My Commission Expires:

Staff signature and date of receipt of form Staff reviews as to form and does not attest to the accuracy or veracity of the information providOC CE FORM 2D
FOR DEVELOPMENT-RELATED ITEMS (November 5, 2010)
For use after March 1, 2011

For Staff Use Only:	
Initially submitted on	
Updated on	
Project Name (as filed)	
Case Number	

RELATIONSHIP DISCLOSURE FORM FOR USE WITH DEVELOPMENT RELATED ITEMS, EXCEPT THOSE WHERE THE COUNTY IS THE PRINCIPAL OR PRIMARY APPLICANT

This relationship disclosure form must be submitted to the Orange County department or division processing your application at the time of filing. In the event any information provided on this form should change, the Owner, Contract Purchaser, or Authorized Agent(s) must file an amended form on or before the date the item is considered by the appropriate board or body.

Business Address (Street/P.O. Box, City and Zip Code): 4090 Summerwood	_
ORLANDO FL 32812	
Business Phone (407) 758-5525	
Facsimile ()	
INFORMATION ON CONTRACT PURCHASER, IF APPLICABLE:	
Name:	
Business Address (Street/P.O. Box, City and Zip Code):	_
business Address (Street 1.0. Box, City and Zip Code).	
Business Phone ()	
Facsimile ()	
INFORMATION ON AUTHORIZED AGENT, IF APPLICABLE:	
(Agent Authorization Form also required to be attached)	
Name:	

OC CE FORM 2D FOR For u

For Staff Use Only:	
Initially submitted on	
Updated on	
Project Name (as filed)	
Case Number	

DEVELOPMENT-RELATED ITEMS (November 5, 2010)	Updated on
se after March 1, 2011	Project Name (as filed)Case Number
	Case Number
Part II	
IS THE OWNER, CONTRACT PURCHAS RELATIVE OF THE MAYOR OR ANY M	
YES K NO	
IS THE MAYOR OR ANY MEMBER OF TOWNER, CONTRACT PURCHASER, OR	
YES \nearrow NO	
IS ANY PERSON WITH A DIRECT BENE OF THIS MATTER A BUSINESS ASSOCI MEMBER OF THE BCC? (When respondi consultants, attorneys, contractors/subconto been retained by the Owner, Contract Purc obtaining approval of this item.)	IATE OF THE MAYOR OR ANY ing to this question please consider all ractors and any other persons who may have
YESNO	
If you responded "YES" to any of the above explain the relationship:	ve questions, please state with whom and

(Use additional sheets of paper if necessary)

OC CE FORM 2D
FOR DEVELOPMENT-RELATED ITEMS (November 5, 2010)
For use after March 1, 2011

For Staff Use Only: Initially submitted on	
Updated on	
Project Name (as filed)	
Case Number	

Part III ORIGINAL SIGNATURE AND NOTARIZATION REQUIRED

I hereby certify that information provided in this relationship disclosure form is true and correct based on my knowledge and belief. If any of this information changes, I further acknowledge and agree to amend this relationship disclosure form prior to any meeting at which the above-referenced project is scheduled to be heard. In accordance with s. 837.06, Florida Statutes, I understand and acknowledge that whoever knowingly makes a false statement in writing with the intent to mislead a public servant in the performance of his or her official duty shall be guilty of a misdemeanor in the second degree, punishable as provided in s. 775.082 or s. 775.083, Florida Statutes.

1/1/10	Date: 11/7/18
Signature of Owner, OContract Purchaser	•
or △Authorized Agent	

Print Name and Title of Person completing this form: MATTITEW WALLACE

I certify that the foregoing instrument was acknowledged before me this 25 day of has produced FLOR as identification and did/did not take an oath.

Witness my hand and official seal in the county and state stated above on the 25

MEKENSIE HALE
MY COMMISSION # GG 211839
EXPIRES: April 26, 2022
Bonded Thru Notary Public Underwriters

, in the year 2018.

Signature of Notary Public Notary Public for the State of Florida My Commission Expires:

Staff signature and date of receipt of form

STATE OF FLORIDA

staff reviews as to form and does not attest to the accuracy or veracity of the information provided herein

form oc ce 2d (relationship disclosure form - development) 3-1-11

ORANGE COUNTY RECEIPT

PUBLIC WORKS DEPARTMENT 4200 S. JOHN YOUNG PARKWAY ORLANDO, FL 32839-9206	DATE: 11/08/18
TELEPHONE: (407)836-7900	ę
ADDDECC	e DHMERWOOD AVE -03-007
AMOUNT	DESCRIPTION (PERMIT #, NAME)
DRC APPEAL E-PROJECT FIN. SUB. DIV. EXC & FILL INSPECTION PERMIT TRNSFR RFND \$ PETITION TO VACATE \$ RECORDING ROW SEPTIC TANK UU 100-YR FLOOD STUDY \$ FLOOD PLAIN PERMIT \$ COPIES - STRMWTR BLDG MOVE ESCORT INSTALL SIGNS TRAFFIC SIGNAL SVC SPECIAL EVENT REV MOT COPIES MISC AMOUNT S	
\$ 3100-4110	DP Fire Rescue _ 2700-4030 # 0600-2210 _ 3100-4030 _ 3200-4030 _ 1300-4030 _ 3200-4030 (ARBOR)
PSP CHG DET	2700-4030 \$2700-2965 0 \$3100-4030 \$3100-2965
ESCROW DEPOSIT \$SIDEWALK CONTR \$	i1/7/18
TOTAL RECEIVED \$ 1,003,00 CHE	CK# 1286 CASH\$
RECEIVED BY Concercion It	RECEIPT #
62-3 (10/08)	