

Interoffice Memorandum

REAL ESTATE MANAGEMENT ITEM 1

DATE:

January 24, 2019

TO:

Mayor Jerry L. Demings

and the

Board of County Commissioners

THROUGH:

Paul Sladek, Manager PB

Real Estate Management Division

FROM:

Mary Tiffault, Senior Title Examiner

Real Estate Management Division

CONTACT

PERSON:

Paul Sladek, Manager

DIVISION:

Real Estate Management

Phone: (407) 836-7090

ACTION

REQUESTED:

Approval and execution of Modification of Pipeline Easement by and

between D.R. Horton, Inc. and Orange County and authorization to record

instrument

PROJECT:

Southwest Water Conservation Program Distribution System

District 1

PURPOSE:

To reconfigure, modify, and replace the easement area of an existing

utility easement as a requirement of development.

ITEM:

Modification of Pipeline Easement

Revenue:

None

Amended size: 44 square feet increase

APPROVALS:

Real Estate Management Division

County Attorney's Office Utilities Department

Real Estate Management Division Agenda Item 1 January 24, 2019 Page 2

REMARKS:

On July 24, 1984, the Board approved that certain Pipeline Easement (Easement) from Austin Groves, Inc. (Austin) to the County. D.R. Horton, Inc. (D.R. Horton) is Austin's successor in title to the lands encumbered by the Easement.

D.R. Horton has requested to modify the easement area of the Easement. Utilities Department has agreed to the modification.

The County is executing the Modification of Pipeline Easement to accept the redefined easement area.

D.R. Horton to pay all recording fees.

Project: Southwest Water Conservation Program Distribution

System Parcel: 3201

MODIFICATION OF PIPELINE EASEMENT

THIS MODIFICATION OF PIPELINE EASEMENT is made and entered into as of the last date signed below by and between D.R. HORTON, INC., a Delaware corporation ("DRH") and ORANGE COUNTY, a charter county and political subdivision of the State of Florida ("County").

WITNESSETH:

WHEREAS, the County obtained certain easement interests from Austin Groves, Inc., by virtue of that certain Pipeline Easement dated as of July 24, 1984 and recorded August 29, 1984 in Official Records Book 3548, Page 511 of the Public Records of Orange County, Florida (the "Easement"); and

WHEREAS, DRH is the fee simple owner and successor in interest of the area encumbered by the easement interests referenced above; and

WHEREAS, DRH has requested and COUNTY has agreed to relocate a portion of easement area legally described under Parcel 3201 in the Easement ("Easement Area") in connection with DRH's development of the lands encumbered by the easement interests; and

WHEREAS, DRH and COUNTY wish to modify a portion of Easement for the purposes of relocating the Easement Area as set forth herein;

NOW, THEREFORE, in consideration of the mutual covenants and conditions herein contained, and other good and valuable consideration, the receipt and sufficiency of which is hereby acknowledged, the parties hereto covenant and agree as follows:

- 1. <u>Recitals</u>. The foregoing recitals are true and correct and are incorporated herein by reference.
- 2. Reconfiguration of a portion of the Easement Area. The legal description of the portion of the Easement Area to be reconfigured as described under Parcel 3201 as set forth in the Schedule "B" to the Modification of Pipeline Easement is hereby replaced with Schedule "A" to this Modification of Pipeline Easement.

	ies have caused this Modification of Pipeline sufficient to be bound as of the date set forth
Signed, sealed and delivered in the presence of:	"DRH"
Luise Diran	D.R. HORTON, INC., a Delaware corporation
Name: Nicote Diverzo	
ILP (D)	By:
Name: Rachael Brashen	Name: CARISTOPHER WKENN
	Title: BSISTANT GELRETAKY
STATE OF FLORIDA COUNTY OF <u>DIANAE</u>	
2019, by Christopher Dyerry	edged before me this J day of XMUAY,, as Signal Sure D.R. Horton, Inc., a
Delaware corporation, on behalf of the corpora has produced	ntion. He (She) Wis personally known to me or as identification.
(NOTARY SEAL)	
	Notary Public Signature
	Kayla K. Cuevas
KARLA R. CUEVAS NOTARY PUBLIC ESTATE OF FLORIDA	(Name typed, printed or stamped)
Comm# GG198967 Expires 4/24/2022	

3. <u>Ratification</u>. Except as otherwise explicitly set forth herein, all other terms and conditions of the Easement shall remain in full force and effect.

IN WITNESS WHEREOF, the said COUNTY has caused these presents to be executed in its name by its Board, acting by the County Mayor, the day and year as written below.



"COUNTY".

ORANGE COUNTY, FLORIDA By: Board of County Commissioners

Orange County Mayor

ATTEST: Phil Diamond, CPA, County Comptroller, as Clerk of the Board of County Commissioners

Schedule "A"

LEGAL DESCRIPTION THIS IS NOT A SURVEY

PROJECT NAME: WATERLEIGH PD PHASE 3A ORANGE COUNTY PROJECT NUMBER: 17-5-077

LEGAL DESCRIPTION

A PARCEL OF LAND COMPRISING A PORTION OF SECTION 7, TOWNSHIP 24 SOUTH, RANGE 27 EAST, ORANGE COUNTY, FLORIDA, DESCRIBED AS FOLLOWS:

COMMENCING AT THE WEST QUARTER CORNER OF SECTION 7, TOWNSHIP 24 SOUTH, RANGE 27 EAST; THENCE RUN NORTH 89°21'27" EAST ALONG THE NORTH LINE OF THE SOUTHWEST 1/4 OF SAID SECTION 7 FOR A DISTANCE OF 1544.11 FEET TO THE POINT OF BEGINNING; THENCE RUN NORTH 89°21'27" EAST CONTINUING ALONG SAID NORTH LINE FOR A DISTANCE OF 0.91 FEET TO A POINT ON THE EAST LINE OF A PIPELINE EASEMENT DESCRIBED IN OFFICIAL RECORDS BOOK 3548 PAGE 511 OF SAID PUBLIC RECORDS; THENCE RUN NORTH 24"24'14" WEST ALONG SAID EAST LINE FOR A DISTANCE OF 43.14 FEET TO A POINT ON A NON TANGENT CURVE CONCAVE SOUTHWESTERLY, HAVING A RADIUS OF 163.50 FEET, AND A CENTRAL ANGLE OF 35'07'39" WITH A CHORD BEARING OF SOUTH 55'52'54" EAST AND A CHORD LENGTH OF 98.68 FEET; THENCE RUN SOUTHEASTERLY ALONG THE ARC OF SAID CURVE FOR A DISTANCE OF 100.24 FEET TO A POINT OF COMPOUND CURVATURE OF A CURVE CONCAVE SOUTHWESTERLY, HAVING A RADIUS OF 553.38 FEET, AND A CENTRAL ANGLE OF 10"28'48" WITH A CHORD BEARING OF SOUTH 33"04'41" EAST AND A CHORD LENGTH OF 101.08 FEET; THENCE RUN SOUTHEASTERLY ALONG THE ARC OF SAID CURVE FOR A DISTANCE OF 101.22 FEET TO A NON TANGENT POINT; THENCE RUN NORTH 64'41'44" EAST FOR A DISTANCE OF 97.52 FEET, THENCE RUN NORTH 58'51'23" EAST FOR A DISTANCE OF 53.71 FEET TO THE POINT OF CURVATURE OF A CURVE CONCAVE SOUTHEASTERLY, HAVING A RADIUS OF 463.50 FEET, AND A CENTRAL ANGLE OF 30'30'04" WITH A CHORD BEARING OF NORTH 74'06'25" EAST AND A CHORD LENGTH OF 243.84 FEET; THENCE RUN NORTHEASTERLY ALONG THE ARC OF SAID CURVE FOR A DISTANCE OF 246.74 FEET TO A NON-TANGENT POINT; THENCE RUN SOUTH 00'38'33" EAST, RADIAL WITH SAID CURVE, FOR A DISTANCE OF 30.00 FEET TO A POINT ON A NON TANGENT CURVE CONCAVE SOUTHEASTERLY, HAVING A RADIUS OF 433.50 FEET, AND A CENTRAL ANGLE OF 30°30'04" WITH A CHORD BEARING OF SOUTH 74"06'25" WEST AND A CHORD LENGTH OF 228.06 FEET; THENCE RUN SOUTHWESTERLY ALONG THE ARC OF SAID CURVE FOR A DISTANCE OF 230.77 FEET TO A POINT OF TANGENCY; THENCE RUN SOUTH 58'51'23" WEST FOR A DISTANCE OF 55.24 FEET; THENCE RUN SOUTH 64'41'44" WEST FOR A DISTANCE OF 128.51 FEET; THENCE RUN NORTH 25"18"16" WEST FOR A DISTANCE OF 5.54 FEET TO A POINT OF CURVATURE OF A CURVE CONCAVE SOUTHWESTERLY, HAVING A RADIUS OF 523.38 FEET, AND A CENTRAL ANGLE OF 13'00'49" WITH A CHORD BEARING OF NORTH 31'48'41" WEST AND A CHORD LENGTH OF 118.62
FEET; THENCE RUN NORTHWESTERLY ALONG THE ARC OF SAID CURVE FOR A DISTANCE OF 118.88 FEET TO
A POINT OF COMPOUND CURVATURE OF A CURVE CONCAVE SOUTHWESTERLY, HAVING A RADIUS OF 133.50 FEET, AND A CENTRAL ANGLE OF 23"16'42" WITH A CHORD BEARING OF NORTH 49"57'26" WEST AND A CHORD LENGTH OF 53.87 FEET; THENCE RUN NORTHWESTERLY ALONG THE ARC OF SAID CURVE FOR A DISTANCE OF 54.24 FEET TO THE POINT OF BEGINNING.

CONTAINING 17,884 SQUARE FEET, MORE OR LESS.

SHEET 1 OF 2 SEE SHEET 2 OF 2 FOR SKETCH OF DESCRIPTION



SURVEYOR'S NOTES:

- THIS SKETCH IS NOT VALID UNLESS SIGNED AND SEALED WITH AN EMBOSSED SURVEYOR'S SEALED BEARINGS SHOWN HEREON ARE ASSUMED AND BASED ON NORTH LINE OF THE SOUTHWEST COARTER OF SECTION 7, TOWNSHIP 24 SOUTH, RANGE 27 EAST, BEING NORTH 89"21"27" EAST.

 THE LEGAL DESCRIPTION WAS PREPARED WITHOUT BENEFIT OF TITLE.

 THE RECORDING INFORMATION SHOWN LEGECH WAS

- THE RECORDING INFORMATION SHOWN HEREON WAS OBTAINED FROM THE ORANGES COUNTY PUBLIC ACCESS SYSTEM.
- 4. THE RECORDING INFORMATION SHOWN HEREUN WAS UBLAINED FROM THE CLIENT'S INSTRUCTIONS 5. DELINEATION OF THE LANDS SHOWN HEREON ARE AS PER THE CLIENT'S INSTRUCTIONS


JOB NO	20140340	CALCULATED BY:	_MR	****	
DATE:	10/4/2018	DRAWN BY:	DR		
SCALE:	1"=100'	CHECKED BY:	MR	46.9	
FIELD BY:	NA				JAMES L.

FOR THE LICENSED N P.S.M. # 5633

SKETCH OF DESCRIPTION THIS IS NOT A SURVEY

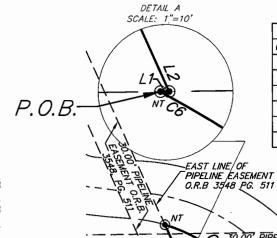
PROJECT NAME: WATERLEIGH PD PHASE 3A ORANGE COUNTY PROJECT NUMBER: 17-S-077

LINE TABLE				
LINE	BEARING	LENGTH		
L1	N89°21'27"E	0.91'		
L2	N24°24'14"W	43.14'		
L3	N64"41'44"E	97.52'		
L4	N58°51'23"E	<i>53.71</i> ′		
L5	S00'38'33"E	30.00'		
L6	S58*51*23"W	55.24'		
L7	S64*41'44"W	128.51'		
L8	N251816"W	5.54'		



30.00

FOR LEGAL DESCRIPTION



LEGEND:

CURVE TABLE						
CURVE	RADIUS	DELTA	LENGTH	CHORD	CHORD BEARING	
C1	163.50'	<i>35°07'39"</i>	100.24	98.68'	S55*52*54"E	
C2	553.38°	10°28'48"	101.22	101.08	S33°04'41"E	
C3	463.50	30'30'04"	246.74	243.84	N74°06'25"E	
C4	433.50'	30'30'04"	230.77	228.06	S74°06'25"W	
C5	523.38	13'00'49"	118.88	118.62	N31°48'41"W	
C6	133.50	2316'42"	54.24'	53.87	N49°57′26″W	

NOT PLATTED NOT PLATTED PROPOSED 30.00' PIPELINE . EASEMENT O.R.B. 3548, PG. 511 N89°21'27"E 1544.11 P.O.B. NOT PLATTED DETAIL B 30.00' SCALE: 1"=10" PROPOSED **WATERLEIGH** PHASE 3A SHEET 2 OF 2 SEE SHEET 1 OF 2



Drawing name: C:\Users\Daniel\AppData\Local\

NORTH LINE OF THE SOUTHWEST 1/4 OF 7-24-27

> POINT OF BEGINNING POINT OF COMMENCEMENT POINT OF CURVEATURE
> POINT OF COMPOUND CURVATURE P.O.B. PC PCC P.O.C. c CURVE ◉ CHANGE IN DIRECTION LINE PGS. NT PAGES NON TANGENT PLAT BOOK POINT OF TANGENT OFFICIAL RECORDS BOOK P.B. CENTERLINE ORB JOB NO. 20140340 CALCULATED BY:_ MR 10/4/2018 DR DRAWN BY:.. 1"=100' MR CHECKED BY:_ SCALE: NA FIELD BY:.

Schedule "B"

This instrument prepared by: Mary Tiffault, a staff employee in the course of duty with the Real Estate Management Division of Orange County, Florida

LEGAL DESCRIPTION THIS IS NOT A SURVEY

PROJECT NAME: OC PROJECT NUMBER:

WATERLEIGH PHASE 3A 17-S-077

LEGAL DESCRIPTION:

A PARCEL OF LAND BEING A PORTION OF THAT CERTAIN PIPELINE EASEMENT DESCRIBED IN OFFICIAL RECORDS BOOK 3548, PAGE 511 OF THE PUBLIC RECORDS OF ORANGE COUNTY, FLORIDA, LYING IN SECTION 7, TOWNSHIP 24 SOUTH, RANGE 27 EAST OF ORANGE COUNTY FLORIDA BEING MORE PARTICULARLY DESCRIBED AS FOLLOWS:

COMMENCE AT THE WEST QUARTER CORNER OF SAID SECTION 7; THENCE RUN ALONG THE NORTH LINE OF THE SOUTHWEST QUARTER OF SAID SECTION 7 NORTH 89°21'27" EAST FOR A DISTANCE OF 1545.02 FEET TO THE POINT OF BEGINNING; THENCE DEPARTING SAID NORTH LINE RUN NORTH 24°24'14" WEST FOR A DISTANCE OF 32.78 FEET TO A POINT ON THE NORTHERLY LINE OF SAID PIPELINE EASEMENT; THENCE RUN ALONG SAID NORTHERLY LINE NORTH 89°21'27" EAST FOR A DISTANCE OF 501.26 FEET; THENCE DEPARTING SAID NORTHERLY LINE RUN SOUTH 00°38'33" EAST FOR A DISTANCE OF 30.00 FEET TO A POINT ON THE AFORESAID NORTH LINE OF THE SOUTHWEST QUARTER OF SECTION 7, ALSO BEING THE SOUTHERLY LINE OF SAID PIPELINE EASEMENT; THENCE RUN ALONG SAID NORTH LINE AND SAID SOUTHERLY LINE SOUTH 89°21'27" WEST FOR A DISTANCE OF 424.55 FEET; THENCE DEPARTING SAID NORTH LINE AND SAID SOUTHERLY LINE RUN SOUTH 00'38'33" WEST FOR A DISTANCE OF 60.00 FEET; THENCE RUN SOUTH 89°21'27" WEST FOR A DISTANCE OF 50.00 FEET; THENCE RUN NORTH 00°38'33" EAST FOR A DISTANCE OF 60.00 FEET TO A POINT ON SAID NORTH LINE AND SAID SOUTHERLY LINE; THENCE RUN ALONG SAID NORTH LINE AND SAID SOUTHERLY LINE SOUTH 89°21'27" WEST FOR A DISTANCE OF 13.50 FEET TO THE POINT OF BEGINNING.

THE ABOVE DESCRIBED PARCEL OF LAND ALL LYING IN ORANGE COUNTY CONTAINS 17,840 SQUARE FEET, OR 0.41 ACRES MORE OR LESS.

> SHEET 1 OF 2 SEE SHEET 2 OF 2 FOR SKETCH OF DESCRIPTION



SU	R۷	ΈY	OR'	SN	TOI	ES:
----	----	----	-----	----	-----	-----

THIS SKETCH IS NOT VALID UNLESS SIGNED AND SEALED WITH AN EMBOSSED SURVEYOR

BEARINGS SHOWN HEREON ARE ASSUMED AND BASED ON NORTH LINE OF THE SOUTHWEST SECTION 7, TOWNSHIP 24 SOUTH, RANGE 27 EAST, BEING NORTH 89 21 27 EAST THE LEGAL DESCRIPTION WAS PREPARED WITHOUT BENEFIT OF TITLE.

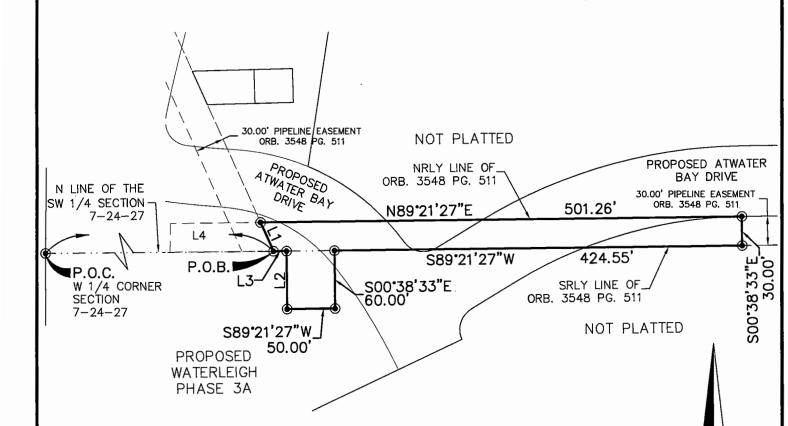
THE RECORDING INFORMATION SHOWN HEREON WAS OBTAINED FROM THE ORANGE COUNTY PUBLIC ACCESS, STETEM. DELINEATION OF THE LANDS SHOWN HEREON ARE AS PER THE CLIENT'S INSTRUCTIONS.

				J.
OB NO	20140340	CALCULATED BY:	MWH	
ATE:		DRAWN BY:	MWH	
/A 15.:	01/17/2010	DRAWN BI:		
CALE:	1" = 100'	CHECKED BY:	MR	٠,١
TELD BY:	_N/A	REV:	01/17/19	

86832 THE LICENSED BUSINESS # 6723 BY:

RICKMAN P.S.M. # 5633

SKETCH OF DESCRIPTION THIS IS NOT A SURVEY



LEGEND:

P.O.B. P.O.C. ORB.

SHEET

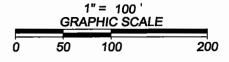
CONSERV II VACATED.dwg

Drawing name: L:\Data\20140340\Sketches\SK58

POINT OF BEGINNING POINT OF COMMENCEMENT OFFICIAL RECORDS BOOK

PG. PAGE

1		LINE TABLE	
	LINE	LENGTH	
	L1	N24*24'14"W	32.78'
ı	L2	L2 N00*38'33"E	
I	L3	S89'21'27"W	13.50'
	L4	N89°21'27"E	1545.02
•			



SHEET 2 OF 2 SEE SHEET 1 OF 2 FOR LEGAL DESCRIPTION



16 East Plant Street Winter Garden, Florida 34787 * (407) 654-5355

SURVEYOR'S NOTES:

- THIS SKETCH IS NOT VALID UNLESS SIGNED AND SEALED WITH AN EMBOSSED SURVEYOR'S SEAL.
 BEARINGS SHOWN HEREON ARE ASSUMED AND BASED ON NORTH LINE OF THE SOUTHWEST QUARTER OF
 SECTION 7, TOWNSHIP 24 SOUTH, RANGE 27 EAST, BEING NORTH 89"21"27" EAST.
 THE LEGAL DESCRIPTION WAS PREPARED WITHOUT BENEFIT OF TITLE.
 THE RECORDING INFORMATION SHOWN HEREON WAS OBTAINED FROM THE ORANGE COUNTY PUBLIC ACCESS SYSTEM.
- DELINEATION OF THE LANDS SHOWN HEREON ARE AS PER THE CLIENT'S INSTRUCTIONS.

20140340 CALCULATED BY:_ MWH JOB NO. 01/17/2019 MWH DRAWN BY:_ 1" = 100' MR CHECKED BY:__ SCALE: FIELD BY:.. <u>N/A</u>