

REAL ESTATE MANAGEMENT ITEM 5

DATE:

May 14, 2019

TO:

Mayor Jerry L. Demings

and the

Board of County Commissioners

THROUGH:

Paul Sladek, Manager

RCC for PBS

Real Estate Management Division

FROM:

Kim Heim, Senior Title Examiner

Real Estate Management Division

CONTACT

PERSON:

Paul Sladek, Manager

DIVISION:

Real Estate Management

Phone: (407) 836-7090

ACTION

REQUESTED:

Approval of Drainage Easement from Waterleigh Master Community Association, Inc. to Orange County and Temporary Drainage Easement

from D.R. Horton, Inc. to Orange County and Subordination of

Encumbrance to Property Rights to Orange County from D.R. Horton, Inc., Waterleigh Master Community Association, Inc., and Waterleigh Phase 2, SFR Community Association, Inc., and Subordination of

Encumbrance to Property Rights to Orange County from D.R. Horton, Inc. and Waterleigh Master Community Association, Inc. and authorization to

record instruments

PROJECT:

Waterleigh Phase 2D

District 1

PURPOSE:

To provide for access, construction, operation, and maintenance of

drainage facilities as a requirement of development.

Real Estate Management Division Agenda Item 5 May 14, 2019 Page 2

ITEMS: Drainage Easement

Cost: Donation

Size: 7,672 square feet

Temporary Drainage Easement

Cost: Donation

Total size: 4,510 square feet

Term: Until the underlying lands are platted

Subordinations of Encumbrance to Property Rights to Orange County (2)

APPROVALS: Real Estate Management Division

Development Engineering Division

REMARKS: Grantor to pay all recording fees.

THIS IS A DONATION

Project: Waterleigh Phase 2D

DRAINAGE EASEMENT

THIS INDENTURE, Made this 13 day of 10 Cembol, A.D. 2018, between Waterleigh Master Community Association, Inc., a Florida not for profit corporation, a corporation organized and existing under the laws of the state of Florida, whose address is 215 Celebration Place, Suite 115, Celebration, Florida, 34747, GRANTOR, and ORANGE COUNTY, a charter county and political subdivision of the state of Florida, whose address is P.O. Box 1393, Orlando, Florida 32802-1393, GRANTEE.

WITNESSETH, That the GRANTOR, in consideration of the sum of \$10.00 and other valuable considerations, paid by the GRANTEE, the receipt whereof is hereby acknowledged, does hereby give and grant to the GRANTEE and its assigns, an easement for drainage purposes, with full authority to enter upon, construct, and maintain, as the GRANTEE and its assigns may deem necessary, a drainage ditch, pipe, or facility over, under, and upon the following described lands situate in Orange County aforesaid towit:

SEE ATTACHED EXHIBIT "A"

Property Appraiser's Parcel Identification Numbers:

a portion of

07-24-27-7501-16-004

TO HAVE AND TO HOLD said easement unto said GRANTEE and its assigns forever.

THE GRANTEE herein and its assigns shall have the right to clear and keep clear all trees, undergrowth, and other obstructions that may interfere with normal operation or maintenance of the drainage ditch, pipe, or facility, out of and away from the herein granted easement, and the GRANTOR, its heirs, successors, and assigns agree not to build, construct, or create, nor permit others to build, construct, or create any buildings or other structures on the herein granted easement that may interfere with the normal operation or maintenance of the drainage ditch, pipe, or facility.

Project: Waterleigh Phase 2D

Kimberly Heim, a staff employee

Real Estate Management Division

in the course of duty with the

of Orange County, Florida

name. Signed, sealed, and delivered Waterleigh Master Community Association, Inc., a Florida not for profit corporation in the presence of Witness resident (Signature of **TWO** Witnesses required by Florida Law) STATE OF FLORIDA COUNTY OF ORANGE of Waterleigh Master Community Association, a Florida not for profit corporation, on behalf of the corporation. He She ∠ is personally known to me or □ has produced as identification. MY COMMISSION # GG 165906 EXPIRES: January 4, 2022 Bonded Thru Notary Public Underwriters Printed Notary Name This instrument prepared by:

IN WITNESS WHEREOF, the said GRANTOR has caused these presents to be executed in its

Notary Public in and for

the county and state aforesaid

My commission expires: 1/4/22

LEGAL DESCRIPTION

A STRIP OF LAND LYING IN TRACT P-4, WATERLEIGH PHASE 2A, ACCORDING TO THE PLAT THEREOF AS RECORDED IN PLAT BOOK 92, PAGES 6 THROUGH 16 OF THE PUBLIC RECORDS OF ORANGE COUNTY, FLORIDA DESCRIBED AS FOLLOWS:

COMMENCE AT THE SOUTHWEST CORNER OF SAID TRACT P-4; THENCE RUN NORTH 89"21"27" EAST, ALONG THE SOUTHERLY LINE OF SAID TRACT P-4, FOR A DISTANCE OF 12.61 FEET THE POINT OF BEGINNING; THENCE RUN NORTH 03'49'20" EAST DEPARTING SAID SOUTHERLY LINE, FOR A DISTANCE OF 56.58 FEET; THENCE RUN NORTH 01'53'43" WEST, FOR A DISTANCE OF 215.67 FEET; THENCE RUN SOUTH 89'09'57" WEST, FOR A DISTANCE OF 11.42 FEET TO A POINT LYING ON THE WESTERLY LINE OF SAID TRACT P-4; THENCE RUN NORTH 00°27'30" WEST ALONG SAID WESTERLY LINE, FOR A DISTANCE OF 23.97 FEET TO THE NORTHWEST CORNER OF SAID TRACT P-4; THENCE RUN NORTH 89"5"58" EAST ALONG THE NORTHERLY LINE OF SAID TRACT P-4, FOR A DISTANCE OF 35.83 FEET: THENCE RUN SOUTH 01"53"43" EAST DEPARTING SAID NORTHERLY LINE, FOR A DISTANCE OF 240.36 FEET; THENCE RUN SOUTH 03'49'20" WEST TO A POINT LYING ON THE SOUTHERLY LINE OF THE AFORESAID TRACT P-4, FOR A DISTANCE OF 55.88 FEET; THENCE RUN SOUTH 89'21'27" WEST ALONG SAID SOUTHERLY LINE, FOR A DISTANCE OF 25.08 FEET TO THE POINT OF BEGINNING.

CONTAINING 7,672 SQUARE FEET OR 0.176 ACRES, MORE OR LESS.

LEGEND:

POC	POINT OF COMMENCEMENT
POB	POINT OF BEGINNING
SEC	SECTION
Q	CENTER LINE
PB.	PLAT BOOK
PG(S).	PAGE(S)

	LINE TAL	
LINE	LENGTH	BEARING
L1	12.61	N89°21'27"E
L2	56.58'	NO3'49'20"E
L3	11.42'	S89 09'57"W
L4	23.97'	NO0°27'30"W
L5	35.83'	N89"15'58"E
L6	55.88'	S03'49'20"W
L7	25.08'	S89°21'27"W



SHEET 1 OF 2 SEE SHEET 2 OF 2 FOR SKETCH OF DESCRIPTION



16 East Plant Street Winter Gerden, Florida 34787 * (407) 654-5355

SURVEYOR'S NOTES:

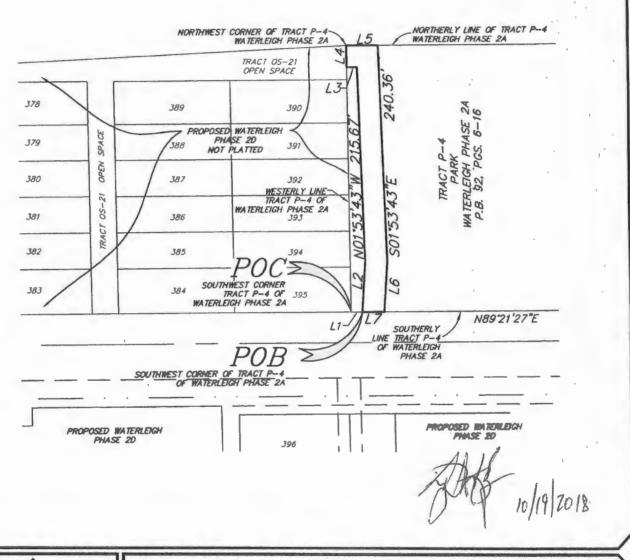
- THIS SKETCH IS NOT VALID UNLESS SIGNED AND SEALED WITH AN EMBOSSED SURVEYOR'S SEAL.
 BEARINGS SHOWN HEREON ARE ASSUMED AND BASED ON SOUTH LINE OF TRACT P-4 OF
 SECTION 7, TOWNSHIP 24 SOUTH, RANGE 27 EAST, BEING NORTH 89"21"27" EAST.
 THE LEGAL DESCRIPTION WAS PREPARED WITHOUT BENEFIT OF TITLE.
 THE RECORDING INFORMATION SHOWN HEREON WAS OBTAINED FROM THE ORANGE COUNTY PUBLIC ACCESS SYSTEM.
- DELINEATION OF THE LANDS SHOWN HEREON ARE AS PER THE CLIENT'S INSTRUCTIONS

20140340 CALCULATED BY: SEJ 8-20-18 DRAWN BY:__ DATE 1" = 100 FEET CHECKED BY: SCALE: FIELD BY: N/A

FOR THE LICENSED BUSINESS # 6723 BY:

JAMES L. BICKMAN P.S.M. # 5633

TRACT SW-1 STORMWATER POND WATERLEIGH PHASE 2A P.B. 92, PGS. 6-16





16 East Plant Street Winter Garden, Floride 34787 * (407) 654-5355

SURVEYOR'S NOTES:

- THIS SKETCH IS NOT VALID UNLESS SIGNED AND SEALED WITH AN EMBOSSED SURVEYOR'S SEAL.
 BEARINGS SHOWN HEREON ARE ASSUMED AND BASED ON SOUTH LINE OF TRACT P-4 OF.
 SECTION 7, TOWNSHIP 24 SOUTH, RANGE 27 EAST, BEING MORTH 80°21'27" EAST,
 THE LEGAL DESCRIPTION WAS PREPARED WITHOUT BENEFIT OF TITLE.
 THE RECORDING INFORMATION SHOWN HEREON WAS OBTAINED FROM THE ORANGE COUNTY PUBLIC ACCESS SYSTEM.
 DELINEATION OF THE LANDS SHOWN HEREON ARE AS PER THE CLIENT'S INSTRUCTIONS.

JOB NO	20140340	CALCULATED BY: SEJ
DATE:	8-20-18	DRAWN BY: WB
SCALE:	1" = 100 FEET	CHECKED BY: MR
FIELD BY:_	N/A	

SHEET 2 OF 2 SEE SHEET 1 OF 2 FOR LEGAL DESCRIPTION, LEGEND AND TABLE

SHEET

APPROVED

BY ORANGE COUNTY BOARD

DE COUNTY COMMISSIONERS

JUN 0 4 2010

THIS IS A DONATION

Project: Waterleigh Phase 2D

TEMPORARY DRAINAGE EASEMENT

THIS INDENTURE, Made this 1419 day of December A.D., 2018, between D.R. Horton, Inc., a corporation organized and existing under the laws of the state of Delaware, whose address is 1341 Horton Circle, Arlington, Texas, 76148, GRANTOR, and ORANGE COUNTY, a charter county and political subdivision of the state of Florida, whose address is P. O. Box 1393, Orlando, Florida 32802-1393, GRANTEE.

WITNESSETH, That the GRANTOR, in consideration of the sum of \$10.00 and other valuable considerations, paid by the GRANTEE, the receipt whereof is hereby acknowledged, does hereby give and grant to the GRANTEE and its assigns, an easement for drainage purposes, with full authority to enter upon, construct, and maintain, as the GRANTEE and its assigns may deem necessary, a drainage ditch, pipe, or facility over, under, and upon the following described lands situate in Orange County aforesaid, towit:

SEE ATTACHED EXHIBIT "A"

Property Appraiser's Parcel Identification Number:

a portion of

<u>07-24-27-0000-003</u>

TO HAVE AND TO HOLD said easement unto said GRANTEE and its assigns forever; provided, however, the easement hereby granted shall automatically terminate, without the necessity of the GRANTOR undertaking vacation proceedings or obtaining any release from the GRANTEE, at such time as GRANTOR or its successors or assigns shall cause the property over which the easement passes to be included in a subdivision plat recorded among the public records of Orange County, Florida.

THE GRANTEE herein and its assigns shall have the right to clear and keep clear all trees, undergrowth, and other obstructions that may interfere with normal operation or maintenance of the drainage ditch, pipe, or facility, out of and away from the herein granted easement, and the GRANTOR, its heirs, successors, and assigns agree not to build, construct, or create, nor permit others to build, construct, or create any buildings or other structures on the herein granted easement that may interfere with the normal operation or maintenance of the drainage ditch, pipe, or facility.

\

Project: Waterleigh Phase 2D

of Orange County, Florida

IN WITNESS WHEREOF, the GRANTOR has caused these presents to be executed in its name.

Signed, sealed and delivered	D.R. Horton, Inc., a Delaware corporation
in the presence of:	Ω
Witness	BY:
Witness	
Dallas Austin	Christopher Wrenn
Printed Name	Christopher Wrenn Printed Name Assistant Secretary Title
	: Acciel- 1 Consolo
	HSSISTANT SPECIETARY
Witness	Title
John Valantaci	
Printed Name	
Printed Name	
(Signature of TWO witnesses required by Florida law)
(3-8	,
STATE OF FLURIDA	
COUNTY OF ORANGE	
The foregoing instrument was acknowledged 20 19, by Chrs by her Wrenn of D.R. Horton, Inc., a Delaware corporation, on beha	before me this 14 or Doce m her
20 18 by Class transcent was acknowledged	as Assistant Servatory
of D.R. Horton, Inc., a Delaware corporation, on beha	If of the corporation. He/She H is personally known
to me or \(\square\) has produced	as, identification.
1	
	1//////////////////////////////////////
(Notary Seal)	// tx (- / l.th
(,,	Notary Signature
	11.1. 11.1
NICHOLAS C. CHRISTAKOS	Michael Christahos
MY COMMISSION # GG 165906 EXPIRES: January 4, 2022	Printed Notary Name
Bonded Thru Notary Public Underwriters	
	Notary Public in and for
This is a facility of the same	the county and state aforesaid.
This instrument prepared by:	My commission expires:
Kimberly Heim, a staff employee in the course of duty with the	My commission expires:
Real Estate Management Division	
	2

LEGAL DESCRIPTION

A STRIP OF LAND LYING IN SECTION 7, TOWNSHIP 24 SOUTH, RANGE 27 EAST, ORANGE COUNTY, FLORIDA, DESCRIBED AS FOLLOWS:

COMMENCE AT THE NORTHEAST CORNER OF THE SOUTHEAST QUARTER OF SECTION 7, TOWNSHIP 24 SOUTH, RANGE 27 EAST; THENCE RUN SOUTH 00'44'55" WEST, ALONG THE EAST LINE OF THE SOUTHEAST QUARTER OF SAID SECTION 7, FOR A DISTANCE OF 319.98 FEET; THENCE RUN NORTH 89°15'05" WEST. DEPARTING SAID EAST LINE, FOR A DISTANCE OF 221.05 FEET TO A POINT ON A NON-TANGENT CURVE HAVING A RADIUS OF 25.00 FEET, A CHORD BEARING OF NORTH 75'49'53" WEST AND A CHORD DISTANCE OF 32.91 FEET; THENCE RUN NORTHWESTERLY ALONG THE ARC OF SAID CURVE THROUGH A CENTRAL ANGLE OF 8298 56" FOR A DISTANCE OF 35.92 FEET, TO A POINT OF REVERSE CURVATURE OF A CURVE HAVING A RADIUS OF 230.00 FEET. A CHORD BEARING OF SOUTH 76"11"03" WEST AND A CHORD DISTANCE OF 104.83 FEET; THENCE RUN SOUTHWESTERLY ALONG THE ARC OF SAID CURVE THROUGH A CENTRAL ANGLE OF 26°20'48" FOR A DISTANCE OF 105.76 FEET TO A POINT OF TANGENCY; THENCE RUN SOUTH 89'21'27" WEST, FOR A DISTANCE OF 44.91 FEET, TO A POINT OF CURVATURE OF A CURVE CONCAVE SOUTHEASTERLY HAVING A RADIUS OF 25.00 FEET, A CHORD BEARING OF SOUTH 4503'11" WEST AND A CHORD DISTANCE OF 34.92 FEET; THENCE RUN SOUTHWESTERLY ALONG THE ARC OF SAID CURVE THROUGH A CENTRAL ANGLE OF 88'36'33" FOR A DISTANCE OF 38.66 FEET TO A POINT OF TANGENCY; THENCE RUN SOUTH 00'44'54" WEST, FOR DISTANCE OF 295.69 FEET; THENCE RUN SOUTH 89"21'27" WEST, FOR A DISTANCE OF 228.10 FEET; THENCE RUN NORTH 00'38'33" WEST, FOR DISTANCE OF 39.33 FEET TO THE POINT OF BEGINNING; THENCE RUN SOUTH 89"21"27" WEST, FOR A DISTANCE OF 104.49 FEET; THENCE RUN NORTH 00"00"00" EAST, FOR A DISTANCE OF 20.67 FEET; THENCE RUN NORTH 89"21"27" EAST, FOR A DISTANCE OF 104.26 FEET; THENCE RUN SOUTH 00'38'33" EAST, FOR A DISTANCE OF 20.67 FEET TO THE POINT OF BEGINNING.

CONTAINING 2,158 SQUARE FEET OR 0.049 ACRES, MORE OR LESS.

		CURVE	TABLE		
CURVE	RADIUS	DELTA	LENGTH	CHORD	CHORD BEARING
C1	25.00'	8218'56"	35.92'	32.91'	N75°49'53"W
C2	230.00'	26'20'48"	105.76	104.83	S7671'03"W
C3	25.00'	88'36'33"	38.66	34.92'	S45'03'11"W

	LINE TAE	JLE
LINE	LENGTH	BEARING
L1	44.91'	S89°21'27"W
L2	39.33'	NO0'38'33"W
L3	104.49'	S89°21'27"W
L4	20.67'	N00'00'00"E
L5	104.26'	N89°21'27"E
L6	20.67'	S00'38'33"E



SHEET 1 OF 2 SEE SHEET 2 OF 2 FOR SKETCH OF DESCRIPTION AND LEGEND



16 East Plant Street Winter Gorden, Florido 34787 * (407) 654-5355

SURVEYOR'S NOTES:

THIS SKETCH IS NOT VALID UNLESS SIGNED AND SEALED WITH AN EMBOSSED SURVEYOR'S SEAL. BEARINGS SHOWN HEREON ARE ASSUMED AND BASED ON EAST LINE OF THE SOUTHEAST QUARTER OF SECTION 7, TOWNSHIP 24 SOUTH, RANGE 27 EAST, BEING SOUTH 00'44'55" WEST.

THE LEGAL DESCRIPTION WAS PREPARED WITHOUT BENEFIT OF TITLE

THE RECORDING INFORMATION SHOWN HEREON WAS OBTAINED FROM THE ORANGE COUNTY PUBLIC ACCESS SYSTEM.

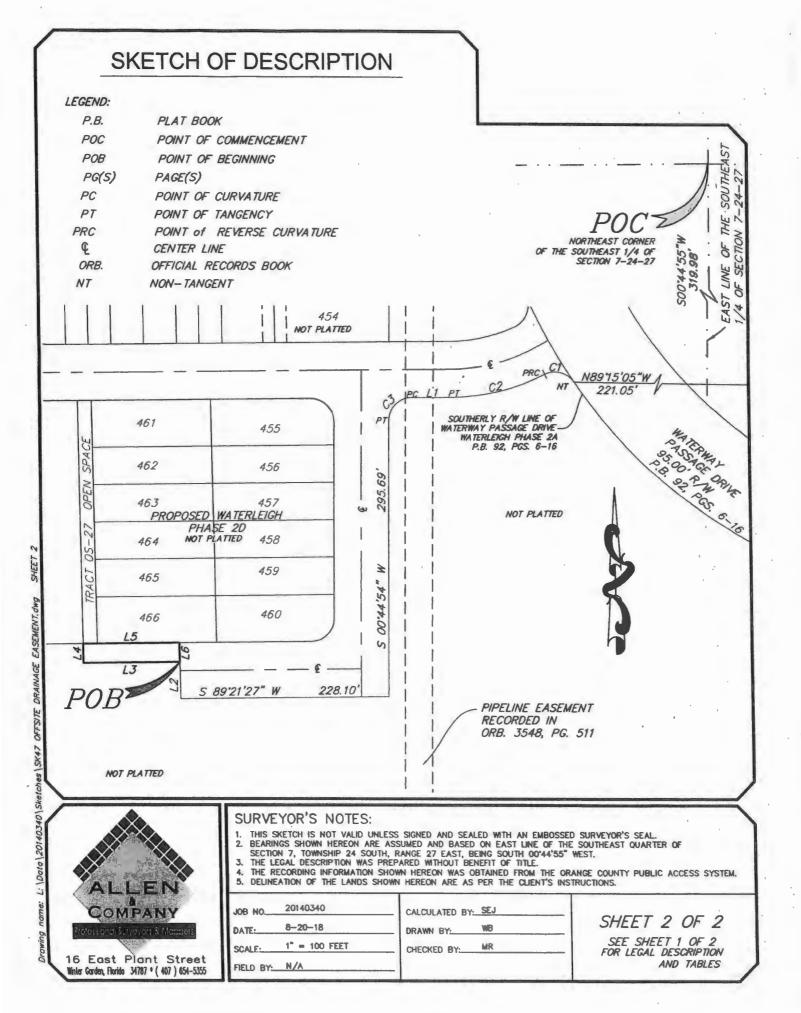
5. DELINEATION OF THE LANDS SHOWN HEREON ARE AS PER THE CLIENT'S INSTRUCTIONS.

JOB NO	20140340	CALCULATED BY: SEJ
	8-20-18	DRAWN BY: WB
SCALE:	1" = 100 FEET	CHECKED BY: MR
FIELD BY:	N/A	REVISED: 10-22-18

FOR THE LICENSED BUSINESS # 6723 BY:

CKMAN P.S.M. # 5633 JAMES L.

L: \Data\20140340



LEGAL DESCRIPTION

A STRIP OF LAND 10.00 FEET IN WIDTH, LYING IN SECTION 7, TOWNSHIP 24 SOUTH, RANGE 27 EAST, ORANGE COUNTY, FLORIDA, DESCRIBED AS FOLLOWS:

COMMENCE AT THE NORTHEAST CORNER OF THE SOUTHEAST QUARTER OF SECTION 7, TOWNSHIP 24 SOUTH, RANGE 27 EAST; THENCE RUN SOUTH 00'44'55" WEST, ALONG THE EAST LINE OF THE SOUTHEAST QUARTER OF SAID SECTION 7, FOR A DISTANCE OF 319.98 FEET; THENCE RUN NORTH 89"15"O5" WEST, DEPARTING SAID EAST LINE, FOR A DISTANCE OF 221.05 FEET TO A POINT ON A NON-TANGENT CURVE HAVING A RADIUS OF 25.00 FEET, A CHORD BEARING OF NORTH 75'49'53" WEST AND A CHORD DISTANCE OF 32.91 FEET; THENCE RUN NORTHWESTERLY ALONG THE ARC OF SAID CURVE THROUGH A CENTRAL ANGLE OF 82"8"56" FOR A DISTANCE OF 35.92 FEET, TO A POINT OF REVERSE CURVATURE OF A CURVE HAVING A RADIUS OF 230.00 FEET, A CHORD BEARING OF SOUTH 7671'03" WEST AND A CHORD DISTANCE OF 104.83 FEET; THENCE RUN SOUTHWESTERLY ALONG THE ARC OF SAID CURVE THROUGH A CENTRAL ANGLE OF 26'20'48" FOR A DISTANCE OF 105.76 FEET TO A POINT OF TANGENCY; THENCE RUN SOUTH 89"21"27" WEST, FOR A DISTANCE OF 44.91 FEET, TO A POINT OF CURVATURE OF A CURVE CONCAVE SOUTHEASTERLY HAVING A RADIUS OF 25.00 FEET, A CHORD BEARING OF SOUTH 45'03'11" WEST AND A CHORD DISTANCE OF 34.92 FEET; THENCE RUN SOUTHWESTERLY ALONG THE ARC OF SAID CURVE THROUGH A CENTRAL ANGLE OF 88"36"33" FOR A DISTANCE OF 38,66 FEET TO A POINT OF TANGENCY: THENCE RUN SOUTH 00'44'54" WEST, FOR DISTANCE OF 70.36 FEET TO THE POINT OF BEGINNING; THENCE RUN SOUTH 89'15'06" EAST, FOR A DISTANCE OF 10.00 FEET; THENCE RUN SOUTH 00'44'54" WEST, FOR DISTANCE OF 235.09 FEET; THENCE RUN SOUTH 89°21'27" WEST, FOR A DISTANCE OF 10.00 FEET; THENCE RUN NORTH 00'44'54" EAST, FOR A DISTANCE OF 235.34 FEET TO THE POINT OF BEGINNING.

CONTAINING 2,352 SQUARE FEET OR 0.054 ACRES, MORE OR LESS.

		CURVE TA	ABLE		
CURVE	RADIUS	DELTA	LENGTH	CHORD	CHORD BEARING
C1	25.00'	8248'56"	35.92'	32.91'	N75'49'53"W
C2	230.00'	26'20'48"	105.76	104.83	57671'03"W
C3	25.00'	88'36'33"	38.66' -	34.92'	S45'03'11"W

LINE TABLE			
LINE	LENGTH	BEARING	
L1	44.91'	S89°21'27"W	
L2	70.36	500°44'54"W	
L3	10.00'	S8975'06"E	
L4	10.00'	S89°21'27"W	

SHEET 1 OF 2 SEE SHEET 2 OF 2 FOR SKETCH OF DESCRIPTION



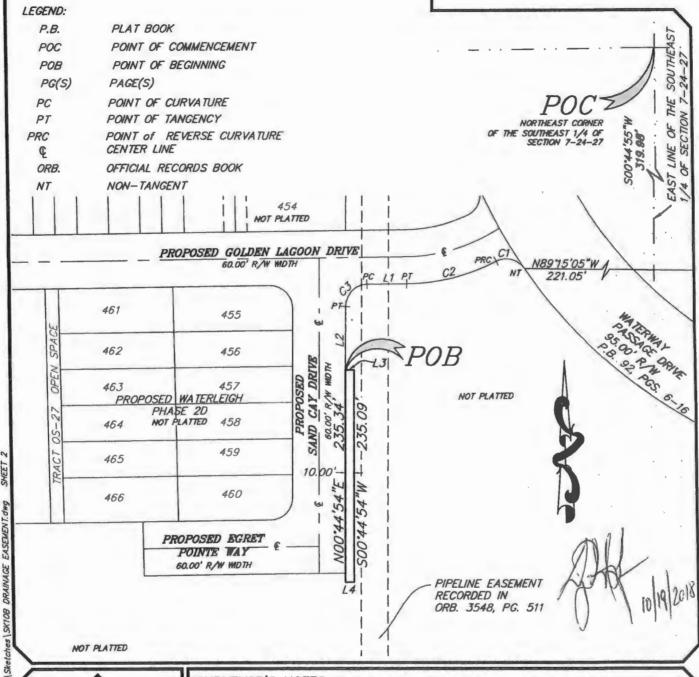
16 East Plant Street Winter Garden, Florido 34787 ° (407) 654-5355

SURVEYOR'S NOTES:

- THIS SKETCH IS NOT VALID UNLESS SIGNED AND SEALED WITH AN EMBOSSED SURVEYOR'S SEAL
- BEARINGS SHOWN HEREON ARE ASSUMED AND BASED ON EAST LINE OF THE SOUTHEAST QUARTER OF SECTION 7, TOWNSHIP 24 SOUTH, RANGE 27 EAST, BEING SOUTH 00'44'55" WEST. THE LEGAL DESCRIPTION WAS PREPARED WITHOUT BENEFIT OF TITLE.
- THE RECORDING INFORMATION SHOWN HEREON WAS OBTAINED FROM THE ORANGE CCUNTY PUBLIC ACCESS SYSTEM.

DELINEATION OF THE LANDS SHOWN HEREON ARE AS PER THE CLIENT'S INSTRUCTIONS.

JOB NO	20140340	CALCULATED BY: MR	FOR	THE	LICENSED	BUSINESS	# 672	23 BY
DATE:	10-4-18	DRAWN BY: WB			11			
SCALE:	1" = 100 FEET	CHECKED BY: MR			111			
FIELD BY:	N/A		1	JAME	S L. RICK	MAN P.S.M.	# 563	53





Winter Garden, Florido 34787 ° (407) 654-5355

L: \Doto\20140340

SURVEYOR'S NOTES:

- THIS SKETCH IS NOT VALID UNLESS SIGNED AND SEALED WITH AN EMBOSSED SURVEYOR'S SEAL.
 BEARINGS SHOWN HEREON ARE ASSUMED AND BASED ON EAST LINE OF THE SOUTHEAST QUARTER OF
 SECTION 7, TOWNSHIP 24 SOUTH, RANGE 27 EAST, BEING SOUTH 00°44°55" WEST.
 THE LEGAL DESCRIPTION WAS PREPARED WITHOUT BENEFIT OF TITLE.
 THE RECORDING INFORMATION SHOWN HEREON WAS OBTAINED FROM THE ORANGE COUNTY PUBLIC ACCESS SYSTEM.
- DELINEATION OF THE LANDS SHOWN HEREON ARE AS PER THE CLIENT'S INSTRUCTIONS.

JOB NO	20140340	CALCULATED BY: MR	SHEET 2 OF 2
DATE:	10-04-18	DRAWN BY: WB	SEE SHEET 1 OF 2 FOR LEGAL DESCRIPTION
SCALE:	1" = 100 FEET	CHECKED BY: MR	AND TABLES
FIELD BY:	N/A		

Project: Waterleigh Phase 2D

SUBORDINATION OF ENCUMBRANCE TO PROPERTY RIGHTS TO ORANGE COUNTY

KNOW ALL MEN BY THESE PRESENTS: That Whereas, it is proposed by Orange County, a charter county and political subdivision of the state of Florida, whose address is P.O. Box 1393, Orlando, Florida 32802-1393, to locate, construct, maintain, and/or improve a drainage project in Orange County, Florida; and,

WHEREAS, A portion of the lands involved and necessary to said project is subject to the below encumbrance held by the undersigned; and,

WHEREAS, On behalf of Orange County, a request has been made for the undersigned to subordinate said encumbrance to the property rights of Orange County in and to the portion of the premises hereinafter described.

NOW, THEREFORE, WITNESSETH: That for and in consideration of the premises and One Dollar and other good and valuable considerations paid, receipt of which is hereby acknowledged, the undersigned subordinates said encumbrance as it has been or as may be modified and amended from time to time to the property rights of Orange County to locate, construct, maintain, and/or improve said project over, through, upon, and/or across the following described lands, being a portion of the encumbered premises in Orange County, Florida, to-wit:

SEE ATTACHED EXHIBIT "A"

Encumbrances:

Declaration of Covenants, Conditions, Easements and Restrictions for Atwater Bay at Waterleigh Development filed April 18, 2017
Recorded in Official Records Document No. 20170211844
in the Public Records of Orange County, Florida

PROVIDED ALWAYS, NEVERTHELESS, and it is expressly understood and agreed that this instrument subordinates said encumbrance insofar as same affects the rights and privileges of Orange County, in its use of the land specifically above described for drainage purposes only, and that nothing herein contained shall in any way affect, alter, impair, minimize, or diminish the effect of said encumbrance or the remedies at law or in equity for recovering thereon, or against the parties charged thereby, the full amount of all sums secured by and/or due under the same. It is further understood and agreed that in the event said above described premises are abandoned by Orange County and cease to be used for drainage purposes that in such event the subordination of said encumbrance shall become of the same status with reference to such abandoned portion as if the subordination had never been made.

IN WITNESS WHEREOF, the said holder of said encumbrances has duly executed this instrument Pebruan . A.D. 20 19. Signed, sealed, and delivered Waterleigh Master Community Association, Inc., in the presence of: a Florida not for profit corporation Witness Witness STATE OF ______F The foregoing instrument was acknowledged before me this 13th of Frbrau.

20 19 by Wren. as Ast Search of Waterleigh Master

Community Association. Inc. a Florida not for profit corporation. on behalf of the corporation. is personally known to me or \square has produced as identification. (Notary Seal) NICHOLAS C. CHRISTAKOS MY COMMISSION # GG 165906 EXPIRES: January 4, 2022 Bonded Thru Notary Public Underwriters Notary Public in and for The county and state aforesaid My commission expires: 1/4/22

This instrument prepared by:

Project: Waterleigh Phase 2D

Kim Heim, a staff employee in the course of duty with the Real Estate Management Division of Orange County, Florida

this A.D. 20_	aid encumbrances has duly executed this instrument
Signed, sealed, and delivered in the presence of: Witness	D.R. Horton, Inc., a Delaware corporation BY:
Michael Gardner Printed Name	Printed Name Actifant Secretary Title
Witness Marther Stocz Printed Name	Title Teacher
STATE OF Floods COUNTY OF Orang	·~ / / /
The foregoing instrument was acknowledged by 2019, by Chris Writen, as Assired Delaware corporation, on behalf of the corporation (He produced as identification.	of D.R. Horton. Inc., a She Is personally known to me or I has
(Notary Seal)	Notary Signature Nicholas Christeler Printed Notary Name
NICHOLAS C. CHRISTAKOS MY COMMISSION # GG 165906 EXPIRES: January 4, 2022 Bonded Thru Notary Public Underwriters	Notary Public in and for The county and state aforesaid My commission expires: 1/4/22

this 1312 day of February, A.D. 20 1	id encumbrances has duly executed this instrument
Signed, sealed, and delivered in the presence of: Witness	Waterleigh Phase 2, SFR Community Association, Inc., a Florida not for profit corporation BY:
Michiel Gardner Printed Name	Printed Name
Witness	Title
Printed Name STATE OF Hunda COUNTY OF Orang	
The foregoing instrument was acknowledged be 20 19, by Chris Virgin, as Community Association, Inc., a Florida not for profit co is personally known to me or has produced (Notary Seal)	of Waterleigh Phase SFR reporation, on behalf of the corporation. Ale She as identification.
NICHOLAS C. CHRISTAKOS MY COMMISSION # GG 165906 EXPIRES: January 4, 2022 Bonded Thru Notary Public Underwriters	Notary Signature Nichles O Chresteles Printed Notary Name Notary Public in and for The county and state aforesaid My commission expires: 1/4/2
	1 1 2

LEGAL DESCRIPTION

A STRIP OF LAND LYING IN TRACT P-4, WATERLEIGH PHASE 2A, ACCORDING TO THE PLAT THEREOF AS RECORDED IN PLAT BOOK 92, PAGES 6 THROUGH 16 OF THE PUBLIC RECORDS OF ORANGE COUNTY, FLORIDA DESCRIBED AS FOLLOWS:

COMMENCE AT THE SOUTHWEST CORNER OF SAID TRACT P-4; THENCE RUN NORTH 89'21'27" EAST. ALONG THE SOUTHERLY LINE OF SAID TRACT P-4, FOR A DISTANCE OF 12.61 FEET THE POINT OF BEGINNING; THENCE RUN NORTH 03'49'20" EAST DEPARTING SAID SOUTHERLY LINE, FOR A DISTANCE OF 56.58 FEET; THENCE RUN NORTH 0153'43" WEST, FOR A DISTANCE OF 215.67 FEET; THENCE RUN SOUTH 89'09'57" WEST, FOR A DISTANCE OF 11.42 FEET TO A POINT LYING ON THE WESTERLY LINE OF SAID TRACT P-4; THENCE RUN NORTH 00'27'30" WEST ALONG SAID WESTERLY LINE, FOR A DISTANCE OF 23.97 FEET TO THE NORTHWEST CORNER OF SAID TRACT P-4; THENCE RUN NORTH 89"15"58" EAST ALONG THE NORTHERLY LINE OF SAID TRACT P-4, FOR A DISTANCE OF 35.83 FEET; THENCE RUN SOUTH 01'53'43" EAST DEPARTING SAID NORTHERLY LINE, FOR A DISTANCE OF 240.36 FEET; THENCE RUN SOUTH 03'49'20" WEST TO A POINT LYING ON THE SOUTHERLY LINE OF THE AFORESAID TRACT P-4, FOR A DISTANCE OF 55.88 FEET; THENCE RUN SOUTH 89'21'27" WEST ALONG SAID SOUTHERLY LINE, FOR A DISTANCE OF 25.08 FEET TO THE POINT OF BEGINNING.

CONTAINING 7,672 SQUARE FEET OR 0.176 ACRES, MORE OR LESS.

LEGEND:

SHEET

EASEMENT. dwg

DRAINAGE

POC	POINT OF COMMENCEMENT
POB	POINT OF BEGINNING
SEC	SECTION
Q	CENTER LINE
PB.	PLAT BOOK
PG(S).	PAGE(S)

	LINE TAL	BLE
LINE	LENGTH	BEARING
L1	12.61'	N89'21'27"E
L2	56.58'	NO3'49'20"E
L3	11.42'	S89°09'57"W
L4	23.97'	NO0'27'30"W
L5	35.83'	N8945'58"E
L6	55.88'	S03'49'20"W
L7	25.08'	S89'21'27"W



SHEET 1 OF 2 SEE SHEET 2 OF 2 FOR SKETCH OF DESCRIPTION



16 East Plant Street Winter Carden, Florida 34787 * (407) 654-5355

SURVEYOR'S NOTES:

THIS SKETCH IS NOT VALID UNLESS SIGNED AND SEALED WITH AN EMBOSSED SURVEYOR'S SEAL. BEARINGS SHOWN HEREON ARE ASSUMED AND BASED ON SOUTH LINE OF TRACT.P-4 OF SECTION 7, TOWNSHIP 24 SOUTH, RANGE 27 EAST, BEING NORTH 89'21'27" EAST. THE LEGAL DESCRIPTION WAS PREPARED WITHOUT BENEFIT OF TITLE.

THE LEGAL DESCRIPTION WAS PREPARED WITHOUT BENEFIT OF TITLE.

THE RECORDING INFORMATION SHOWN HEREON WAS OBTAINED FROM THE ORANGE COUNTY PUBLIC ACCESS SYSTEM.

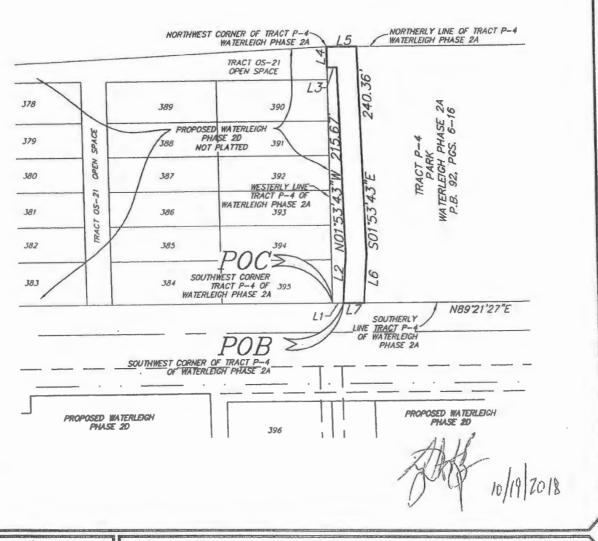
DELINEATION OF THE LANDS SHOWN HEREON ARE AS PER THE CLIENT'S INSTRUCTIONS.

DB NO	20140340	CALCULATED BY:_	SEJ
ATE:	8-20-18	DRAWN BY:	WB
CALE:		CHECKED BY:	
ICIO DV.	N/A		

FOR THE LICENSED BUSINESS # 6723 BY:

JAMES L. BICKMAN P.S.M. # 5633

TRACT SW-1 STORMWATER POND WATERLEIGH PHASE 2A P.B. 92, PGS. 6-16





16 East Plant Street Winler Garden, Floride 34787 * (407) 654-5355

SURVEYOR'S NOTES:

- 1. THIS SKETCH IS NOT VALID UNLESS SIGNED AND SEALED WITH AN EMBOSSED SURVEYOR'S SEAL.

 2. BEARINGS SHOWN HEREON ARE ASSUMED AND BASED ON SOUTH LINE OF TRACT P-4 OF SECTION 7, TOWNSHIP 24 SOUTH, RANGE 27 EAST, BEING NORTH 89'21'27" EAST.

 3. THE LEGAL DESCRIPTION WAS PREPARED WITHOUT BENEFIT OF TITLE.

 4. THE RECORDING INFORMATION SHOWN HEREON WAS OBTAINED FROM THE ORANGE COUNTY PUBLIC ACCESS SYSTEM.

 5. DELINEATION OF THE LANDS SHOWN HEREON ARE AS PER THE CLIENT'S INSTRUCTIONS.

OB NO	20140340	CALCULATED BY: SEJ	SH
ATE:	8-20-18	DRAWN BY: WB	SE
CALE:	1" = 100 FEET	CHECKED BY: MR	FO
TELD BY	N/A		LEC

HEET 2 OF 2 E SHEET 1 OF 2 OR LEGAL DESCRIPTION, GEND AND TABLE

SHEET

PUBLIC DRAINAGE EASEMENT. dwg

LEGAL DESCRIPTION

A STRIP OF LAND LYING IN SECTION 7, TOWNSHIP 24 SOUTH, RANGE 27 EAST, ORANGE COUNTY, FLORIDA, DESCRIBED AS FOLLOWS:

COMMENCE AT THE NORTHEAST CORNER OF THE SOUTHEAST QUARTER OF SECTION 7, TOWNSHIP 24 SOUTH, RANGE 27 EAST; THENCE RUN SOUTH 00'44'55" WEST, ALONG THE EAST LINE OF THE SOUTHEAST QUARTER OF SAID SECTION 7, FOR A DISTANCE OF 319.98 FEET; THENCE RUN NORTH 89"15"05" WEST, DEPARTING SAID EAST LINE, FOR A DISTANCE OF 221.05 FEET TO A POINT ON A NON-TANGENT CURVE HAVING A RADIUS OF 25.00 FEET. A CHORD BEARING OF NORTH 75'49'53" WEST AND A CHORD DISTANCE OF 32.91 FEET: THENCE RUN NORTHWESTERLY ALONG THE ARC OF SAID CURVE THROUGH A CENTRAL ANGLE OF 82'18'56" FOR A DISTANCE OF 35.92 FEET, TO A POINT OF REVERSE CURVATURE OF A CURVE HAVING A RADIUS OF 230.00 FEET, A CHORD BEARING OF SOUTH 76"11"03" WEST AND A CHORD DISTANCE OF 104.83 FEET; THENCE RUN SOUTHWESTERLY ALONG THE ARC OF SAID CURVE THROUGH A CENTRAL ANGLE OF 26"20"48" FOR A DISTANCE OF 105.76 FEET TO A POINT OF TANGENCY; THENCE RUN SOUTH 89'21'27" WEST, FOR A DISTANCE OF 44.91 FEET, TO A POINT OF CURVATURE OF A CURVE CONCAVE SOUTHEASTERLY HAVING A RADIUS OF 25.00 FEET, A CHORD BEARING OF SOUTH 45'03'11" WEST AND A CHORD DISTANCE OF 34.92 FEET; THENCE RUN SOUTHWESTERLY ALONG THE ARC OF SAID CURVE THROUGH A CENTRAL ANGLE OF 88'36'33" FOR A DISTANCE OF 38.66 FEET TO A POINT OF TANGENCY; THENCE RUN SOUTH 00'44'54" WEST, FOR DISTANCE OF 295.69 FEET; THENCE RUN SOUTH 89"21'27" WEST, FOR A DISTANCE OF 228.10 FEET; THENCE RUN NORTH 00'38'33" WEST, FOR DISTANCE OF 39.33 FEET TO THE POINT OF BEGINNING: THENCE RUN SOUTH 89'21'27" WEST, FOR A DISTANCE OF 104.49 FEET: THENCE RUN NORTH 00'00'00" EAST, FOR A DISTANCE OF 20.67 FEET; THENCE RUN NORTH 89'21'27" EAST, FOR A DISTANCE OF 104.26 FEET; THENCE RUN SOUTH 00"38'33" EAST, FOR A DISTANCE OF 20.67 FEET TO THE POINT OF BEGINNING.

CONTAINING 2,158 SQUARE FEET OR 0.049 ACRES, MORE OR LESS.

		CURVE	TABLE		
CURVE	RADIUS	DELTA	LENGTH	CHORD	CHORD BEARING
C1	25.00'	82'18'56"	35.92'	32.91'	N75'49'53"W
C2	230.00'	26'20'48"	105.76'	104.83'	S7671'03"W
C3	25.00'	88'36'33"	38.66'	34.92'	S45'03'11"W

	LINE TAE	BLE	
LINE LENGTH BEARIN			
L1	44.91'	S89°21'27"W	
L2	39.33'	NO0'38'33"W	
L3	104.49'	S89'21'27"W	
L4	20.67'	N00'00'00"E	
L5	104.26'	N89°21'27"E	
L6	20.67'	S00'38'33"E	



SHEET 1 OF 2 SEE SHEET 2 OF 2 FOR SKETCH OF DESCRIPTION AND LEGEND



DRAINAGE

OFFSITE

15K47

L: \Data\20140340\Sketches

SURVEYOR'S NOTES:

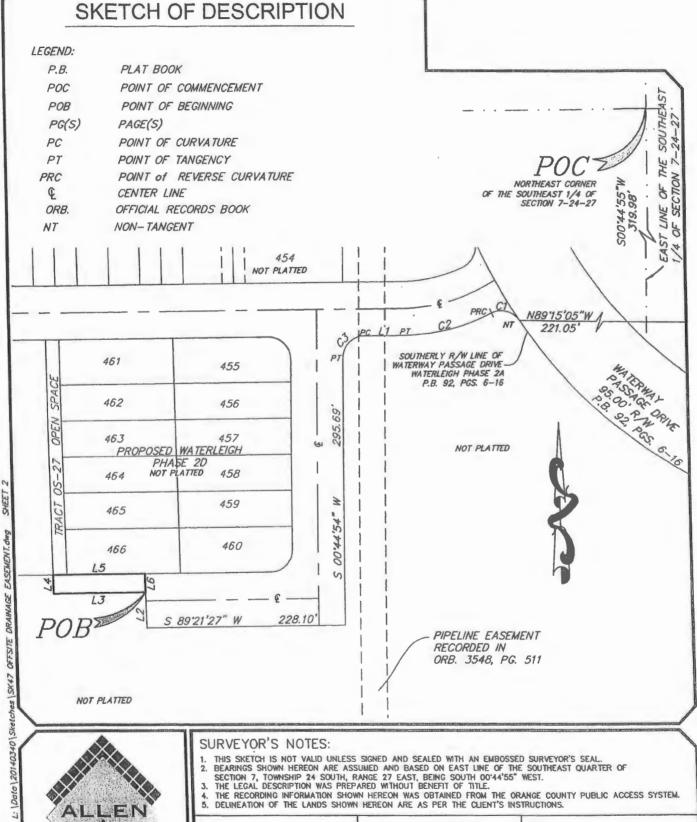
THIS SKETCH IS NOT VALID UNLESS SIGNED AND SEALED WITH AN EMBOSSED SURVEYOR'S SEAL.
BEARINGS SHOWN HEREON ARE ASSUMED AND BASED ON EAST LINE OF THE SOUTHEAST QUARTER OF
SECTION 7, TOWNSHIP 24 SOUTH, RANGE 27 EAST, BEING SOUTH 00'44'55" WEST.
THE LEGAL DESCRIPTION WAS PREPARED WITHOUT BENEFIT OF TITLE.
THE RECORDING INFORMATION SHOWN HEREON WAS OBTAINED FROM THE ORANGE COUNTY PUBLIC ACCESS SYSTEM.

DELINEATION OF THE LANDS SHOWN HEREON ARE AS PER THE CLIENT'S INSTRUCTIONS.

OR NO	20140340	CALCULATED BY:	SEJ
		DRAWN BY:	
CALE:		CHECKED BY:	
IELD BY:	N/A	REVISED:	10-22-18

OR THE LICENSED BUSINESS # 6723 BY:

JAMES L. CKMAN P.S.M. # 5633



ALLEN
COMPANY
Picless onal Surveyors & Inlappels

16 East Plant Street
Water Garden, Rarido 34787 (407) 651-5355

JOB NO	20140340	CALCULATED BY: SEJ
DATE:	8-20-18	DRAWN BY: WB
SCALE:	1" = 100 FEET	CHECKED BY: MR
FIELD BY:	N/A	

SHEET 2 OF 2

SEE SHEET 1 OF 2

FOR LEGAL DESCRIPTION

AND TABLES

LEGAL DESCRIPTION

A STRIP OF LAND 10.00 FEET IN WIDTH, LYING IN SECTION 7, TOWNSHIP 24 SOUTH, RANGE 27 EAST, ORANGE COUNTY, FLORIDA, DESCRIBED AS FOLLOWS:

COMMENCE AT THE NORTHEAST CORNER OF THE SOUTHEAST QUARTER OF SECTION 7, TOWNSHIP 24 SOUTH, RANGE 27 EAST; THENCE RUN SOUTH 00°44'55" WEST, ALONG THE EAST LINE OF THE SOUTHEAST QUARTER OF SAID SECTION 7, FOR A DISTANCE OF 319.98 FEET; THENCE RUN NORTH 89°15'05" WEST, DEPARTING SAID EAST LINE, FOR A DISTANCE OF 221.05 FEET TO A POINT ON A NON-TANGENT CURVE HAVING A RADIUS OF 25.00 FEET, A CHORD BEARING OF NORTH 75'49'53" WEST AND A CHORD DISTANCE OF 32.91 FEET; THENCE RUN NORTHWESTERLY ALONG THE ARC OF SAID CURVE THROUGH A CENTRAL ANGLE OF 82'18'56" FOR A DISTANCE OF 35.92 FEET, TO A POINT OF REVERSE CURVATURE OF A CURVE HAVING A RADIUS OF 230.00 FEET, A CHORD BEARING OF SOUTH 76'11'03" WEST AND A CHORD DISTANCE OF 104.83 FEET; THENCE RUN SOUTHWESTERLY ALONG THE ARC OF SAID CURVE THROUGH A CENTRAL ANGLE OF 26'20'48" FOR A DISTANCE OF 105.76 FEET TO A POINT OF TANGENCY; THENCE RUN SOUTH 89'21'27" WEST, FOR A DISTANCE OF 44.91 FEET, TO A POINT OF CURVATURE OF A CURVE CONCAVE SOUTHEASTERLY HAVING A RADIUS OF 25.00 FEET, A CHORD BEARING OF SOUTH 45'03'11" WEST AND A CHORD DISTANCE OF 34.92 FEET; THENCE RUN SOUTHWESTERLY ALONG THE ARC OF SAID CURVE THROUGH A CENTRAL ANGLE OF 88'36'33" FOR A DISTANCE OF 38.66 FEET TO A POINT OF TANGENCY; THENCE RUN SOUTH 00'44'54" WEST, FOR DISTANCE OF 70.36 FEET TO THE POINT OF BEGINNING; THENCE RUN SOUTH 89'15'06" EAST, FOR A DISTANCE OF 10.00 FEET; THENCE RUN SOUTH 00'44'54" WEST, FOR DISTANCE OF 235.09 FEET; THENCE RUN SOUTH 89'21'27" WEST, FOR A DISTANCE OF 10.00 FEET; THENCE RUN NORTH 00'44'54" EAST, FOR A DISTANCE OF 235.34 FEET TO THE POINT OF BEGINNING.

CONTAINING 2.352 SQUARE FEET OR 0.054 ACRES, MORE OR LESS.

		CURVE TA	BLE		
CURVE	RADIUS	DELTA	LENGTH	CHORD	CHORD BEARING
C1	25.00'	82'18'56"	35.92'	32.91'	N75'49'53"W
C2	230.00'	26'20'48"	105.76	104.83'	S76'11'03"W
C3	25.00'	88*36'33"	38.66' -	34.92'	S45°03'11"W

	LINE TA	BLE
LINE	LENGTH	BEARING
L1	44.91'	S89'21'27"W
L2	70.36'	500°44'54"W
L3	10.00'	S89°15'06"E
L4	10.00'	S89'21'27"W

SHEET 1 OF 2 SEE SHEET 2 OF 2 FOR SKETCH OF DESCRIPTION



16 East Plant Street Winter Garden, Florido 34787 * (407) 654-5355

SURVEYOR'S NOTES:

THIS SKETCH IS NOT VALID UNLESS SIGNED AND SEALED WITH AN EMBOSSED SURVEYOR'S SEAL. BEARINGS SHOWN HEREON ARE ASSUMED AND BASED ON EAST LINE OF THE SOUTHEAST QUARTER OF SECTION 7, TOWNSHIP 24 SOUTH, RANGE 27 EAST, BEING SOUTH 00'44'55" WEST. THE LEGAL DESCRETION WAS PREPARED WITHOUT BENEFIT OF TITLE.

THE RECORDING INFORMATION SHOWN HEREON WAS OBTAINED FROM THE ORANGE CCUNTY PUBLIC ACCESS SYSTEM. DELINEATION OF THE LANDS SHOWN HEREON ARE AS PER THE CLIENT'S INSTRUCTIONS.

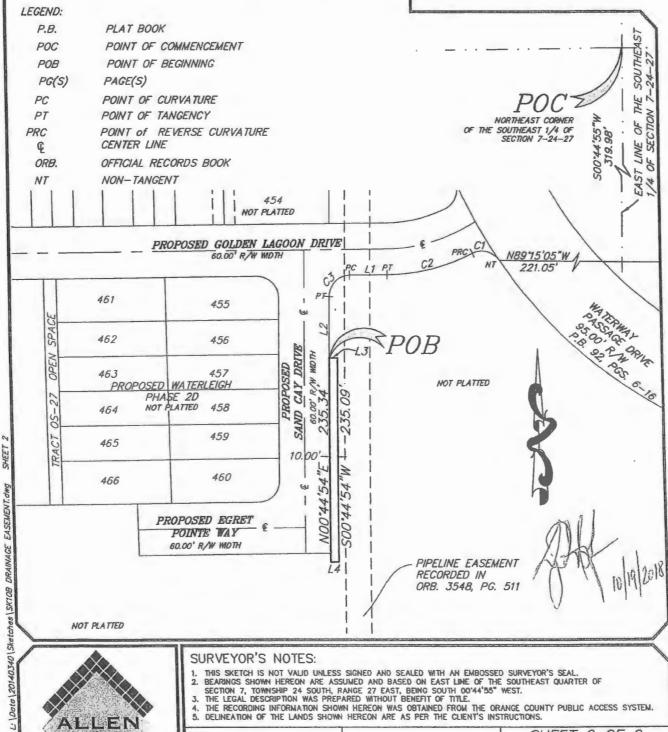
	20140340		MB
JOB NO	20140340	CALCULATED BY:_	7001
DATE:	10-4-18	DRAWN BY:	WB
		CHECKED BY:	
CICID BY	N/A		

FOR THE LICENSED BUSINESS # 6723 BY:

JAMES L. RICKMAN P.S.M. # 5633

SHEET

EASEMENT. dwg





nome:

16 East Plant Street Waler Gorden, Florida 34787 ° (407) 654-5355

SURVEYOR'S NOTES:

- THIS SKETCH IS NOT VALID UNLESS SIGNED AND SEALED WITH AN EMBOSSED SURVEYOR'S SEAL. BEARINGS SHOWN HEREON ARE ASSUMED AND BASED ON EAST LINE OF THE SOUTHEAST QUARTER OF SECTION 7, TOWNSHIP 24 SOUTH, RANGE 27 EAST, BEING SOUTH 00'44'55" WEST. THE LEGAL DESCRIPTION WAS PREPARED WITHOUT BENEFIT OF TITLE. THE RECORDING INFORMATION SHOWN HEREON WAS OBTAINED FROM THE ORANGE COUNTY PUBLIC ACCESS SYSTEM. DELINEATION OF THE LANDS SHOWN HEREON ARE AS PER THE CLIENT'S INSTRUCTIONS.

JOB NO	20140340	CALCULATED BY:	MR
DATE:			WB
SCALE:	1" = 100 FEET	CHECKED BY:	MR
FIELD BY:	N/A		

SHEET 2 OF 2 SEE SHEET 1 OF 2 FOR LEGAL DESCRIPTION AND TABLES

Project: Waterleigh Phase 2D

SUBORDINATION OF ENCUMBRANCE TO PROPERTY RIGHTS TO ORANGE COUNTY

KNOW ALL MEN BY THESE PRESENTS: That Whereas, it is proposed by Orange County, a charter county and political subdivision of the state of Florida, whose address is P.O. Box 1393, Orlando, Florida 32802-1393, to locate, construct, maintain, and/or improve a drainage project in Orange County, Florida; and,

WHEREAS, A portion of the lands involved and necessary to said project is subject to the below encumbrance held by the undersigned; and,

WHEREAS, On behalf of Orange County, a request has been made for the undersigned to subordinate said encumbrance to the property rights of Orange County in and to the portion of the premises hereinafter described.

NOW, THEREFORE, WITNESSETH: That for and in consideration of the premises and One Dollar and other good and valuable considerations paid, receipt of which is hereby acknowledged, the undersigned subordinates said encumbrance as it has been or as may be modified and amended from time to time to the property rights of Orange County to locate, construct, maintain, and/or improve said project over, through, upon, and/or across the following described lands, being a portion of the encumbered premises in Orange County, Florida, to-wit:

SEE ATTACHED EXHIBIT "A"

Encumbrances:

Master Declaration of Covenants, Conditions, Easements and Restrictions for Waterleigh Development filed December 22, 2014
Recorded in Official Records Book 10851, Page 4228
in the Public Records of Orange County, Florida

PROVIDED ALWAYS, NEVERTHELESS, and it is expressly understood and agreed that this instrument subordinates said encumbrance insofar as same affects the rights and privileges of Orange County, in its use of the land specifically above described for drainage purposes only, and that nothing herein contained shall in any way affect, alter, impair, minimize, or diminish the effect of said encumbrance or the remedies at law or in equity for recovering thereon, or against the parties charged thereby, the full amount of all sums secured by and/or due under the same. It is further understood and agreed that in the event said above described premises are abandoned by Orange County and cease to be used for drainage purposes that in such event the subordination of said encumbrance shall become of the same status with reference to such abandoned portion as if the subordination had never been made.

IN WITNESS WHEREOF, the said holder instrument this 131 day of 125000000000000000000000000000000000000	of said encumbrances has duly executed this A.D. 20 19.
Signed, sealed, and delivered in the presence of: Witness	Waterleigh Master Community Association, Inc., a Florida not for profit corporation BY:
Michael Gardner Printed Name	Printed Name
Witness	Title
MATTHEN STOLZ Printed Name	
STATE OF Florida COUNTY OF Orang	
The foregoing instrument was acknowledged bef 20_19_, by	poration, on behalf of the corporation. He she as Aleny fixation.
NICHOLAS C. CHRISTAKOS MY COMMISSION # GG 165906 EXPIRES: January 4, 2022 Bonded Thru Notary Public Underwriters	Notary Signature Nicholas (

Project: Waterleigh Phase 2D IN WITNESS WHEREOF, the said holder of said encumbrances has duly executed this instrument this 1319 day of Floren . A.D. 20 19. Signed, sealed, and delivered D.R. Horton, Inc., in the presence of: a Delaware_corporation BY: Michael Gardner STATE OF Florida COUNTY OF Orange The foregoing instrument was acknowledged before me this 20 19 by Chris Wrenn as Delaware corporation, on behalf of the corporation. He/She is personally known to me or in has produced _____ as identification. (Notary Seal)

> NICHOLAS C. CHRISTAKOS MY COMMISSION # GG 165906 EXPIRES: January 4, 2022 anded Thru Notary Public Underwriters

Printed Notary Name

Notary Public in and for The county and state aforesaid ,/4/20

My commission expires:

This instrument prepared by:

Kim Heim, a staff employee in the course of duty with the Real Estate Management Division of Orange County, Florida

LEGAL DESCRIPTION

A STRIP OF LAND LYING IN TRACT P-4, WATERLEIGH PHASE 2A, ACCORDING TO THE PLAT THEREOF AS RECORDED IN PLAT BOOK 92, PAGES 6 THROUGH 16 OF THE PUBLIC RECORDS OF ORANGE COUNTY, FLORIDA DESCRIBED AS FOLLOWS:

COMMENCE AT THE SOUTHWEST CORNER OF SAID TRACT P-4; THENCE RUN NORTH 89'21'27" EAST, ALONG THE SOUTHERLY LINE OF SAID TRACT P-4, FOR A DISTANCE OF 12.61 FEET THE POINT OF BEGINNING; THENCE RUN NORTH 03'49'20" EAST DEPARTING SAID SOUTHERLY LINE, FOR A DISTANCE OF 56.58 FEET; THENCE RUN NORTH 01'53'43" WEST, FOR A DISTANCE OF 215.67 FEET; THENCE RUN SOUTH 89'09'57" WEST, FOR A DISTANCE OF 11.42 FEET TO A POINT LYING ON THE WESTERLY LINE OF SAID TRACT P-4; THENCE RUN NORTH 00'27'30" WEST ALONG SAID WESTERLY LINE, FOR A DISTANCE OF 23.97 FEET TO THE NORTHWEST CORNER OF SAID TRACT P-4; THENCE RUN NORTH 89"5'58" EAST ALONG THE NORTHERLY LINE OF SAID TRACT P-4, FOR A DISTANCE OF 35.83 FEET; THENCE RUN SOUTH 01'53'43" EAST DEPARTING SAID NORTHERLY LINE, FOR A DISTANCE OF 240.36 FEET; THENCE RUN SOUTH 03'49'20" WEST TO A POINT LYING ON THE SOUTHERLY LINE OF THE AFORESAID TRACT P-4, FOR A DISTANCE OF 55.88 FEET; THENCE RUN SOUTH 89'21'27" WEST ALONG SAID SOUTHERLY LINE, FOR A DISTANCE OF 25.08 FEET TO THE POINT OF BEGINNING.

CONTAINING 7,672 SQUARE FEET OR 0.176 ACRES, MORE OR LESS.

LEGEND:

POC	POINT OF COMMENCEMENT
POB	POINT OF BEGINNING
SEC	SECTION
Q.	CENTER LINE
PB.	PLAT BOOK
PG(S).	PAGE(S)

LINE	LENGTH	BEARING
L1	12.61	N89°21'27"E
L2	56.58'	N03'49'20"E
L3	11.42'	S89°09'57"W
L4	23.97'	N00'27'30"W
L5	35.83'	N89'15'58"E
L6	55.88'	S03'49'20"W
L7	25.08'	589'21'27"W

SHEET 1 OF 2 SEE SHEET 2 OF 2 FOR SKETCH OF DESCRIPTION



16 East Plant Street Vinter Carden, Revida 34787 * (407) 654-5355

SURVEYOR'S NOTES:

THIS SKETCH IS NOT VALID UNLESS SIGNED AND SEALED WITH AN EMBOSSED SURVEYOR'S SEAL.

BEARINGS SHOWN HEREON ARE ASSUMED AND BASED ON SOUTH LINE OF TRACT P-4 OF SECTION 7, TOWNSHIP 24 SOUTH, RANGE 27 EAST, BEING NORTH 89"21"27" FAST. THE LEGAL DESCRIPTION WAS PREPARED WITHOUT BENEFIT OF TITLE.

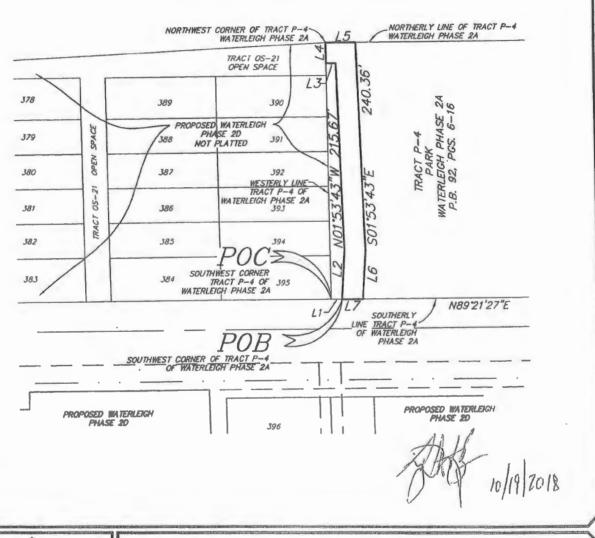
THE RECORDING INFORMATION SHOWN HEREON WAS OBTAINED FROM THE ORANGE COUNTY PUBLIC ACCESS SYSTEM. 4. THE RECORDING INFORMATION SHOWN HEREON WAS OBTAINED FROM THE ORANGE COURS. DELINEATION OF THE LANDS SHOWN HEREON ARE AS PER THE CLIENT'S INSTRUCTIONS.

JOB NO	20140340	CALCULATED BY: SEJ
		DRAWN BY: WB
SCALE:	1" == 100 FEET	CHECKED BY: MR
FIELD BY:	N/A	

FOR THE LICENSED BUSINESS & 6723 BY: JAMES L. BICKMAN P.S.M. # 5633

SHEET

TRACT SW-1 STORMWATER POND WATERLEIGH PHASE 2A P.B. 92. PGS. 6-16





SHEET

PUBLIC DRAINAGE EASEMENT. dwg

L: | Data | 20140340 | Sketches | SK46

Drowing name:

16 East Plant Street Winter Carden, Florido 34787 (407) 654-5355

SURVEYOR'S NOTES:

- THIS SKETCH IS NOT VALID UNLESS SIGNED AND SEALED WITH AN EMBOSSED SURVEYOR'S SEAL.
 BEARINGS SHOWN HEREON ARE ASSUMED AND BASED ON SOUTH LINE OF TRACT P-4 OF
 SECTION 7, TOWNSHIP 24 SOUTH, RANGE 27 EAST, BEING NORTH 80°21'27" EAST.
 THE LEGAL DESCRIPTION WAS PREPARED WITHOUT BENEFIT OF TITLE.
 THE RECORDING INFORMATION SHOWN HEREON WAS OBTAINED FROM THE ORANGE COUNTY PUBLIC ACCESS SYSTEM.

- DELINEATION OF THE LANDS SHOWN HEREON ARE AS PER THE CLIENT'S INSTRUCTIONS.

OB NO	20140340	CALCULATED BY:	SEJ
ATE:	8-20-18	DRAWN BY:	WB
CALE:	1" = 100 FEET	CHECKED BY:	MR
TIELD BY	N/A		

SHEET 2 OF 2 SEE SHEET 1 OF 2 FOR LEGAL DESCRIPTION, LEGEND AND TABLE

LEGAL DESCRIPTION

SHEFT

EASEMENT. dwg

OFFS! TE

SK47

Sketches

Doto

A STRIP OF LAND LYING IN SECTION 7, TOWNSHIP 24 SOUTH, RANGE 27 EAST, ORANGE COUNTY, FLORIDA, DESCRIBED AS FOLLOWS:

COMMENCE AT THE NORTHEAST CORNER OF THE SOUTHEAST QUARTER OF SECTION 7, TOWNSHIP 24 SOUTH, RANGE 27 EAST; THENCE RUN SOUTH 00'44'55" WEST, ALONG THE EAST LINE OF THE SOUTHEAST QUARTER OF SAID SECTION 7, FOR A DISTANCE OF 319.98 FEET; THENCE RUN NORTH 89"15"05" WEST, DEPARTING SAID EAST LINE, FOR A DISTANCE OF 221.05 FEET TO A POINT ON A NON-TANGENT CURVE HAVING A RADIUS OF 25.00 A CHORD BEARING OF NORTH 75'49'53" WEST AND A CHORD DISTANCE OF 32.91 FEET; THENCE RUN NORTHWESTERLY ALONG THE ARC OF SAID CURVE THROUGH A CENTRAL ANGLE OF 8218'56" FOR A DISTANCE OF 35.92 FEET, TO A POINT OF REVERSE CURVATURE OF A CURVE HAVING A RADIUS OF 230.00 FEET, A CHORD BEARING OF SOUTH 76"11"03" WEST AND A CHORD DISTANCE OF 104.83 FEET; THENCE RUN SOUTHWESTERLY ALONG THE ARC OF SAID CURVE THROUGH A CENTRAL ANGLE OF 26"20"48" FOR A DISTANCE OF 105.76 FEET TO A POINT OF TANGENCY; THENCE RUN SOUTH 89'21'27" WEST, FOR A DISTANCE OF 44.91 FEET, TO A POINT OF CURVATURE OF A CURVE CONCAVE SOUTHEASTERLY HAVING A RADIUS OF 25.00 FEET, A CHORD BEARING OF SOUTH 45"03"11" WEST AND A CHORD DISTANCE OF 34.92 FEET; THENCE RUN SOUTHWESTERLY ALONG THE ARC OF SAID CURVE THROUGH A CENTRAL ANGLE OF 88'36'33" FOR A DISTANCE OF 38.66 FEET TO A POINT OF TANGENCY; THENCE RUN SOUTH 00'44'54" WEST, FOR DISTANCE OF 295.69 FEET; THENCE RUN SOUTH 89'21'27" WEST, FOR A DISTANCE OF 228.10 FEET, THENCE RUN NORTH 00'38'33" WEST, FOR DISTANCE OF 39.33 FEET TO THE POINT OF BEGINNING: THENCE RUN SOUTH 89'21'27" WEST, FOR A DISTANCE OF 104.49 FEET; THENCE RUN NORTH 00'00'00" EAST, FOR A DISTANCE OF 20.67 FEET; THENCE RUN NORTH 89'21'27" EAST, FOR A DISTANCE OF 104.26 FEET; THENCE RUN SOUTH 00"38"33" EAST, FOR A DISTANCE OF 20.67 FEET TO THE POINT OF BEGINNING.

CONTAINING 2.158 SQUARE FEET OR 0.049 ACRES, MORE OR LESS.

		CURVE	TABLE		
CURVE	RADIUS	DELTA	LENGTH	CHORD	CHORD BEARING
C1	25.00'	8278'56"	35.92'	32.91'	N75°49'53"W
C2	230.00'	26'20'48"	105.76	104.83'	S76"11'03"W
C3	25.00'	88'36'33"	38.66'	34.92'	S45'03'11"W

	LINE TAE	BLE
LINE	LENGTH	BEARING
L1	44.91'	S89'21'27"W
L2	39.33'	N00°38'33"W
L3	104.49'	S89'21'27"W
L4	20.67'	N00'00'00"E
L5	104.26'	N89°21'27"E
L6	20.67	S00°38'33"E



SHEET 1 OF 2 SEE SHEET 2 OF 2 FOR SKETCH OF DESCRIPTION AND LEGEND



SURVEYOR'S NOTES:

THIS SKETCH IS NOT VALID UNLESS SIGNED AND SEALED WITH AN EMBOSSED SURVEYOR'S SEAL. BEARINGS SHOWN HEREON ARE ASSUMED AND BASED ON EAST LINE OF THE SOUTHEAST QUARTER OF

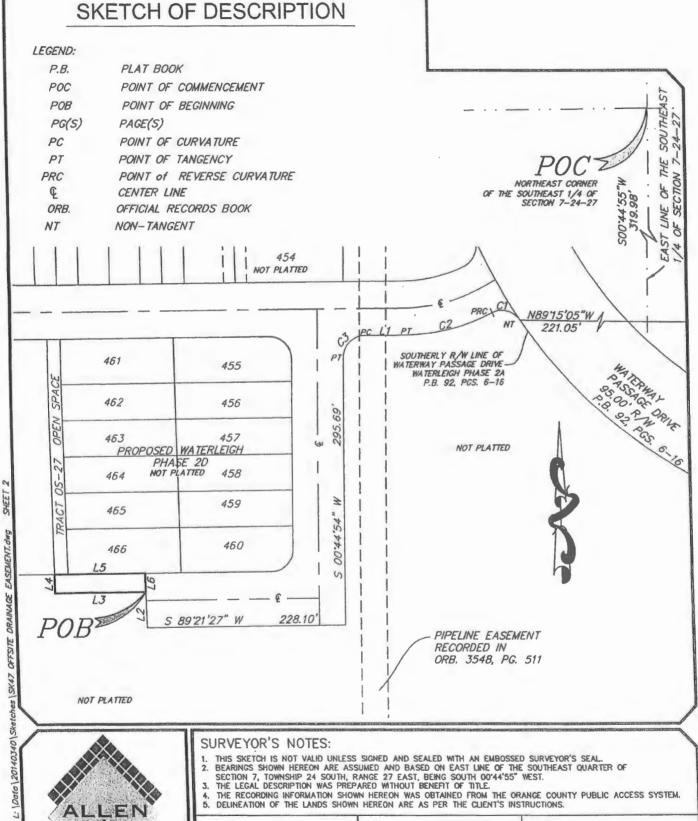
SECTION 7, TOWNSHIP 24 SOUTH, RANGE 27 EAST, BEING SOUTH 00'44'55" WEST.
THE LEGAL DESCRIPTION WAS PREPARED WITHOUT BENEFIT OF TITLE.
THE RECORDING INFORMATION SHOWN HEREON WAS OBTAINED FROM THE ORANGE COUNTY PUBLIC ACCESS SYSTEM.

5. DELINEATION OF THE LANDS SHOWN HEREON ARE AS PER THE CLIENT'S INSTRUCTIONS.

00B NO	20140340	CALCULATED BY:_	SEJ
DATE:	8-20-18	DRAWN BY:	WB
	1" = 100 FEET	CHECKED BY:	
FIELD BY:			10-22-18
1120 011			

FOR THE LICENSED BUSINESS # 6723 BY:

CKMAN P.S.M. # 5633 JAMES L.





JOB NO	20140340	CALCULATED BY: SEJ	
DATE:	8-20-18	DRAWN BY: WB	
SCALE:	1" = 100 FEET	CHECKED BY: MR	
FIELD BY:	N/A		

SHEET 2 OF 2 SEE SHEET 1 OF 2 FOR LEGAL DESCRIPTION AND TABLES

LEGAL DESCRIPTION

A STRIP OF LAND 10.00 FEET IN WIDTH, LYING IN SECTION 7, TOWNSHIP 24 SOUTH, RANGE 27 EAST, ORANGE COUNTY, FLORIDA, DESCRIBED AS FOLLOWS:

COMMENCE AT THE NORTHEAST CORNER OF THE SOUTHEAST QUARTER OF SECTION 7, TOWNSHIP 24 SOUTH, RANGE 27 EAST; THENCE RUN SOUTH 00'44'55" WEST, ALONG THE EAST LINE OF THE SOUTHEAST QUARTER OF SAID SECTION 7, FOR A DISTANCE OF 319.98 FEET; THENCE RUN NORTH 89'15'05" WEST, DEPARTING SAID EAST LINE, FOR A DISTANCE OF 221.05 FEET TO A POINT ON A NON-TANGENT CURVE HAVING A RADIUS OF 25.00 FEET, A CHORD BEARING OF NORTH 75"49"53" WEST AND A CHORD DISTANCE OF 32.91 FEET; THENCE RUN NORTHWESTERLY ALONG THE ARC OF SAID CURVE THROUGH A CENTRAL ANGLE OF 8278'56" FOR A DISTANCE OF 35.92 FEET, TO A POINT OF REVERSE CURVATURE OF A CURVE HAVING A RADIUS OF 230.00 FEET, A CHORD BEARING OF SOUTH 76"11"03" WEST AND A CHORD DISTANCE OF 104.83 FEET; THENCE RUN SOUTHWESTERLY ALONG THE ARC OF SAID CURVE THROUGH A CENTRAL ANGLE OF 26'20'48" FOR A DISTANCE OF 105.76 FEET TO A POINT OF TANGENCY; THENCE RUN SOUTH 89'21'27" WEST, FOR A DISTANCE OF 44.91 FEET, TO A POINT OF CURVATURE OF A CURVE CONCAVE SOUTHEASTERLY HAVING A RADIUS OF 25.00 FEET, A CHORD BEARING OF SOUTH 45"03"11" WEST AND A CHORD DISTANCE OF 34.92 FEET; THENCE RUN SOUTHWESTERLY ALONG THE ARC OF SAID CURVE THROUGH A CENTRAL ANGLE OF 88'36'33" FOR A DISTANCE OF 38.66 FEET TO A POINT OF TANGENCY: THENCE RUN SOUTH 00'44'54" WEST, FOR DISTANCE OF 70.36 FEET TO THE POINT OF BEGINNING; THENCE RUN SOUTH 89"5"06" EAST, FOR A DISTANCE OF 10.00 FEET; THENCE RUN SOUTH 00"44"54" WEST, FOR DISTANCE OF 235.09 FEET; THENCE RUN SOUTH 89"21"27" WEST, FOR A DISTANCE OF 10.00 FEET; THENCE RUN NORTH 00'44'54" EAST, FOR A DISTANCE OF 235.34 FEET TO THE POINT OF BEGINNING.

CONTAINING 2,352 SQUARE FEET OR 0.054 ACRES, MORE OR LESS.

		CURVE TA	BLE		
CURVE	RADIUS	DELTA	LENGTH	CHORD	CHORD BEARING
C1	25.00'	8218'56"	35.92'	32.91'	N75'49'53"W
C2	230.00'	26'20'48"	105.76'	104.83'	S76'11'03"W
C3	25.00'	88'36'33"	38.66'	34.92'	S45'03'11"W

	LINE TA	BLE
LINE	LENGTH	BEARING
L1	44.91'	S89°21'27"W
L2	70.36'	S00'44'54"W
L3	10.00'	S8975'06"E
L4	10.00'	S89'21'27"W

FIELD BY: N/A

SHEET 1 OF 2 SEE SHEET 2 OF 2 FOR SKETCH OF DESCRIPTION



16 East Plant Street Winter Garden, Florida 34787 * (407) 654-5355

SURVEYOR'S NOTES:

- THIS SKETCH IS NOT VALID UNLESS SIGNED AND SEALED WITH AN EMBOSSED SURVEYOR'S SEAL. BEARINGS SHOWN HEREON ARE ASSUMED AND BASED ON EAST LINE OF THE SOUTHEAST QUARTER OF SECTION 7, TOWNSHIP 24 SOUTH, RANGE 27 EAST, BEING SOUTH 00'44'55" WEST. THE LEGAL DESCRIPTION WAS PREPARED WITHOUT BENEFIT OF TITLE.
- THE RECORDING INFORMATION SHOWN HEREON WAS OBTAINED FROM THE ORANGE COUNTY PUBLIC ACCESS SYSTEM. DELINEATION OF THE LANDS SHOWN HEREON ARE AS PER THE CLIENT'S INSTRUCTIONS.

FOR THE LICENSED BUSINESS # 6723 BY: 20140340 CALCULATED BY: MR JOB NO. 10-4-18 WB DATE: DRAWN BY:_ 1" = 100 FEET MR SCALE: CHECKED BY:

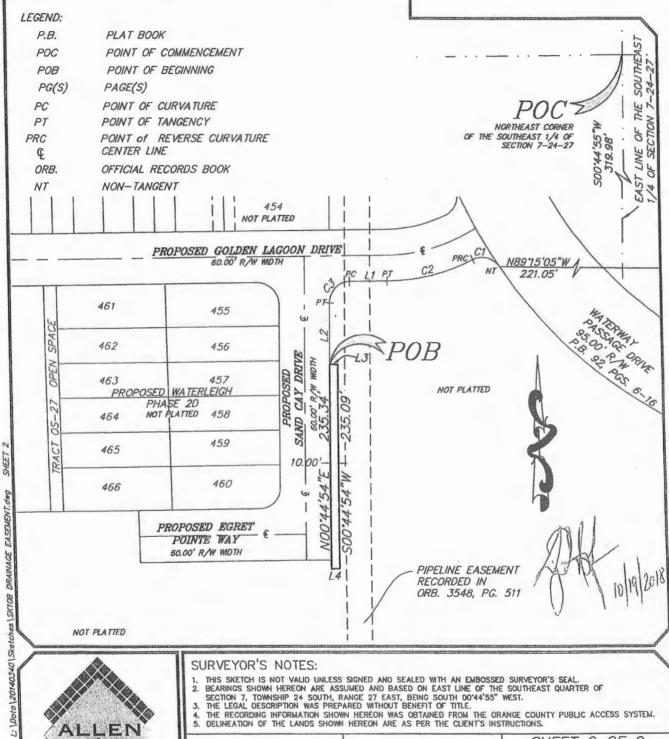
JAMES L. RICKMAN P.S.M. # 5633

L: \Data\20140340\Sketches\SK10B nome:

SHEET

EASEMENT. OWG

DRAINAGE





16 East Plant Street Winter Garden, Florido 34787 * (407) 654-5355

JOB NO	20140340	CALCULATED BY: MR	
DATE:	10-04-18	DRAWN BY: WB	
SCALE:	1" = 100 FEET	CHECKED BY: MR	
FIELD BY	N/A		

SHEET 2 OF 2 SEE SHEET 1 OF 2 FOR LEGAL DESCRIPTION AND TABLES