

### REAL ESTATE MANAGEMENT ITEM 6

DATE:	May 31, 2019					
TO:	Mayor Jerry L. Demings and the					
	Board of County Commissioners					
THROUGH:	Paul Sladek, Manager 2005 Real Estate Management Division					
FROM:	Mary Tiffault, Senior Title Examiner VIX Real Estate Management Division					
CONTACT PERSON:	Paul Sladek, Manager					
<b>DIVISION:</b>	Real Estate Management Phone: (407) 836-7090					
ACTION REQUESTED:	Approval of Utility Easement from PCPT Hamlin, LLC to Orange County and Subordination of Encumbrances to Property Rights to Orange County from U.S. Bank National Association, as Master Trustee, under the Master Indenture, dated October 1, 2018 and authorization to record instruments					
PROJECT:	Hamlin East Proton Therapy Center Permit: B17904371 OCU File #: 94947					
	District 1					
PURPOSE:	To provide for access, construction, operation, and maintenance of utility facilities as a requirement of development.					
ITEMS:	Utility Easement Cost: Donation Size: 300 square feet					
	Subordination of Encumbrances to Property Rights to Orange County					

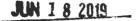
Real Estate Management Division Agenda Item 6 May 31, 2019 Page 2

.

APPROVALS: Real Estate Management Division Utilities Department

**REMARKS:** Grantor to pay all recording fees.

APPROVED BY ORANGE COUNTY BOARD OF COUNTY COMMISSIONERS



### THIS IS A DONATION

Project: Hamlin East Proton Therapy Center Permit: B17904371 OCU File #: 94947

### UTILITY EASEMENT

THIS INDENTURE, Made this <u><u><u>Rani</u></u> day of <u>April</u>, A.D. 20<u>19</u>, between PCPT Hamlin, LLC, a Florida limited liability company, whose address is 1400 Dowell Springs Blvd, Suite 350, Knoxville, TN 37909, GRANTOR, and Orange County, a charter county and political subdivision of the state of Florida, whose address is P.O. Box 1393, Orlando, Florida 32802-1393, GRANTEE.</u>

WITNESSETH, That the GRANTOR, in consideration of the sum of \$1.00 and other valuable considerations, paid by the GRANTEE, the receipt whereof is hereby acknowledged, does hereby give and grant to the GRANTEE and its assigns, an easement for utility purposes, with full authority to enter upon, excavate, construct and maintain, as the GRANTEE and its assigns may deem necessary, water lines, wastewater lines, reclaimed water lines, and any other utility facilities over, under and upon the following described lands situate in Orange County aforesaid, to-wit:

### SEE ATTACHED EXHIBIT "A"

### Property Appraiser's Parcel Identification Number:

#### a portion of

#### 21-23-27-2719-02-001

TO HAVE AND TO HOLD said easement unto said GRANTEE and its assigns forever.

THE GRANTEE herein and its assigns shall have the right to clear and keep clear all trees, undergrowth and other obstructions that may interfere with normal operation or maintenance of the utilities and any facilities placed thereon by the GRANTEE and its assigns, out of and away from the herein granted easement, and the GRANTOR, its successors and assigns, agrees not to build, construct, or create, nor permit others to build, construct, or create any buildings or other structures on the herein granted easement that may interfere with the normal operation or maintenance of the utility facilities installed thereon.

GRANTEE may at any time increase its use of the easement, change the location of pipelines or other facilities within the boundaries of the easement, or modify the size of existing pipelines or other improvements as it may determine in its sole discretion from time to time without paying any additional compensation to GRANTOR or GRANTOR'S heirs, successors, or assigns, provided GRANTEE does not expand its use of the easement beyond the easement boundaries described above.

GRANTEE'S obligation to restore landscaping shall be limited to an obligation to restore to Orange County landscaping standards for Orange County right-of-way and shall not include an obligation to restore to exotic or enhanced landscaping standards.

IN WITNESS WHEREOF, the GRANTOR has caused these presents to be executed in its name.

Signed, sealed and delivered in the presence of:

ustine Eldridge Witness Printed Name

Aiken Charles F.

Printed Name

PCPT Hamlin, LLC, a Florida limited liability company

BY:

Carl Koella III, President


(Corporate Seal)

(Signature of **TWO** witnesses required by Florida law)

STATE OF Tennessee COUNTY OF Knox

The foregoing instrument was acknowledged before me this \_ 2212 of \_ Apu 20 19, by Carl Koella III, as President of PCPT Hamlin, LLC, a Florida limited liability company, on behalf of the corporation. He **I** is personally known to me or **I** has produced

na\_\_\_\_\_as identification.



This instrument prepared by: Mary Tiffault, a staff employee in the course of duty with the Real Estate Management Division of Orange County, Florida

Signature

Miller

Printed Notary Name

Notary Public in and for the county and state aforesaid.

My commission expires: D6.04 · 2022

S:\Forms & Master Docs\Project Document Files\1\_Mise. Documents\11\Iamlin East Proton Therapy Utility Easement 6/22/18LM/rev 07/10/18mat/REV0411/2019/rev04/19/2019

# LEGAL DESCRIPTION & SKETCH OF DESCRIPTION

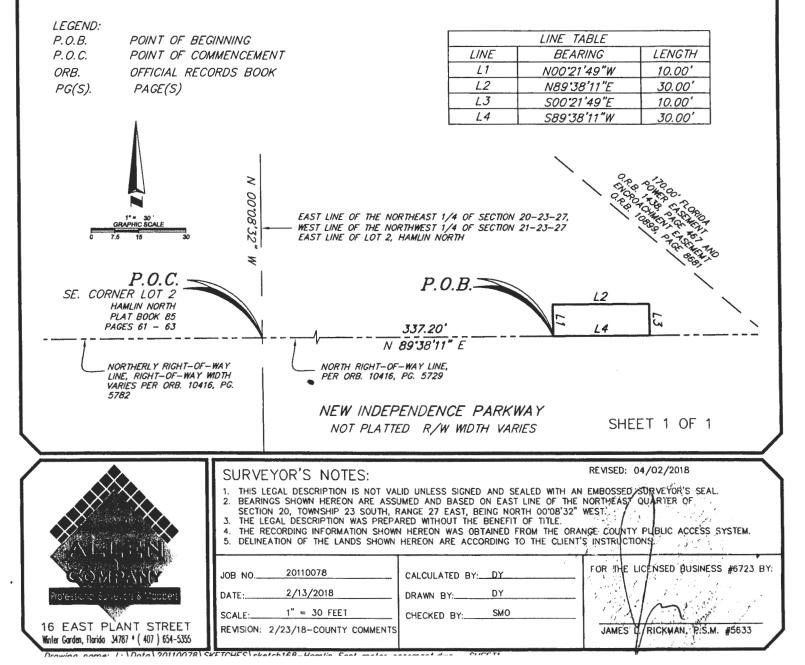
## THIS IS NOT A SURVEY EXHIBIT "A"

10'X30' UTILITY EASEMENT BUILDING DEPARTMENT PERMIT NUMBER: B17904371 PROJECT NAME: HAMLIN EAST PROTON THERAPY CENTER

A TRACT OF LAND LYING IN SECTION 21, TOWNSHIP 23 SOUTH, RANGE 27 EAST, DESCRIBED AS FOLLOWS:

COMMENCE AT THE SOUTHEAST CORNER OF LOT 2, HAMLIN NORTH, ACCORDING TO THE PLAT THEREOF AS RECORDED IN PLAT BOOK 85, PAGES 61 THROUGH 63 OF THE PUBLIC RECORDS OF ORANGE COUNTY, FLORIDA, FOR A POINT OF REFERENCE; THENCE RUN NORTH 89'38'11" EAST, ALONG THE NORTH RIGHT-OF-WAY LINE OF NEW INDEPENDENCE PARKWAY, ACCORDING TO OFFICIAL RECORDS BOOK 10416, PAGE 5729 OF SAID PUBLIC RECORDS, 337.20 FEET TO THE POINT OF BEGINNING; THENCE DEPARTING SAID NORTH RIGHT-OF-WAY LINE, RUN NORTH 00'21'49" WEST, 10.00 FEET; THENCE RUN NORTH 89'38'11" EAST, 30.00 FEET; THENCE RUN SOUTH 00'21'49" EAST, 10.00 FEET TO A POINT ON SAID NORTH RIGHT-OF-WAY LINE OF NEW INDEPENDENCE PARKWAY; THENCE RUN SOUTH 89'38'11" WEST, ALONG SAID NORTH RIGHT-OF-WAY LINE, 30.00 FEET TO THE POINT OF BEGINNING.

THE ABOVE DESCRIBED TRACT OF LAND LIES IN ORANGE COUNTY, FLORIDA AND CONTAINS 300 SQUARE FEET, 0.007 ACRES MORE OR LESS.



JUN 1 8 2019

Project: Hamlin East Proton Therapy Center Permit: B17904371 OCU File #: 94947

### SUBORDINATION OF ENCUMBRANCES TO PROPERTY RIGHTS TO ORANGE COUNTY

KNOW ALL MEN BY THESE PRESENTS: That Whereas, it is proposed by Orange County, a charter county and political subdivision of the state of Florida, whose address is P.O. Box 1393, Orlando, Florida 32802-1393, to locate, construct, maintain, and/or improve a utility project in Orange County, Florida; and,

WHEREAS, A portion of the lands involved and necessary to said project is subject to the below encumbrances held by the undersigned; and,

WHEREAS, On behalf of Orange County, a request has been made for the undersigned to subordinate said encumbrances to the property rights of Orange County in and to the portion of the premises hereinafter described.

NOW, THEREFORE, WITNESSETH: That for and in consideration of the premises and One Dollar and other good and valuable considerations paid, receipt of which is hereby acknowledged, the undersigned subordinates said encumbrances as they have been or as may be modified and amended from time to the property rights of Orange County to locate, construct, maintain, and/or improve said project over, through, upon, and/or across the following described lands, being a portion of the encumbered premises in Orange County, Florida, to-wit:

### SEE ATTACHED EXHIBIT "A"

Encumbrances:

FROM: U.S. Bank National Association, as Master Trustee
Mortgage, Assignment of Leases and Rents, Fixture Filing and Security Agreement
filed November 7, 2018,
Recorded as Document No. 20180652830
Mortgage, Assignment of Leases and Rents, Fixture Filing and Security Agreement
filed November 7, 2018,
Recorded as Document No. 20180652831
Financing Statement, filed November 7, 2018, as
Recording Document No. 20180652832
All in the Public Records of Orange County, Florida

Project: Hamlin East Proton Therapy Center Permit: B17904371 OCU File #: 94947

PROVIDED ALWAYS, NEVERTHELESS, and it is expressly understood and agreed that this instrument subordinates said encumbrances insofar as same affects the rights and privileges of Orange County, in its use of the land specifically above described for utility purposes only, and that nothing herein contained shall in any way affect, alter, impair, minimize, or diminish the effect of said encumbrances or the remedies at law or in equity for recovering thereon, or against the parties charged thereby, the full amount of all sums secured by and/or due under the same. It is further understood and agreed that in the event said above described premises are abandoned by Orange County and cease to be used for utility purposes that in such event the subordination of said encumbrances shall become of the same status with reference to such abandoned portion as if the subordination had never been made.

IN WITNESS	WHEREOF, the	said	holder	of	said	encumbrances	has	duly	executed	this
instrument this joth	day of May			A.I	D. 20	19.				
					-					

Signed, sealed, and delivered

in the presence of:

Witness Jane E. Por

Printed Name

PAULA St Printed Name

STATE OF Florida COUNTY OF Dava

U.S. Bank National Association, as Master Trustee, under the Master Indenture, dated October 1, 2018

inted Mame

The foregoing instrument was acknowledged before me this 10th of May 2019, by Shery Lear, as Vice President of US Bank National Association, Master Trustee under the Master Indenture, dated October 1, 2018, on behalf of said Trust. He/She Dis personally known to me or  $\Box$  has produced as identification.

Notary Spielha MCKLEVEY Notary Public - State of Florida Commission # GG 219889 My Comm. Expires May 20, 2022

This instrument prepared by: Mary Tiffault, a staff employee in the course of duty with the **Real Estate Management Division** of Orange County, Florida

Jatasha McKlenuz Notary Signature Latasha McKlevey

Printed Notary Name

Notary Public in and for the county and state aforesaid.

My commission expires: May 30,2072

S:/Forms & Master Docs/Master Legal DOCS/Master Legal Documents/Subordinations/CORP - Multiple Fneumbranees doc rev. 12.7.17jk 2/28/18bi/04/12/2019mat

# LEGAL DESCRIPTION & SKETCH OF DESCRIPTION

THIS IS NOT A SURVEY

### EXHIBIT "A"

10'X30' UTILITY EASEMENT BUILDING DEPARTMENT PERMIT NUMBER: B17904371 PROJECT NAME: HAMLIN EAST PROTON THERAPY CENTER

A TRACT OF LAND LYING IN SECTION 21, TOWNSHIP 23 SOUTH, RANGE 27 EAST, DESCRIBED AS FOLLOWS:

COMMENCE AT THE SOUTHEAST CORNER OF LOT 2, HAMLIN NORTH, ACCORDING TO THE PLAT THEREOF AS RECORDED IN PLAT BOOK 85, PAGES 61 THROUGH 63 OF THE PUBLIC RECORDS OF ORANGE COUNTY, FLORIDA, FOR A POINT OF REFERENCE; THENCE RUN NORTH 89'38'11" EAST, ALONG THE NORTH RIGHT-OF-WAY LINE OF NEW INDEPENDENCE PARKWAY, ACCORDING TO OFFICIAL RECORDS BOOK 10416, PAGE 5729 OF SAID PUBLIC RECORDS, 337.20 FEET TO THE POINT OF BEGINNING; THENCE DEPARTING SAID NORTH RIGHT-OF-WAY LINE, RUN NORTH 00'21'49" WEST, 10.00 FEET; THENCE RUN NORTH 89'38'11" EAST, 30.00 FEET; THENCE RUN SOUTH 00'21'49" EAST, 10.00 FEET TO A POINT ON SAID NORTH RIGHT-OF-WAY LINE OF NEW INDEPENDENCE PARKWAY; THENCE RUN SOUTH 89'38'11" WEST, ALONG SAID NORTH RIGHT-OF-WAY LINE, 30.00 FEET TO THE POINT OF BEGINNING.

THE ABOVE DESCRIBED TRACT OF LAND LIES IN ORANGE COUNTY, FLORIDA AND CONTAINS 300 SQUARE FEET, 0.007 ACRES MORE OR LESS.

