Interoffice Memorandum

AGENDA ITEM



June 10, 2019

TO: Mayor Jerry L. Demings

-AND-

Board of County Commissioners

FROM: Jon V. Weiss, P.E., Chairman

Roadway Agreement Committee

SUBJECT: July 2, 2019 – Consent Item

Transportation Impact Fee Agreement for The Registry on Grass Lake

Avalon Road/C.R. 545 (Related to LUP-18-12-417)

The Roadway Agreement Committee has reviewed a Transportation Impact Fee Agreement ("Agreement") by and between 18 Avalon Road, LLC ("Owner"), and Orange County for the dedication of right-of-way for Avalon Road/ C.R. 545. Within 120 days of the effective date of this Agreement, 18 Avalon Road, LLC shall convey 0.313 acres of right-of-way by general warranty deed. The Agreement provides for \$345,000 per acre for the conveyance of right-of-way. For the dedication of 0.313 acres of right-of-way for Avalon Road/C.R. 545 the Owner will receive a total of \$107,985 in transportation impact fee credits.

The Roadway Agreement Committee approved the Transportation Impact Fee Agreement on May 1, 2019. The Specific Project Expenditure Report and Relationship Disclosure Forms are on file with the Transportation Planning Division.

ACTION REQUESTED: Approval and execution of Transportation Impact Fee
Agreement for The Registry on Grass Lake Avalon

Road/C.R. 545 by and between 18 Avalon Road, LLC, and Orange County for the conveyance of 0.313 acres of right of way for \$107,985 in Transportation Impact Fee Credits.

District 1

BCC Mtg. Date: July 2, 2019

Prepared by and after recording return to: Robert Reese P.O. Box 478 Winter Park, FL 32790

Tax Parcel I.D. No 31-24-27-0000-00-020

TRANSPORTATION IMPACT FEE AGREEMENT

THE REGISTRY ON GRASS LAKE

AVALON ROAD/CR 545

This Transportation Impact Fee Agreement (the "Agreement"), effective as of the latest date of execution (the "Effective Date"), is made and entered into by and between 18 Avalon Road LLC ("Owner"), a Florida limited liability company, whose mailing address is 902 Oakdale Road NE, Atlanta, Georgia 30307, and Orange County, a charter county and political subdivision of the State of Florida ("County"), whose mailing address is c/o Orange County Administrator, Post Office Box 1393, Orlando, Florida 32802-1393.

WITNESSETH:

WHEREAS, Owner is the owner of fee simple title to certain real property, as shown in the project location map identified as Exhibit "A", and as more particularly described on "Exhibit B" (legal description and sketch of description), both of which are attached hereto and incorporated herein by this reference (the "Property"); and

WHEREAS, Owner is developing the Property as a multi-family development (the "Project"); and

WHEREAS, Owner is willing to convey to County certain portions of the Property in return for credits against transportation impact fees to be paid in the future in connection with the Project; and

WHEREAS, the Orange County Engineer has declared Avalon Road/CR 545 to be impact fee eligible; and

WHEREAS, County and Owner desire to set forth certain terms, conditions, and agreements between the parties as to the conveyance of such land to County.

NOW, THEREFORE, for and in consideration of the above premises, the mutual covenants and agreements set forth herein, and other good and valuable consideration, the receipt and sufficiency of which are hereby acknowledged, Owner and County (the "Parties") agree as follows:

Section 1. Recitals. The above recitals are true and correct and are incorporated herein by this reference.

Section 2. Conveyance of Land to County by Owner.

(a) Conveyed Lands. Within one hundred twenty (120) days following the Effective Date, Owner shall convey to County marketable fee title to those lands described in the legal description and sketch of description attached hereto as Exhibit "C" and incorporated by this reference (the "Conveyed Lands").

In the event conveyance does not occur within the aforesaid 120 days, the Manager of the Real Estate Management Division, or a designee, may grant an extension of up to 120 days for the conveyance to take place.

(b) *Procedure*. The conveyance of the Conveyed Lands shall be by plat dedication or general warranty deed, free and clear of all liens and encumbrances, except for easements of record acceptable to County, if any. If by plat dedication, the rest of this paragraph and the following paragraphs (c), (e), and (f) will not apply. Owner shall pay all costs associated with the conveyance of the Conveyed Lands, including all recording fees and documentary stamps related to such

Transportation Impact Fee Agreement, The Registry on Grass Lake 18 Avalon Road LLC, Avalon Road/CR 545, 2019 Page 3 of 13

conveyance. Ad valorem taxes in connection with the conveyance of the Conveyed Lands shall be prorated as of the date of transfer of title and said prorated amount shall be paid by Owner to the Orange County Tax Collector, in escrow, pursuant to Section 196.295, Florida Statutes, unless the conveyance occurs between November 1 and December 31 of the year of conveyance, in which case ad valorem taxes shall be paid in full by Owner for the year of conveyance.

- (c) *Title Policy*. No less than thirty (30) days prior to conveyance of the Conveyed Lands, Owner shall deliver to County, at Owner's sole cost and expense, a commitment to issue an Owner's Policy of Title Insurance naming County as the insured (the "Title Commitment"). The original Owner's Policy of Title Insurance (the "Title Policy") shall be delivered to County within thirty (30) days of the conveyance of the Conveyed Lands.
- (d) Value of Conveyed Lands. The Parties hereby agree that the value of the Conveyed Lands, which has been determined in accordance with Section 23-95, Orange County Code, as may be amended from time to time, and for which Owner shall be entitled to credits against transportation impact fees to be paid in the future in connection with the Project, is \$107,985.00. This total results from an appraised fair market value of \$345,000.00 per acre, or fraction thereof, and a total acreage of .313 acres.
- (e) Environmental Audit. No less than thirty (30) days prior to conveyance, Owner shall submit to County a current (within 6 months of conveyance to County) Phase I environmental audit of the areas encompassed by the Conveyed Lands. The Phase I environmental audit shall be conducted in accordance with the requirements of the All Appropriate Inquiries Final Rule and with the standards set forth in the American Society for Testing and Materials (ASTM) E-1527-13. In the event the Phase I environmental audit presents a matter of concern, as determined by County, then prior to the conveyance, Owner shall submit to County a Phase II environmental

audit. The Phase II environmental audit shall be conducted in accordance with the requirements of the AAIFR and ASTM E-1903-11. If the Phase II environmental audit is performed and reveals the need for remediation to the Conveyed Lands, one of the following events shall occur: (i) Owner shall remediate the Conveyed Lands to County's satisfaction prior to the conveyance; or (ii) Owner and County shall negotiate and enter into a separate agreement whereby Owner shall pay the full cost of remediation; or (iii) County may terminate this Agreement at its option.

(f) Compliance with Section 286.23, Florida Statutes. Owner shall execute and deliver to County the "Disclosure of Beneficial Interests" required pursuant to section 286.23, Florida Statutes.

Section 3. Transportation Impact Fee Credits. Promptly upon County's approval of any Environmental Assessments and Title Commitment required under Section 2, and upon approval and acceptance of the general warranty deed, or in the case of conveyance by plat dedication, County's acceptance of the plat dedication, County shall credit on its books to the account of Owner, for purposes of Article IV of Chapter 23 of the Orange County Code and any successor code provisions (the "Impact Fee Ordinance"), the aforementioned amount of transportation impact fee credits to which Owner is entitled under the Impact Fee Ordinance. Such transportation impact fee credits may only be used in transportation impact fee zone 4. Thereafter, as impact fees become payable from time to time in connection with the Project, and if so instructed by Owner, County shall deduct such amounts payable from Owner's account.

For purposes of the foregoing, County shall make deductions from Owner's account from time to time only upon receipt of written direction from Owner (or from such person or entity to whom Owner expressly may assign this authority, in writing, in the future) to effectuate the particular deduction.

Nothing herein shall prevent Owner from assigning transportation impact fee credits as provided for in Section 23-95(e) of the Orange County Code, as may be amended from time to time.

Section 4. Utilities. This agreement does not address utility requirements. Owner shall coordinate with the Orange County Utilities Director, or a designee, with respect to any utility easements necessary to accommodate appropriately-sized wastewater sewer mains or lines, potable water mains or lines, and/or reclaimed water mains or lines.

Section 5. Notice. Any notice delivered with respect to this Agreement shall be in writing and shall be deemed to be delivered (whether or not actually received) (i) when hand delivered to the person(s) hereinafter designated, or (ii) upon deposit of such notice in the United States mail, postage prepaid, certified mail, return receipt requested, addressed to the person at the address set forth opposite the party's name below, or to such other address or to such other person as the party shall have specified by written notice to the other party delivered in accordance herewith.

As to Owner: 18 Avalon Road LLC

902 Oakdale Rd. NE Atlanta, GA 30307 Attention: Denis Ng

With a copy to: Brossier, Corp.

P.O. Box 478

Winter Park, FL 32790 Attention: Robert Reese

As to County: Orange County Administrator

P.O. Box 1393 201 S. Rosalind Ave Orlando, FL 32802-1393

With a copy to: Orange County Planning, Environmental, and Development Services Department

Manager, Transportation Planning Division Orange County Public Works Complex

4200 S. John Young Parkway Orlando, FL 32839-9205

- Section 6. Covenants Running with the Land. This Agreement shall run with the Property and shall be binding upon and shall inure to the benefit and burden of the heirs, legal representatives, successors, and assigns of the parties and to any person, firm, corporation, or other entity that may become a successor in interest to the Property. Notwithstanding the foregoing, however, the authority under Section 3 to instruct County to make deductions from Owner's transportation impact fee account shall remain with Owner unless expressly assigned in writing to another by Owner.
- **Section 7. Recordation of Agreement.** An executed original of this Agreement shall be recorded, at Owner's expense, in the Public Records of Orange County, Florida within thirty (30) days after the Effective Date.
- **Section 8.** Applicable Law. This Agreement and the provisions contained herein shall be construed, controlled, and interpreted according to the laws of the State of Florida.
- **Section 9. Time is of the Essence.** Time is hereby declared of the essence to the lawful performance of the duties and obligations contained in this Agreement.
- Section 10. Further Documentation. The Parties agree that at any time following a request therefor by the other party, each shall execute and deliver to the other party such further documents and instruments reasonably necessary to confirm and/or effectuate the obligations of either party hereunder and the consummation of the transactions contemplated hereby.
- **Section 11. Limitation of Remedies.** County and Owner expressly agree that the consideration, in part, for each of them entering into this Agreement is the willingness of the other to limit the remedies for all actions arising out of or in connection with this Agreement.
- (a) Limitations on County's remedies. Upon any failure by Owner to perform its obligations under this Agreement, County shall be limited strictly to only the following remedies:

Transportation Impact Fee Agreement, The Registry on Grass Lake 18 Avalon Road LLC, Avalon Road/CR 545, 2019 Page 7 of 13

- (i) action for specific performance or injunction; or
- (ii) the right to set off, against the amount(s) of impact fees to be credited in favor of Owner under this Agreement, (A) any amount(s) due to County from Owner under this Agreement but remaining unpaid and (B) the cost to County of performing any action or actions required to be done under this Agreement by Owner, but which Owner has failed or refused to do when required; or
- (iii) the withholding of development permits and other approvals and permits in connection with the Project and/or the Property; and/or
- (iv) any combination of the foregoing.

In addition to the foregoing, nothing in this Agreement prohibits or estops County from exercising its power of eminent domain with respect to the Conveyed Lands and/or any other portion of the Property as County may lawfully elect.

- (b) Limitations on Owner's remedies. Upon any failure by County to perform its obligations under this Agreement, Owner shall be limited strictly to only the following remedies:
 - (i) action for specific performance; or
 - (ii) action for injunction; or
 - (iii) action for declaratory judgment regarding the rights and obligations of Owner; or
 - (iv) any combination of the foregoing.

Both parties expressly waive their respective rights to sue for damages of any type for breach of, or default under, this Agreement by the other. Both parties expressly agree that each party shall bear the cost of its own attorney and legal fees for any action arising out of or in Transportation Impact Fee Agreement, The Registry on Grass Lake 18 Avalon Road LLC, Avalon Road/CR 545, 2019

Page 8 of 13

connection with this Agreement. Venue for any action initiated under or in connection with this

Agreement shall be in the Circuit Court of the Ninth Judicial Circuit in and for Orange County,

Florida.

Section 12. Amendment. This Agreement may be amended only in writing, formally

executed in the same manner as this Agreement.

Section 13. Counterparts. This Agreement and any amendment(s) may be executed in

up to two counterparts, each of which shall be deemed an original and both of which shall

constitute one and the same instrument.

Section 14. Termination; Effect of Annexation. This Agreement shall remain in effect

so long as the Property remains in unincorporated Orange County, Florida, unless the Parties

terminate it in writing. If any portion of the Property is proposed to be annexed into a neighboring

municipality, and out of the unincorporated areas, County may, in its sole discretion, terminate

this Agreement upon notice to the Owner.

[Signatures appear on following pages]

Transportation Impact Fee Agreement, The Registry on Grass Lake 18 Avalon Road LLC, Avalon Road/CR 545, 2019 Page 9 of 13

IN WITNESS WHEREOF, the Parties have caused this Agreement to be duly executed by their respective duly authorized representatives on the dates set forth below.



ORANGE COUNTY, FLORIDA By: Board of County Commissioners

By: Byrnw. Burks

Jerry L. Demings
Orange County Mayor

Date: 8 Auly 2019

ATTEST: Phil Diamond, CPA, County Comptroller As Clerk of the Board of County Commissioners

By: Alul fruit Deputy Cleri

Printed name: Katie Smitt

	18 AVALON ROAD LLC, a Florida limited liability company
	By: Printed name: Denis Ng
	Title: Manager
	Date: 5/29/19
WITNESSES: Mue Color	
Printed Name: MARING CICHOCKS Printed Name: ROBBLT B. Lease	
STATE OF FLORIDA COUNTY OF ORANGE	2
Avalon Road LLC, a Florida limited liabi described herein and who executed the fore	nowledged before me by Denis Ng, as Manager of 18 lity company, who is known by me to be the person egoing, this 294/day of May, 2019. Sthe is Seval with flower as identification and did/did not
of WITNESS my hand and official sea of May, 2019.	al in the County and State last aforesaid this 34/1 day
STATE OF THE STATE	Notary Public District Name of The Court Form
OUNTY OF	My Commission Expires: ARIL' 28, 2021
COUNTY COUNTY	

Joinder and Consent to Transportation Impact Fee Agreement by and between Orange County, Florida ("Orange County") and 18 Avalon Road LLC, a Florida limited liability company (the "Agreement")

By executing this Joinder and Consent ("Joinder") where indicated below, the undersigned, Brossier, Corp., a Florida corporation, ("Contract Purchaser") as the contract purchaser of the "Property", as such term is defined in the foregoing "Transportation Impact Fee Agreement" (the "Agreement") between 18 Avalon Road LLC, a Florida limited liability company, and Orange County, a charter county and political subdivision of the State of Florida, ("County") to which this Joinder is attached, hereby joins in and consents to the Agreement and the terms and conditions thereof, and the recording of the same against the Property.

Furthermore, in the event that Contract Purchaser acquires the Property prior to the recording of the Agreement, then, following the recording of the Agreement, Contract Purchaser agrees that the rights and privileges of the County set forth in the Agreement shall not be disturbed or impaired, and that the Contract Purchaser shall be bound, and the Property shall be encumbered, by the terms and conditions of the Agreement to the same extent as if Contract Purchaser had entered into the Agreement with County or if the Agreement had been recorded prior to Contract Purchaser acquiring title to the Property.

C 1	Brossier, Corp., a Ployida corporation
Stute Exercises	
Signature of Witness	By: // Dicese/
Steve Escobar	Robert B. Reese
Printed Name of Witness	
Men O.O.	Title: President & CEO
Signature of Witness	Date: M41 27, 2019
MATHOW CICHOCKI	Date: 14 27, 2019
Printed Name of Witness	/
1 111100 1 1011110 02 11 1111000	
STATE OF FLORIDA	
COUNTY OF ORANGE	
4	•
	ged before me by Robert B. Reese as President &
barrain and who avacuted the foregoing th	ation, who is known by me to be the person described
known to me or has produced	as identification and did/did not
take an oath.	as identification and did did not
	and in the County and State last of angerid this 27 day
	eal in the County and State last aforesaid this 31 day
of Way, 2013	
	Terhicia R Barde
COURT CONTRACTOR	Notary Public
PATRICIA R BENDER Notary Public - State of Florida	•
Commission # GG 042784	Print Name: Tationa R Bender
My Comm Expires Oct 27, 2020	
	My Commission Expires: O & an 2020

Transportation Impact Fee Agreement, The Registry on Grass Lake 18 Avalon Road LLC, Avalon Road/CR 545, 2019 Page 11 of 13

Exhibit "A" Project Location Map

[See attached 1 page]

Exhibit "B"

Legal Description and Sketch of Description for Property

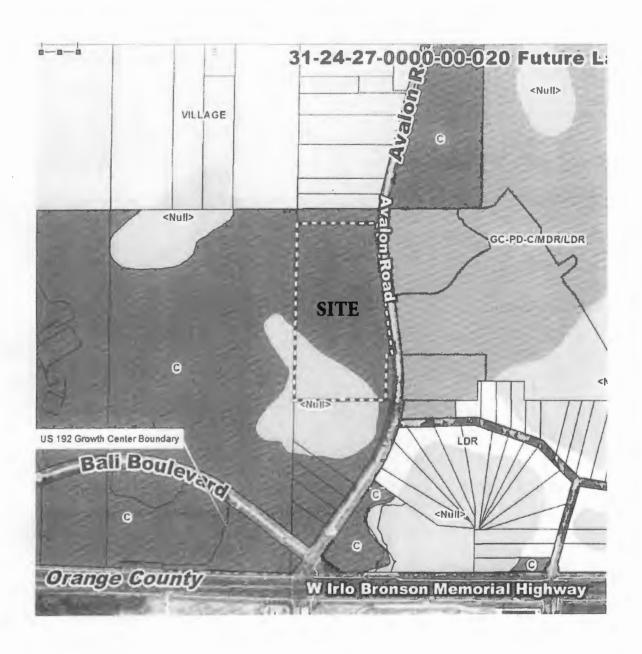
[See attached 2 pages]

Exhibit "C"

Legal Description and Sketch of Description for Conveyed Lands

[See attached 2 pages]

EXHIBIT "A" Project Site Location Parcel ID # 31-24-27-0000-00-020



SKETCH OF DESCRIPTION

EXHIBIT "B"

Page 1 of 2

DESCRIPTION (O.R. BOOK 9855, PAGE 1500)

THE NW 1/4 OF THE SE 1/4, SECTION 31, TOWNSHIP 24 SOUTH, RANGE 27 EAST, ORANGE COUNTY, FLORIDA, LYING WEST OF STATE ROAD NO. S-545, LESS AND EXCEPT: THE NORTH 100.00 FEET AND LESS A STRIP OF LAND IN THE SOUTHEAST CORNER MEASURING 315.00 FEET NORTH AND SOUTH ON THE WEST SIDE, AND THE NORTH LINE MEASURING 47.51 FEET EAST AND WEST, THE SOUTH LINE MEASURING 49.58 FEET EAST AND WEST.

MORE PARTICULARLY DESCRIBED AS FOLLOWS:

THAT PART OF THE SOUTHEAST 1/4 OF SECTION 31, TOWNSHIP 24 SOUTH, RANGE 27 EAST, ORANGE COUNTY, FLORIDA, BEING DESCRIBED AS FOLLOWS:

COMMENCE AT THE NORTHWEST CORNER OF SAID SOUTHEAST 1/4 (CENTER THENCE RUN S00'12'32"W. ALONG THE WEST LINE SOUTHEAST 1/4, 100.00 FEET TO THE SOUTH LINE OF THE NORTH 100.00 FEET OF SAID SOUTHEAST 1/4, AND THE POINT OF BEGINNING; THENCE RUN N89'50'39'E, ALONG SAID SOUTH LINE, 594.44 FEET, TO THE WEST RIGHT OF WAY LINE OF AVALON ROAD (STATE ROAD NO. 545) BEING A NON-TANGENT CURVE CONCAVE EASTERLY; THENCE RUN SOUTHERLY ALONG SAID CURVE AND WEST RIGHT OF WAY LINE, HAVING A CENTRAL ANGLE OF 09°25'38", A RADIUS OF 1178.92 FEET, AN ARC LENGTH OF 193.97 FEET, A CHORD BEARING OF SO3°26'19"E AND A CHORD DISTANCE OF 193.75 FEET; THENCE RUN SO8'09'08"E, ALONG SAID WEST RIGHT OF WAY LINE, 724.35 FEET; THENCE LEAVING SAID WEST RIGHT OF WAY LINE, RUN S89'52'33"W, 47.51 FEET; THENCE RUN S00'29'30"E, 315.00 FEET, TO THE SOUTH LINE OF THE NORTHWEST 1/4 OF SAID SOUTHEAST 1/4; THENCE RUN S89'52'33"W, ALONG SAID SOUTH LINE, 668.44 FEET, TO THE WEST LINE OF SAID SOUTHEAST 1/4; THENCE RUN NOO"12"32"E, 1225.37 FEET TO THE POINT OF BEGINNING.

THE ABOVE DESCRIBED PARCEL OF LAND CONTAINS 18.331 ACRES MORE OR LESS.

SURVEYORS NOTES:

- 1. NOT VALID WITHOUT THE SIGNATURE AND THE ORIGINAL RAISED SEAL OF A FLORIDA LICENSED SURVEYOR AND MAPPER.
- 2. LANDS SHOWN HEREON WERE NOT ABSTRACTED FOR RIGHTS OF WAY, EASEMENTS, OWNERSHIP, OR OTHER INSTRUMENTS OF RECORD, BY THIS FIRM.
- 3. BEARINGS SHOWN HEREON ARE BASED ON THE NORTH LINE OF THE SE 1/4 OF SECTION 31 AS S89'50'39"W (ASSUMED).
- 4. THIS IS NOT A BOUNDARY SURVEY.
- 5. THE DESCRIPTION SHOWN HEREON WAS SUPPLIED BY THE CLIENT, WITH "MORE PARTICULARLY DESCRIBED AS FOLLOWS" WRITTEN BY THE SURVEYOR.

JOB	NUMBER:	18176.004
-----	---------	-----------

SURVEY DATE:	04/18/2019	
FIELD BY:	N/A	
FIELD BOOK:	N/A	
PAGES:	N/A	
FIELD FILE:	N/A	
TILLY TILL.	IVA	

18176-4.DWG

DRAWING FILE:



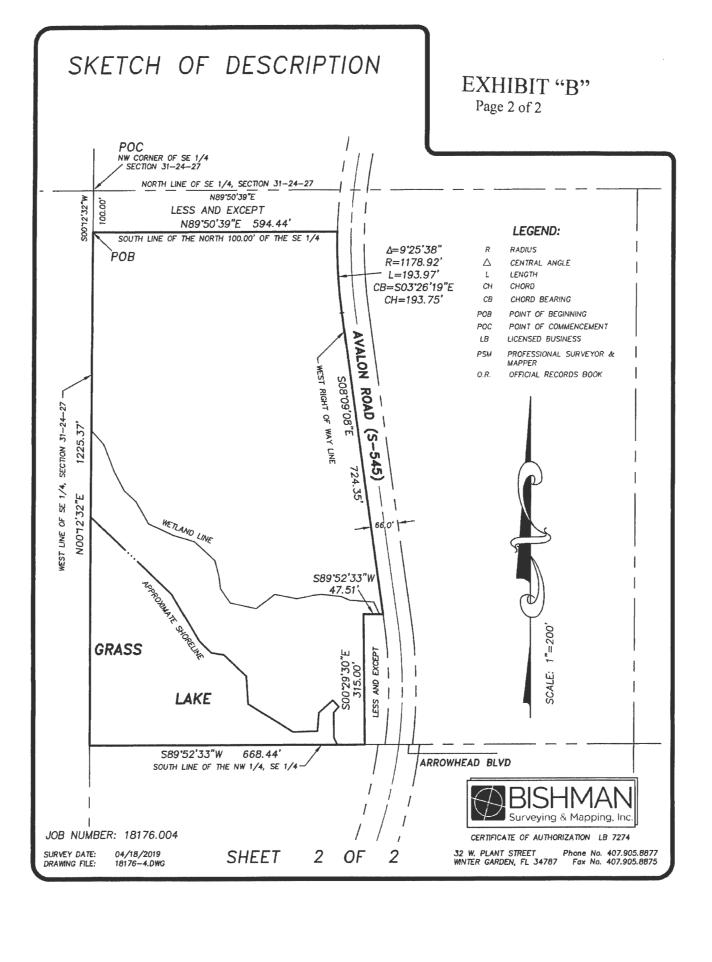
Digitally signed by Donald W. Bishman Date: 2019.04.19 11:39:26 -04'00'

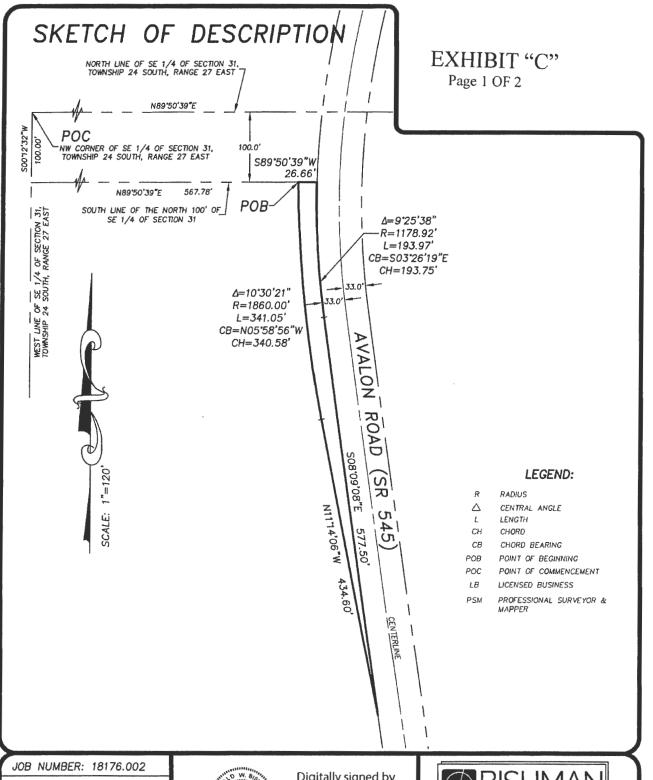
DONALD W. BISHMAN, P.S.M. FLORIDA REGISTRATION NO. 4218



CERTIFICATE OF AUTHORIZATION LB 7274

32 W. PLANT STREET Phone No. 407.905.8877 Fax No. 407.905.8875





	,
03/21/2019	_
N/A	-
N/A	
	N/A

DRAWING FILE: 18176-2.DWG



Digitally signed by Donald W. Bishman Date: 2019.03.25 10:27:53 -04'00'

DONALD W. BISHMAN, P.S.M. FLORIDA REGISTRATION NO. 4218



CERTIFICATE OF AUTHORIZATION LB 7274

32 W. PLANT STREET Phone No. 407.905.8877 WINTER GARDEN, FL 34787 Fax No. 407.905.8875

SKETCH OF DESCRIPTION

EXHIBIT "C"

DESCRIPTION

THAT PART OF THE SOUTHEAST 1/4 OF SECTION 31, TOWNSHIP 24 SOUTH, RANGE 27 EAST, ORANGE COUNTY, FLORIDA, BEING DESCRIBED AS FOLLOWS:

COMMENCE AT THE NORTHWEST CORNER OF SAID SOUTHEAST 1/4 (CENTER SECTION); THENCE RUN SOO'12'32'W, ALONG THE WEST LINE OF SAID SOUTHEAST 1/4, 100.00 FEET TO THE SOUTH LINE OF THE NORTH 100.00 FEET OF SAID SOUTHEAST 1/4; THENCE RUN N89'50'39'E, ALONG SAID SOUTH LINE, 567.78 FEET TO THE POINT OF BEGINNING; THENCE CONTINUE N89'50'39"E, ALONG SAID SOUTH LINE 26.66 FEET, TO THE WEST RIGHT OF WAY LINE OF AVALON ROAD (STATE ROAD NO. 545) BEING A NON—TANGENT CURVE CONCAVE EASTERLY; THENCE RUN SOUTHERLY ALONG SAID CURVE AND WEST RIGHT OF WAY LINE, HAVING A CENTRAL ANGLE OF 09'25'38", A RADIUS OF 1178.92 FEET, AN ARC LENGTH OF 193.97 FEET, A CHORD BEARING OF S03'26'19"E AND A CHORD DISTANCE OF 193.75 FEET; THENCE RUN SO8'09'08"E, ALONG SAID WEST RIGHT OF WAY LINE, 577.50 FEET; THENCE LEAVING SAID RIGHT OF WAY LINE, RUN N11"14'06"W, 434.60 FEET TO A CURVE CONCAVE EASTERLY; THENCE RUN NORTHERLY ALONG SAID CURVE HAVING A CENTRAL ANGLE OF 10'30'21", A RADIUS OF 1860.00 FEET, AN ARC LENGTH OF 341.05 FEET, A CHORD BEARING OF N05'58'56"W AND A CHORD DISTANCE OF 340.58 FEET, TO THE POINT OF BEGINNING.

CONTAINING 0.313 ACRES, MORE OR LESS.

SURVEYORS NOTES:

- 1. NOT VALID WITHOUT THE SIGNATURE AND THE ORIGINAL RAISED SEAL OF A FLORIDA LICENSED SURVEYOR AND MAPPER.
- 2. LANDS SHOWN HEREON WERE NOT ABSTRACTED FOR RIGHTS OF WAY, EASEMENTS, OWNERSHIP, OR OTHER INSTRUMENTS OF RECORD, BY THIS FIRM.
- 3. REVISIONS DO NOT CONSTITUTE A RECERTIFICATION OF THE EXISTING FIELD CONDITIONS OF THIS SURVEY.
- 4. BEARINGS SHOWN HEREON ARE BASED ON THE FOLLOWING: NORTH LINE OF THE SE 1/4, SECTION 31, TOWNSHIP 24 SOUTH, RANGE 27 EAST AS N89'50'39"E (ASSUMED).
- 5. THE DESCRIPTION SHOWN HEREON WAS PREPARED BY THE SURVEYOR.
- 6. THIS IS NOT A BOUNDARY SURVEY.
- 7. THE ELECTRONIC FILE FOR THIS PROJECT IS THE PROPERTY OF BISHMAN SURVEYING AND MAPPING, INC. AND IS NOT THE PROPERTY OF THE CLIENT.



CERTIFICATE OF AUTHORIZATION LB 7274

JOB NUMBER: 18176.002