

Interoffice Memorandum

March 10, 2020

- TO: Mayor Jerry L. Demings -AND-Board of County Commissioners (BCC)
- FROM: Alberto A. Vargas, MArch., Manager, Planning Division
- THROUGH: Jon V. Weiss, P.E., Director Planning, Environmental, and Development Services Department
- SUBJECT: Adoption Public Hearings 2019-2 Session II Continued Small-Scale Development Amendment and Concurrent Rezoning Request

The 2019-2 Session II Continued Small-Scale Development Amendments 2019-2-S-2-2 and 2019-2-S-5-4 and concurrent Rezoning Request RZ-19-10-041 are scheduled for a BCC adoption public hearing on March 10, 2020. These amendments were heard by the Planning and Zoning Commission (PZC)/Local Planning Agency (LPA) at an adoption hearing on October 17, 2019, and was continued to March 10, 2020 at the January 14, 2020, BCC meeting. The applicant for Amendment 2019-2-S-2-2 and the applicant for 2019-2-S-5-4 have requested continuances to the May 5, 2020 BCC meeting.

Any questions concerning this document should be directed to Alberto A. Vargas, MArch, Manager, Planning Division, at (407) 836-5802 or <u>Alberto.Vargas@ocfl.net</u> or Greg Golgowski, AICP, Chief Planner, Comprehensive Planning Section, at (407) 836-5624 or <u>Gregory.Golgowski@ocfl.net</u>.

AAV/sgw

- Enc: 2019-2 Session II Continued Small-Scale Development Amendment BCC Adoption Binder
- c: Christopher R. Testerman, AICP, Assistant County Administrator Joel Prinsell, Deputy County Attorney Erin Hartigan, Assistant County Attorney Whitney Evers, Assistant County Attorney Roberta Alfonso, Assistant County Attorney Gregory Golgowski, AICP, Chief Planner, Planning Division Olan D. Hill, AICP, Assistant Manager, Planning Division Eric P. Raasch, AICP, Planning Administrator, Planning Division Read File

ORANGE COUNTY

PLANNING DIVISION

2019-2 Out-of-Cycle Regular Cycle Staff-Initiated Text Amendments

2010 - 2030 COMPREHENSIVE PLAN

BOARD OF COUNTY COMMISSIONERS

MARCH 10, 2020 ADOPTION PUBLIC HEARING

PREPARED BY: ORANGE COUNTY PLANNING, ENVIRONMENTAL AND DEVELOPMENT SERVICES

PLANNING DIVISION COMPREHENSIVE PLANNING SECTION

2019 SECOND REGULAR CYCLE OUT-OF-CYCLE AMENDMENT

AMENDMENTS TO THE 2010-2030 COMPREHENSIVE PLAN BOARD OF COUNTY COMMISSIONERS ADOPTION BOOK

INTRODUCTION

The 2019-2 Out-of-Cycle Regular Cycle Staff-Initiated Text Amendment (2019-2-C-FLUE-2) that was scheduled to be heard for a Board of County Commissioners (BCC) adoption public hearing on March 10, 2020 will be postponed and rescheduled at a later date; therefore, the Regular Cycle Text Amendment will not be considered.

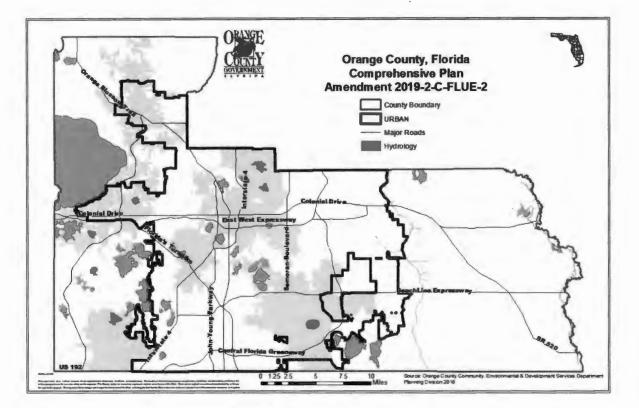
Any questions concerning this document should be directed to Alberto A. Vargas, MArch, Manager, Planning Division, at (407) 836-5802 or <u>Alberto.Vargas@ocfl.net</u> or Greg Golgowski, AICP, Chief Planner, Comprehensive Planning Section, at (407) 836-5624 or <u>Gregory.Golgowski@ocfl.net</u>.

TABLE OF CONTENTS

INTRODUCTION	Tab	1
OUT-OF-CYCLE REGULAR CYCLE AMENDMENTS	Tab	2

Staff Initiated Out-of-Cycle Regular Cycle Text Amendment

			Page
1.	2019-2-C-FLUE-2	Text amendment to the Future Land Use Element relieving the density requirement for certain parcels with the Low Density Residential (LDR) future land use designation	1



The	following meetings/hea	arings have been held for this proposal:	Project/Legal Notice Information	
Report/Public Hearing		Outcome	Title: Amendment 2019-2-C-FLUE-2 (fka 2019-2-B-FLUE-5)	
1	Staff Report	Recommend Transmittal	Division: Planning	
1	LPA Transmittal September 19, 2019	Recommend Transmittal (8-0)		
~	BCC Transmittal October 22, 2019	Transmit (7-0)	Request: Text amendment to Future Land Use Element Policy FLU8.1.1 relieving the density	
~	Agency Comments December 2019	No Comments	requirements for certain parcels with the Low Density Residential (LDR) future land use designation	
~	LPA Adoption January 16, 2020	Recommend Adoption (6-0)		
✓ BCC Adoption February 11, 2020		Continue to March 10, 2020	Revision: FLU8.1.1	
	BCC Adoption March 10, 2020			

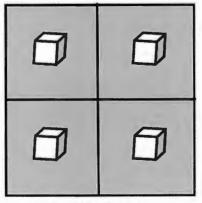
Staff Recommendation

Make a finding of consistency with the Comprehensive Plan, determine that the plan amendment is in compliance, and recommend **ADOPTION** of Amendment 2019-2-C-FLUE-2, revising Future Land Use Element Policy FLU8.1.1.


A. Background

In 1980, Orange County adopted the Growth Management Plan (GMP) along with a Future Land Use Map. As part of the GMP, the County established the Urban Service Area and the Rural Service Area along with future land use designations. The Urban Service Area (USA) is the area of the county in which a full range of urban services either exist or can be expected to be available. The Rural Service Area (RSA) generally contains agricultural and rural residential developments which do not require urban levels of service. These two broad areas contain future land use designations that are reflective of the existing land use and development that is envisioned, including residential, commercial, and industrial areas. Each future land use category establishes maximum densities for residential development and maximum intensities for commercial and industrial development. These established future land use designations and future land use map were ultimately adopted as the Comprehensive Plan in 1991.

The residential future land use designations establish the maximum density along with correlating zoning districts, listed in Future Land Use Element **Policy FLU8.1.1**. The zoning districts regulate (along with permitted uses and development standards) the minimum lot area, lot width, and setbacks for parcels. The Future Land Use designations within the Urban Service Area (USA) range in density from Low Density Residential (LDR) allowing up to four (4) dwelling units per acre to High Density Residential (HDR) allowing up to fifty (50) dwelling units an acre. The density requirements and the minimum lot area/parcel size should correlate. For example, a maximum density of four (4) units an acre would result in minimum lot sizes that range from one acre to 10,890 square feet (0.25 acres). A density maximum of ten (10) dwelling units an acre would result in lot sizes that range from one acre to four thousand three hundred fifty-six square feet (4,356 sq. ft.).¹



Low Density Residential (LDR) 4 dwelling units an acre 10,890 sq. ft. lot



Low Medium Density Residential (LMDR) 10 dwelling units an acre 4,356 sq. ft. lot

The focus of the current Comprehensive Plan amendment is on those parcels within the Urban Service Area that have a Low Density Residential (LDR) future land use designation and, because they cannot meet the minimum density requirements, become inconsistent with the density requirement although they can still meet the minimum standards of the zoning district. This is problematic because there are existing lots located in zoning districts in the Low Density Residential

¹ The smallest lot size permitted by the zoning code is 4,500 sq. ft.

(LDR) future land use designation that allow minimum lot sizes that are less than the density will permit.

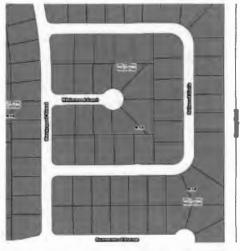
The table below lists the zoning districts that correlate with the Low Density Residential (LDR) future land use designation. The zoning districts with minimum lot area standards meeting the density requirement of Low Density Residential (LDR) are shaded in light grey. The zoning districts with special zoning standards that apply are shaded in dark grey. The remaining parcels are those with minimum lot area requirements that do not correlate with the Low Density Residential (LDR) density. Those that are unshaded are the subject of this amendment.


Zoning	Minimum Lot Area	Minimum Lot Width
R-CE (Country Estate District)	43,560 sq. ft. (1 acre)	130'
R-1AAAA (Residential Urban District)	21,780 sq. ft. (1/2 acre)	110'
R-1AAA (Residential Urban District)	14,520 (1/3 acre)	95′
R-1AA (Single-Family Dwelling)	10,000	100′
R-1A (Single-Family Dwelling)	7,500	75'
R-1 (Single-Family Dwelling)	5,000	50'
R-2 (Residential District)	Single-Family 4,500	45'
	Two Dwelling Units 8,000/9,000 sq. ft.	80'/90'
R-T-1 (Mobile Home Subdivision District)	4,500 sq. ft.	45'
R-T-2 (Mobile Home and Single-Family Dwelling District)	Depends on when lot was platted	Depends on when lot was platted
PD	Special	Special
U-V	Special	Special
R-L-D	Special	Special

Table 1 Zoning Districts that Correlate with Low Density Residential Future Land Use

The illustrations below are examples of two areas that have a future land use designation of Low Density Residential (LDR).

- The map to the left is of a neighborhood where the density and the zoning are consistent and reflect the parcel sizes. This neighborhood was platted in 1973.
- The map to the right is an area where the density and zoning are consistent but have some lots that meet the minimum lot area but do not meet the minimum density requirement, such as those outlined in red. This neighborhood was platted in 1924.





This inconsistency creates a situation where an owner who wishes to revert to the original lot configuration or create lots that are similar in size to others in the immediate area cannot because the existing lot is not large enough for the necessary area to meet the density requirements to quality for a lot split.

Lot Splits

There are instances where two platted lots were previously combined into one parcel and the owner requests to split the parcel into the original configuration of two lots. However, the proposed parcels do not meet the density requirement of the Low Density Residential future land use designation, preventing the applicant from applying for a lot split. The reason for this is the density requirements of the Comprehensive Plan are not eligible for waivers.

The parcels in the illustration below have a Low Density Residential (LDR) Future Land Use and R-1A (Single-Family Dwelling District) zoning. The parcels have a lot width of seventy-five feet (75') and a lot area of seven thousand five hundred square feet (7,500 sq. ft.), meeting the minimum lot width and lot area requirements. However, these existing parcels do not meet the minimum density requirements of the LDR future land use of a quarter acre (10,890 sq. ft.). The parcel outlined in blue consists of two lots that were combined into one. The owner cannot revert to the original lot configuration, which is consistent with the other lots in the block, because the proposal would create lots with an area of 7,500 square feet and that does not meet the minimum density requirement of the Low Density Residential future land use designation of 10,890 square feet (0.25 acre).

						LAR	GO DR		-	-	-
75 12	75 11	75 10	75 9	75	75	75 6	75 5	75 4	75	75	75 183
120 000	34.6 8	4100 B	3000 8	9000 S	3 ORNO	91080 E	04050 R	01010 R	30 000 R	01000 R	14
75	75	75	75	75	75 D	75	75	75	75	75	8
30 30	8	8	8	8	8	8	30	8	30	8	75
8 3 3 8	9.44 B	4.40 E	0160 B		and 8	9 ⁴⁰ 001	9:20 5				102.3
13 75	14 75	15 75	16 75	17 75	18 75	19 75	20 75	21 75	22 75	23 75	53
	N		IERE AV		-	-	10	-			

In this situation, to allow the lot split, a property owner would apply for a Future Land Use Map amendment, requesting to change the future land use from Low Density Residential (LDR) to Low-Medium Density Residential (LMDR) increasing the density from four (4) dwelling units per acre to (10) dwelling units per acre. Future land use designations are intended to apply to an area, not to individual parcels; therefore, such an amendment would likely not be approvable. However, without amending the Future Land Use Map to a designation with a higher density, the parcel cannot be split, even while the parcel meets the minimum standards of the underlying zoning district. This situation runs counter to adopted policy of allowing infill development where it is compatible with adjacent properties.

Location of Parcels

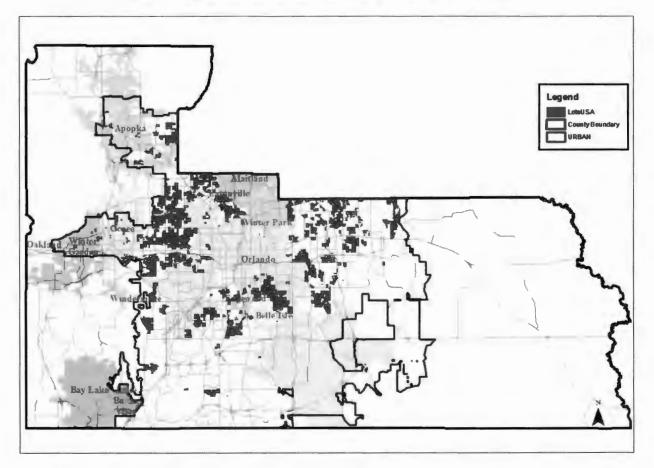
Staff analyzed parcels similar to the example above, to understand the extent of this inconsistency and the location of these parcels. The map below illustrates the location of parcels with R-1A, R-1, R-2, and R-T-1 zoning districts with Low Density Residential (LDR) future land use. The red boundary is the Urban Service Area (USA). The majority of the parcels are located within the USA adjacent to municipalities. The parcels within the USA are the focus of the proposed text amendment.

Within Orange County, there are approximately 134,000 parcels with Low Density Residential (LDR) Future Land Use. Of these, there are 74,600 parcels with R-1A, R-1, R-2, or R-T-1 zoning and Low Density Residential (LDR) future land use. To further refine the data, staff excluded those parcels located within the Rural Service Area and included those within the Urban Service Area with a return of 71,568 parcels.

To aggregate the data, staff extrapolated the lots that are greater than twice the minimum lot area. For example, for the R-1A (Single-Family Dwelling District), the minimum lot area used was 15,000 sq. ft. The reason for doubling the minimum lot area is the existing parcel must exceed the minimum required by twice the requirement to create two parcels that meet the minimum requirement. The result of this caused the return of all lots that exceed double the minimum requirement, including parcels that have not been subject to subdivision. This return also includes parcels that are located outside of the Urban Service Area. Deducting these parcels gave the eligible parcel counts of the fifth column.

Zoning District	Minimum Lot	Total Parcels	Minimum Lot Area	Number of Parcels
	Area		Needed to Split	Eligible to Split
R-1A (Single- Family Dwelling)	7,500 sq. ft.	42,236	15,000 sq. ft.	5,157
R-1 (Single-Family Dwelling)	5,000 sq. ft.	24,160	10,000 sq. ft.	7,522
R-2 (Residential District)	4,500 sq. ft. single-family	5,172	9,000 sq. ft.	1,671
R-T-1 (Mobile Home Subdivision District)	4,500 sq. ft.	0	9,000 sq. ft.	0

Low Density Residential Parcels with R-1A, R-1, R-2 or R-T-1 Zoning



Regulations in Place

Orange County has regulations pertinent to residential development within the Orange County Land Development Code. These include the subdivision regulations in Chapter 34 and the zoning regulations in Chapter 38.

The Orange County Subdivision regulations require a preliminary subdivision plan for the creation of more than four (4) lots or three (3) or more lot splits.

A proposed lot split must meet the minimum requirements of the underlying zoning district, including minimum lot area, lot width, front and side yard setbacks. A proposed lot split cannot create a nonconformity. Staff cannot recommend approval of a lot split for a parcel improved with a residence that cannot meet the setbacks.

B. Summary of Proposed Changes

Staff proposes amending the Comprehensive Plan to exempt single-family and two-family residences with a Low Density Residential future land use and R-1A, R-1, R-2, and R-T-1 zoning located within the Urban Service Area from the density requirement. This would allow lot splits that otherwise meet the zoning district requirements but do not meet the density requirement.

Staff analyzed the existing conditions to understand the extent to which the proposed amendment could affect residential parcels. The majority of the parcels that could be affected by this are allocated within the Urban Service Area in existing platted subdivisions. The proposed amendment would apply only to parcels located within the Urban Service Area that were platted prior to the Comprehensive Plan adoption in 1991. Parcels in the Rural Service Area or in Rural Settlements are not affected by this amendment. These areas, because of their unique nature, deserve additional staff analysis.

C. Policy Amendments

Following are the policy changes proposed by this amendment. The proposed amendments are shown in *underline*/*strikethrough* format. Staff recommends transmittal of the amendments.

FLU8.1.1 (a) The following zoning and future land use correlation shall be used to determine consistency with the Future Land Use Map. Land use compatibility, the location, availability and capacity of services and facilities; market demand and environmental features shall also be used in determining which specific zoning district is most appropriate. Density is restricted to the maximum and minimum allowed by the Future Land Use Map designation regardless of zoning. Density and Floor Area Ratio (FAR) calculation shall be defined as the language specified in Future Land Use Element Policy FLU1.1.2(C). Orange County's **Zoning and Future Land Use Correlation** is referenced herein as follows:

Zoning and Future Land Use Co	orrelation	
FLUM Designation	Density/Intensity	Zoning Districts
Urban Residential	A 9.2 March 19.2 March	
Low Density Residential (LDR)	(0 to 4 du/ac) <u>**</u>	A-1*, A-2*, R-CE* R-1, R-2**, R-1A, R-1AA, R-1AAA, R-1AAAA, R-T-1, R-T-2, R-L-D, PD, U-V

** For parcels located within th	e Urban Service Area a	nd in subdivisions platted prior to July 1
1991, the minimum residential	density shall not apply	to single-family dwellings within the Low
Density Residential (LDR) futur	e land use designation	and which have an existing zoning of R
1A, R-1, R-2, and R-T-1, provide	ed the proposed lot sp	it meets the applicable site and building
requirements of the Orange C	ounty land developm	ent regulations and all other applicable
regulations.		

* * *

1 2 3 4 5 6 7 8 9 10 11 12 13 14 15	ORDINANCE NO. 2020 AN ORDINANCE PERTAINING TO COMPREHENSIVE PLANNING IN ORANGE COUNTY, FLORIDA; AMENDING THE ORANGE COUNTY COMPREHENSIVE PLAN, COMMONLY KNOWN AS THE "2010-2030 COMPREHENSIVE PLAN," AS AMENDED, BY ADOPTING AN AMENDMENT PURSUANT TO SECTION 163.3184(3), FLORIDA STATUTES; AND PROVIDING AN EFFECTIVE DATE. BE IT ORDAINED BY THE BOARD OF COUNTY COMMISS	DRAFT 03-06-20 IONERS OF
16	ORANGE COUNTY:	
17	Section 1. Legislative Findings, Purpose, and Intent.	
18	a. Part II of Chapter 163, Florida Statutes, sets forth procedures and re-	quirements for
19	a local government in the State of Florida to adopt a comprehensive plan and am	endments to a
20	comprehensive plan;	
21	b. Orange County has complied with the applicable procedures and re-	equirements of
22	Part II of Chapter 163, Florida Statutes, for amending Orange County's 2010-2030 C	Comprehensive
23	Plan;	
24	c. On September 19, 2019, the Orange County Local Planning Agency	("LPA") held
25	a public hearing on the transmittal of the proposed amendment to the Comprehe	ensive Plan, as
26	described in this ordinance; and	
27	d. On October 22, 2019, the Orange County Board of County O	Commissioners
28	("Board") held a public hearing on the transmittal of the proposed amen	dment to the
29	Comprehensive Plan, as described in this ordinance; and	

30 e. On December 13, 2019, the Florida Department of Economic Opportunity ("DEO") 31 issued a letter to the County relating to the DEO's review of the proposed amendment to the 32 Comprehensive Plan, as described in this ordinance; and 33 f. On January 16, 2020, the LPA held a public hearing at which it reviewed and made 34 recommendations regarding the adoption of the proposed amendment to the Comprehensive Plan, 35 as described in this ordinance; and 36 On February 11, 2020, the Board opened a public hearing on the adoption of the g. 37 proposed amendment to the Comprehensive Plan, as described in this ordinance, and decided to 38 continue the hearing on the adoption to March 10, 2020. 39 h. On March 10, 2020, the Board held a public hearing on the adoption of the proposed amendment to the Comprehensive Plan, as described in this ordinance, and decided to adopt it. 40 41 Section 2. Authority. This ordinance is adopted in compliance with and pursuant to Part II of Chapter 163, Florida Statutes. 42 43 Section 3. Amendments to the Text of the Future Land Use Element. The Comprehensive Plan is hereby further amended by amending the text of the Future Land Use 44 45 Element to read as follows, with underlines showing new numbers and words, and strike-throughs 46 indicating repealed numbers and words. (Words, numbers, and letters within brackets identify the 47 amendment number and editorial notes, and shall not be codified.) * * * 48 49 [Amendment 2019-2-C-FLUE-2 (fka 2019-2-B-FLUE-5):] 50 The following zoning and future land use correlation shall be used to 51 FLU8.1.1 (a) determine consistency with the Future Land Use Map. Land use 52 53 compatibility, the location, availability and capacity of services and 54 facilities; market demand and environmental features shall also be used in

54facilities; market demand and environmental features shall also be used in55determining which specific zoning district is most appropriate. Density is56restricted to the maximum and minimum allowed by the Future Land Use57Map designation regardless of zoning. Density and Floor Area Ratio (FAR)

58	calcula	tion shall be def	ined a	s the language s	pecified in	Future	Land Use
59	Elemen	nt Policy FLU1.1	.2(C).	Orange County	's Zoning	and Fu	ture Land
60	Use	Correlation	is	referenced	herein	as	follows:
61							

01	Zoning and F	uture Land U.	se Correlation	
	FLUM Design	ation	Density/Intensity	Zoning Districts
	Urban Reside	ntial		
	Low Density (LDR)	Residential	(0 to 4 du/ac) <u>**</u>	A-1*, A-2*, R-CE* R-1, R-2**, R-1A, R-1AA, R-1AAA, R-1AAAA, R-T-1, R-T-2, R-L-D, PD, U-V

	<u>1991, the mini</u> <u>Density Resid</u> 1A, R-1, R-2,	mum residenti ential (LDR) f and R-T-1, pro-	al density shall not apply t uture land use designation ovided the proposed lot sp	and in subdivisions platted prior to July 1, o single-family dwellings within the Low and which have an existing zoning of R- plit meets the applicable site and building ent regulations and all other applicable
	regulations.		***	
62				
63			* * *	
64				
65	Section 4. Effect	ive Dates for	r Ordinance and Am	endment.
66	(a) This ordinance	e shall becom	me effective as provid	led by general law.
67	(b) In accordance	with Section	n 163.3184(3)(c)4., F	lorida Statutes, no plan amendment
68	adopted under this ordinance	becomes e	ffective until 31 days	after the DEO notifies the County
69	that the plan amendment pac	kage is com	plete. However, if a	n amendment is timely challenged,
70	the amendment shall not becc	ome effective	e until the DEO or the	Administration Commission issues
71	a final order determining the	challenged	amendment to be in c	ompliance.
72	(c) No developm	ent orders,	development permits	s, or land uses dependent on this
73	amendment may be issued or	commence	before the amendmer	at has become effective.

74	ADOPTED THIS 10th DAY OF MARCH, 2	2020.
75		
76		ORANGE COUNTY, FLORIDA
77		By: Board of County Commissioners
78		
79		
80		
81		By:
82		Jerry L. Demings
83		Orange County Mayor
84		
85	ATTEST: Phil Diamond, CPA, County Comptroller	r
86	As Clerk to the Board of County Commissioners	
87		
88		
89		
90	By:	
91	Deputy Clerk	
92		
93		

1 2 3 4 5 6 7 8 9 10 11 12 13 14 15	DRAFT 03-06-20 ORDINANCE NO. 2020 AN ORDINANCE PERTAINING TO COMPREHENSIVE PLANNING IN ORANGE COUNTY, FLORIDA; AMENDING THE ORANGE COUNTY COMPREHENSIVE PLAN, COMMONLY KNOWN AS THE "2010-2030 COMPREHENSIVE PLAN," AS AMENDED, BY ADOPTING AN AMENDMENT PURSUANT TO SECTION 163.3184(3), FLORIDA STATUTES; AND PROVIDING AN EFFECTIVE DATE. BE IT ORDAINED BY THE BOARD OF COUNTY COMMISSIONERS OF
16	ORANGE COUNTY:
17	Section 1. Legislative Findings, Purpose, and Intent.
18	a. Part II of Chapter 163, Florida Statutes, sets forth procedures and requirements for
19	a local government in the State of Florida to adopt a comprehensive plan and amendments to a
20	comprehensive plan;
21	b. Orange County has complied with the applicable procedures and requirements of
22	Part II of Chapter 163, Florida Statutes, for amending Orange County's 2010-2030 Comprehensive
23	Plan;
24	c. On September 19, 2019, the Orange County Local Planning Agency ("LPA") held
25	a public hearing on the transmittal of the proposed amendment to the Comprehensive Plan, as
26	described in this ordinance; and
27	d. On October 22, 2019, the Orange County Board of County Commissioners
28	("Board") held a public hearing on the transmittal of the proposed amendment to the
29	Comprehensive Plan, as described in this ordinance; and

30	e. On December 13, 2019, the Florida Department of Economic Opportunity ("DEO")				
31	issued a letter to the County relating to the DEO's review of the proposed amendment to the				
32	Comprehensive Plan, as described in this ordinance; and				
33	f. On January 16, 2020, the LPA held a public hearing at which it reviewed and made				
34	recommendations regarding the adoption of the proposed amendment to the Comprehensive Plan,				
35	as described in this ordinance; and				
36	g. On February 11, 2020, the Board opened a public hearing on the adoption of the				
37	proposed amendment to the Comprehensive Plan, as described in this ordinance, and decided to				
38	continue the hearing on the adoption to March 10, 2020.				
39	h. On March 10, 2020, the Board held a public hearing on the adoption of the proposed				
40	amendment to the Comprehensive Plan, as described in this ordinance, and decided to adopt it.				
41	Section 2. Authority. This ordinance is adopted in compliance with and pursuant to				
42	Part II of Chapter 163, Florida Statutes.				
43	Section 3. Amendments to the Text of the Future Land Use Element. The				
44	Comprehensive Plan is hereby further amended by amending the text of the Future Land Use				
45	Element to read as follows, with underlines showing new numbers and words, and strike-throughs				
46	indicating repealed numbers and words. (Words, numbers, and letters within brackets identify the				
47	amendment number and editorial notes, and shall not be codified.)				
48	* * *				
49	[Amendment 2019-2-C-FLUE-2 (fka 2019-2-B-FLUE-5):]				
50 51 52 53 54 55 56 57	FLU8.1.1 (a) The following zoning and future land use correlation shall be used to determine consistency with the Future Land Use Map. Land use compatibility, the location, availability and capacity of services and facilities; market demand and environmental features shall also be used in determining which specific zoning district is most appropriate. Density is restricted to the maximum and minimum allowed by the Future Land Use Map designation regardless of zoning. Density and Floor Area Ratio (FAR)				

58	calculat	ion shall be def	ined as	s the language s	specified in	Future	Land Use
59	Elemen	t Policy FLU1.1	.2(C).	Orange County	's Zoning	and Fu	ture Land
60	Use	Correlation	is	referenced	herein	as	follows:
61						_	

	/	Zoning and Future Land Us	e Correlation					
		FLUM Designation	Density/Intensity	Zoning Districts				
		Low Density Residential (LDR)	(0 to 4 du/ac) <u>**</u>	A-1*, A-2*, R-CE* R-1, R-2**, R-1A, R-1AA, R-1AAA, R-1AAAA, R-T-1, R-T-2, R-L-D, PD, U-V				
		*** ** For parcels located within the Urban Service Area and in subdivisions platted prior to July 1991, the minimum residential density shall not apply to single-family dwellings within the Lo Density Residential (LDR) future land use designation and which have an existing zoning of 1A, R-1, R-2, and R-T-1, provided the proposed lot split meets the applicable site and buildir requirements of the Orange County land development regulations and all other applicable requirements.						
	regulations.							
			* * *					
,	Section	n 4. Effective Dates for	Ordinance and Ame	endment.				
	(a)	This ordinance shall becom	ne effective as provid	led by general law.				
	(b)	In accordance with Section	n 163.3184(3)(c)4., Fl	lorida Statutes, no plan amendment				
ado	pted under	this ordinance becomes ef	fective until 31 days	after the DEO notifies the County				
that	t the plan a	amendment package is comp	plete. However, if an	n amendment is timely challenged,				
.1	amendmer	nt shall not become effective	until the DEO or the	Administration Commission issues				
the								
	nal order d	etermining the challenged a	mendment to be in co	ompliance.				
	nal order d (c)	0 0		ompliance. s, or land uses dependent on this				

74	ADOPTED THIS 10th DAY OF MARCH,	2020.
75		
76 77		ORANGE COUNTY, FLORIDA By: Board of County Commissioners
78		By. Board of County Commissioners
79		
80		
81		By: Jerry L. Demings
82		Jerry L. Demings
83		Orange County Mayor
84		
85	ATTEST: Phil Diamond, CPA, County Comptrolle	r
86	As Clerk to the Board of County Commissioners	
87		
88		
89		
90	By:	
91	Deputy Clerk	
92		
93		