#### ACCEPTED FOR FILING BY THE BOARD OF COUNTY COMMISSIONERS AT ITS MEETING ON



BCC Mtg. Date: March 10, 2020

401 South Park Avenue • Winter Park, Florida 32789

407-599-3234 • 407-599-3436 fax cityofwinterpark.org

January 30, 2020

VIA CERTIFIED MAIL

Orange County Board of County Commissioners 201 S Rosalind Ave., 5th Floor Orlando, Florida 32801

RE: Notice of Intent to Annex Property – Section 171.044(6), Fla. Stat.

Portions of Bennett Avenue and Lewis Drive and Orange County Tax Parcel Identification #s: 01-22-29-3712-15-010, 01-22-29-3712-16-072, 01-22-29-3712-16-091,

and 01-22-29-3712-16-070

Dear Board of County Commissioners:

In accordance with Section 171.044(6), Florida Statutes, this correspondence shall serve as the City of Winter Park's notice to the Orange County Board of County Commissioners of the City of Winter Park's intent to voluntarily annex those certain lands owned by the Winter Park Redevelopment Agency, Ltd., Benjamin Partners, Ltd., and GreenHouse Partnership, Ltd. generally described as approximately 1.22 +/- acres of land located having Orange County Tax Parcel Identification Numbers: 01-22-29-3712-15-010, 01-22-29-3712-16-072, 01-22-29-3712-16-092, 01-22-29-3712-16-091, and 01-22-29-3712-16-070. The City of Winter Park's intent is also to annex portions of the rights of way of Lewis Drive and Bennett Avenues (approximately 0.84 acres) that has been deannexed by the City of Maitland. A draft of the proposed annexation Ordinance along with a legal description and map of the areas subject to the proposed annexation is enclosed for your information.

The intended 1<sup>st</sup> reading of the annexation Ordinance is during the City of Winter Park City Commission meeting on Monday, February 10, 2020 followed by the intended 2<sup>nd</sup> reading, public hearing and adoption at the City of Winter Park City Commission meeting on Monday, February 24, 2020.

Sincerely,

Randy Knight City Manager

City Mariager

Enclosure:

cc: Chris Testerman, Assistant County Administrator

Received by: Clerk of BCC February 17, 2020 np c: Deputy County Administrator Chris Testerman Community, Environmental & Development Services Director Jon Weiss Planning Division Manager Alberto Vargas Planner I Nicolas Thalmueller ACCEPTED FOR FILING BY THE BOARD OF COUNTY COMMISSIONERS AT ITS MEETING ON

BCC Mtg. Date: March 10, 2020

OR	DIN	A	N	CE	

AN ORDINANCE OF THE CITY OF WINTER PARK, FLORIDA, PROVIDING FOR THE ANNEXATION OF APPROXIMATELY 2.06 +/-ACRES OF REAL PROPERTY GENERALLY LOCATED SOUTH OF MONROE AVENUE, NORTH OF ELVIN AVENUE, EAST OF BENNETT AVENUE AND WEST OF ORLANDO AVENUE, AND HAVING ORANGE COUNTY TAX PARCEL IDENTIFICATION NUMBERS 01-22-29-3712-15-010, 01-22-29-3712-16-072, 01-22-29-3712-16-070, 01-22-29-3712-16-092 AND 01-22-29-3712-16-091 AND CERTAIN PORTIONS OF THE LEWIS DRIVE AND BENNETT AVENUE PUBLIC RIGHTS-OF-WAY AS MORE SPECIFICALLY DESCRIBED HEREIN INTO THE MUNICIPAL BOUNDARIES OF THE CITY OF WINTER PARK; REDEFINING THE CITY BOUNDARIES TO GIVE THE CITY OF WINTER PARK JURISDICTION OVER SAID PROPERTY: PROVIDING **FOR** SEVERABILITY; PROVIDING FOR AN EFFECTIVE DATE.

WHEREAS, Benjamin Partners, Ltd., Greenhouse Partnership, Ltd., and Winter Park Redevelopment Agency Ltd. (hereinafter collectively the "Owners") own five (5) parcels identified by Orange County Tax Parcel ID Numbers: 01-22-29-3712-15-010, 01-22-29-3712-16-072, 01-22-29-3712-16-092, 01-22-29-3712-16-091, and 01-22-29-3712-16-070 (approximately 1.22 acres), such properties being legally described in Exhibit A, attached hereto and incorporated herein by this reference ("Subject Property"); and

WHEREAS, the Owners are petitioning the City of Winter Park for the voluntary annexation of the Subject Property as well as certain portions (approximately .84 acres) of the Lewis Drive and Bennett Avenue public rights-of-way ("Rights-of-Way") adjacent to the Subject Properties, such Rights-of-Way also being described in Exhibit A attached hereto and incorporated herein by this reference; and

**WHEREAS**, the Subject Property and Rights-of-Way are being contracted (or de-annexed) from the city limits of the City of Maitland and the effective date of this annexation Ordinance will be after the effective date of the City of Maitland's contraction of the Subject Property and Rights-of-Way; and

WHEREAS, the City of Winter Park has determined that the Subject Property and Rights-of-Way is reasonably compact and contiguous to the municipal limits of the City of Winter Park, that annexation of the Subject Property and Rights-of-Way will not result in the creation of an enclave and that the Subject Property's and Rights-of-Way's annexation meets the prerequisites and standards set forth in Section 171.044, Fla. Stat., for voluntary annexation into the City of Winter Park; and

**WHEREAS**, the City of Winter Park has provided adequate notice required by general law for the annexation of the Subject Property and Rights-of-Way and has conducted the required public hearing prior to the adoption of this Ordinance.

## NOW, THEREFORE, BE IT ENACTED BY THE CITY OF WINTER PARK, FLORIDA:

**SECTION 1**: Recitals. The above "Whereas" clauses are true and correct and constitute legislative findings of the City of Winter Park City Commission and are incorporated herein by this reference.

**SECTION 2**: *Property Annexed.* That, after conducting a public hearing and having found that the Owners' petition for voluntary annexation of the Subject Property and Rights-of-Way meets the prerequisites and standards for annexation under general law, the Subject Property and Rights-of-Way legally defined in Exhibit "A" and graphically shown on the map attached hereto as Exhibit "B" are hereby annexed into the municipal boundaries of the City of Winter Park.

**SECTION 3**: *Effect of Annexation.* That the City of Winter Park, shall have all of the power, authority, and jurisdiction over and within the Subject Property and Rights-of-Way as described in Section 2 hereof, and the inhabitants thereof, and property therein, as it does and have over its present corporate limits and laws, ordinances, and resolutions of said City shall apply and shall have equal force and effect as if all territory had been part of said City at the time of the passage of such laws, ordinances, and resolutions.

**SECTION 4**: Apportionment of Debts and Taxes. Pursuant to § 171.061, Fla. Stat., the area annexed to the City shall be subject to all taxes and debts of the City upon the effective date of annexation. However, the annexed area shall not be subject to municipal ad valorem taxation for the current year if the effective date of the annexation falls after the City levies such tax.

**SECTION 5:** Instructions to Clerk. Within seven (7) days following the adoption of this Ordinance, the City Clerk or her designee is directed to file a copy of this Ordinance with the clerk of the circuit court and the chief administrative officer of Orange County as required by § 171.044(3), Fla. Stat.

**SECTION 6**: Severability. Should any portion of this Ordinance be held invalid, then such portions as are not declared invalid shall remain in full force and effect.

**SECTION 7**: Effective Date. This Ordinance shall become effective after its adoption upon the later of: (i) the date this Ordinance is adopted at its second reading, and (ii) the effective date of the contraction of the Subject Property and Rights-of-Way from the City of Maitland city limits.

FIRST READING AND PUBLIC HEARING:	February 10	, 2020
SECOND READING AND PUBLIC HEARING:	February 24	, 2020

City of Winter Park, Florida.	, 2020, by the City Commission of the
	APPROVED:
ATTEST:	Steve Leary, Mayor
Rene Cranis, City Clerk	

#### **EXHIBIT "A"**

#### LEGAL DESCRIPTION

#### SUBJECT PROPERTY

LOTS 1, 2, 15 & 16, BLOCK O AND LOTS 7, 8, 9 & 10, BLOCK P AND A PORTION OF VACATED LOREN AVENUE, HOME ACRES, ACCORDING TO THE PLAT THEREOF, AS RECORDED IN PLAT BOOK "M", PAGE 97, OF THE PUBLIC RECORDS OF ORANGE COUNTY, FLORIDA.

### **Having Orange County Tax Parcel Identification numbers:**

Address	Parcel ID	Size
1315 Loren Ave	01-22-29-3712-15-010	.57 acre
322 Monroe Ave	01-22-29-3712-16-072	.20 acre
312 Monroe Ave	01-22-29-3712-16-070	.15 acre
308 Monroe Ave	01-22-29-3712-16-092	.15 acre
304 Monroe Ave	01-22-29-3712-16-091	.15 acre

#### **RIGHTS-OF-WAY**

#### **Bennett Avenue**

A PORTION OF BENNET AVENUE, AS LOCATED IN THE NORTHWEST 1/4 OF THE NORTHEAST 1/4 OF SECTION 1, TOWNSHIP 22 SOUTH, RANGE 29 EAST, ORANGE COUNTY, FLORIDA.

#### **Lewis Drive**

A PORTION OF LEWIS DRIVE, HOME ACRES, ACCORDING TO THE PLAT THEREOF, AS RECORDED IN PLAT BOOK "M", PAGE 97, OF THE PUBLIC RECORDS OF ORANGE COUNTY, FLORIDA.

Those portions of Bennett Drive and Lewis Drive being annexed are further described herein

# SKETCH OF DESCRIPTION (THIS IS NOT A SURVEY)

#### **DESCRIPTION:**

A PORTION OF LEWIS DRIVE, HOME ACRES, ACCORDING TO THE PLAT THEREOF, AS RECORDED IN PLAT BOOK "M", PAGE 97, OF THE PUBLIC RECORDS OF ORANGE COUNTY, FLORIDA, BEING MORE PARTICULARLY DESCRIBED AS FOLLOWS:

COMMENCE AT THE NORTHEAST CORNER OF THE NORTHWEST % OF SECTION 1, TOWNSHIP 22 SOUTH, RANGE 29 EAST, ORANGE COUNTY, FLORIDA; THENCE SOUTH 00'59'56" WEST, ALONG THE EAST LINE OF SAID NORTHWEST %, FOR A DISTANCE OF 30.02 FEET; THENCE DEPARTING SAID EAST LINE, NORTH 89'59'35" EAST, A DISTANCE OF 571.72 FEET TO THE INTERSECTION OF THE SOUTH RIGHT OF WAY LINE OF MONROE AVENUE AND THE WEST RIGHT-OF-WAY LINE OF LEWIS DRIVE AND THE POINT OF BEGINNING; THENCE NORTH 88'59'35" EAST, ALONG SAID SOUTH RIGHT-OF-WAY LINE OF MONROE AVENUE, FOR A DISTANCE OF 70.01 FEET TO THE INTERSECTION OF THE EAST RIGHT-OF-WAY LINE, FOR A DISTANCE OF 451.45 FEET; THENCE NORTH 88'54'39" WEST FOR A DISTANCE OF 70.00 FEET TO A POINT ON SAID WEST RIGHT-OF-WAY OF LEWIS DRIVE; THENCE NORTH 00'05'33" EAST, ALONG SAID WEST RIGHT-OF-WAY OF LEWIS DRIVE; THENCE NORTH 00'05'33" EAST, ALONG SAID WEST RIGHT-OF-WAY LINE, FOR A DISTANCE OF 450.11 FEET TO THE POINT OF BEGINNING.

SAID LANDS LYING IN SECTION 01, TOWNSHIP 22 SOUTH, RANGE 29 EAST, ORANGE COUNTY, FLORIDA, CONTAINING 0.72 ACRES, MORE OR LESS.

#### SURVEYOR'S NOTES:

- 1. The lands as shown hereon lie within Section 01, Township 22 S, Range 29 E., Orange County, Florida.
- 2. This is not a survey.
- Bearings shown hereon are assumed relative to the South right—of—way line of Monroe Avenue, sold bearing being N89'59'35"E per plat.

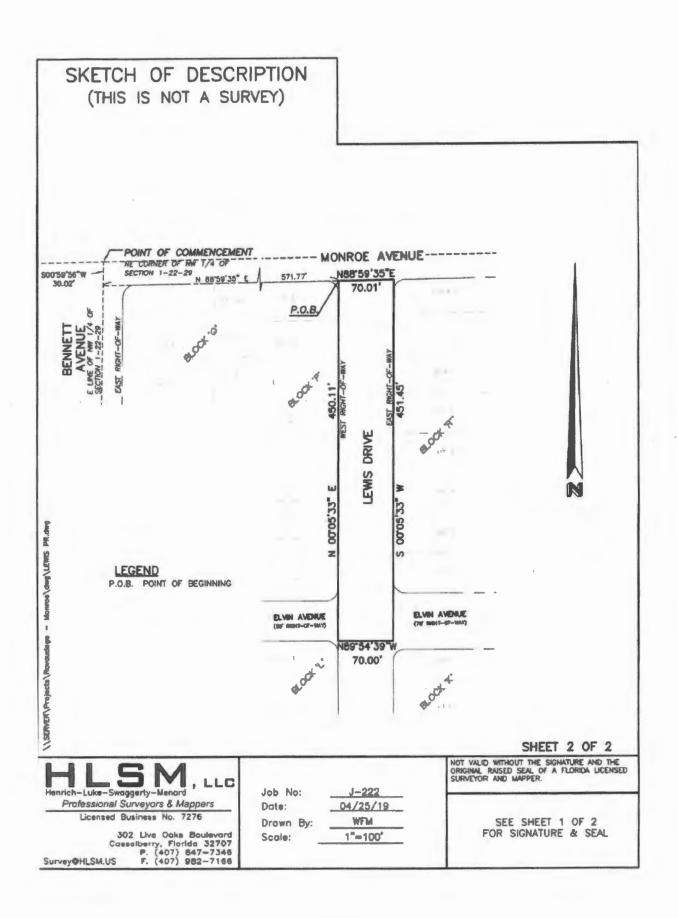
SHEET 1 OF 2

HLSM, LLC				
Professional	Surveyor	88	Марр	ers
Licensed	Business	No.	7276	

302 Live Ooks Boulevard Casselberry, Florida 32707 P. (407) 647-7346 Survey@HLSM.US F. (407) 982-7166 Job No: J-222
Date: 04/25/19
Drawn By WFM
Scaler 1"=100

NOT VALID WITHOUT THE SIGNATURE AND THE ORIGINAL RAISED SEAL OF A FLORICA LICENSED SURVEYOR AND MAPPER.

William F. Menord
Professional Surveyor & Mapper
Florida Registration \$5625

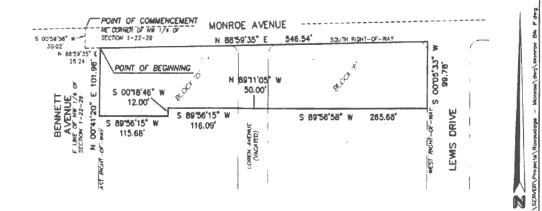


#### DESCRIPTION

LOTS 1, 2, 15 & 16, BLOCK O AND LOTS 7, 8, 9 & 10, BLOCK P AND A PORTION OF VACATED LOREN AVENUE, HOME ACRES, ACCORDING TO THE PLAT THEREOF, AS RECORDED IN PLAT BOOK "M", PAGE 97, OF THE PUBLIC RECORDS OF ORANGE COUNTY, FLORIDA, BEING MORE PARTICULARLY DESCRIBED AS FOLLOWS:

COMMENCE AT THE NORTHEAST CORNER OF THE NORTHWEST % OF SECTION 1, TOWNSHIP 22 SOUTH, RANGE 29 EAST, ORANGE COUNTY, FLORIDA; THENCE SOUTH 00°59'56' WEST, ALONG THE EAST LINE OF SAID NORTHWEST %, FOR A DISTANCE OF 30.02 FEET: THENCE DEPARTING SAID EAST LINE, NORTH 89°59'35' EAST, A DISTANCE OF 25.24 FEET TO THE INTERSECTION OF THE SOUTH RIGHT OF WAY LINE OF MONROE AVENUE AND THE EAST RIGHT—OF—WAY LINE OF BEGINNING; THENCE NORTH 88°59'35' EAST, ALONG THE SOUTH RIGHT—OF—WAY LINE OF MONROE AVENUE, FOR A DISTANCE OF BEGINNING; THENCE NORTH 88°59'35' EAST, ALONG THE SOUTH DOTOS'33' WEST, ALONG SAID WEST RIGHT—OF—WAY LINE, FOR A DISTANCE OF 99.78 FEET TO THE SOUTHEAST CORNER OF LOT 10, BLOCK P; THENCE SOUTH 89°56'58' WEST ALONG THE SOUTH LINE LOT 10 & LOT 7, BLOCK P, FOR A DISTANCE OF 265.68 FEET TO THE SOUTHWEST CORNER OF LOT 7, BLOCK P, THENCE NORTH 89°11'05" WEST, FOR A DISTANCE OF 50.00 FEET TO THE SOUTHWEST CORNER OF LOT 15, BLOCK D, THENCE SOUTH BOT'S'56'15" WEST ALONG THE SOUTH LOT 5, FOR A DISTANCE OF 116.09 FEET TO THE SOUTHWEST CORNER OF SAID LOT 15: THENCE SOUTH O'18'46" WEST ALONG THE SOUTH LINE OF SAID LOT 2, FOR A DISTANCE OF 115.08 FEET TO THE SOUTHEAST CORNER OF SAID LOT 2: THENCE SOUTH BOT'S'56'15" WEST ALONG THE SOUTH LINE OF SAID LOT 2, FOR A DISTANCE OF 115.68 FEET TO THE SOUTHEAST CORNER OF SAID LOT 2: THENCE SOUTH BOT'S'56'15" WEST ALONG THE SOUTH LINE OF SAID LOT 2, FOR A DISTANCE OF 115.68 FEET TO THE SOUTHEAST CORNER OF SAID LOT 2; THENCE SOUTH BOT THE FAST RIGHT—OF—WAY LINE OF BERNETT AVENUE; THENCE NORTH OO'41'20' EAST ALONG SAID LOT 2, SAID POINT ALSO BEING A POINT ON THE EAST RIGHT—OF—WAY LINE OF BERNETT AVENUE; THENCE NORTH OO'41'20' EAST ALONG SAID LOT S. FREET TO THE POINT OF BEGINNING.

SAID LANDS LYING IN SECTION 01, TOWNSHIP 22 SOUTH, RANGE 29 EAST, ORANGE COUNTY, FLORIDA, CONTAINING 1.22 ACRES, MORE OR LESS.



#### SURVEYOR'S NOTES:

DESCRIPTION

SURVEY)

OF DE

 $\overline{S}$ 

(THIS

SKETCH

1. The lands as shown hereon lie within Section 01, Township 22 S., Range 29 E., Oronge County, Fiorida 2. This is not a survey

3 Bearings shown hereon are assumed relative to the South right—af—way line of Monroe Avenue, said bearing being N89'59'35"E per plot HLLSM, LLC
Professional Surveyors & Mappers
Licensed Business No 7276

302 Use Oaks Boulevard
Casselberry, Florido 32707
P (407) 847-7346
Survey@rtLSM.US F. (407) 882-7186

NOT VALID WITHOUT THE SIGNATURE AND THE ORIGINAL RAISED SEAL OF A FLORIDA LICENSED SURVEYOR AND MAPPER.

William F. Henard Professional Surveyor & Mapper Florida Registration #5625

# SKETCH OF DESCRIPTION (THIS IS NOT A SURVEY)

#### **DESCRIPTION:**

A PORTION OF BENNET AVENUE, AS LOCATED IN THE NORTHWEST '/4 OF THE NORTHEAST 1/4 OF SECTION 1, TOWNSHIP 22 SOUTH, RANGE 29 EAST, DRANGE COUNTY, FLORIDA, BEING MORE PARTICULARLY DESCRIBED AS FOLLOWS.

COMMENCE AT THE NORTHWEST CORNER OF THE NORTHWEST 1/4 OF THE NORTHEAST 1/4 OF SECTION 1, TOWNSHIP 22 SOUTH, RANGE 29 EAST; THENCE 500'59'56"W ALONG THE WEST LINE OF THE NORTHWEST 1/4 OF THE NORTHWEST 1/4 OF SAID SECTION 1, A DISTANCE OF 2'.81 FEET TO THE POINT OF BEGINNING; THENCE 572'43'23"E, A DISTANCE OF 26.28 FEET TO A POINT ON THE EAST RIGHT OF WAY LINE OF BENNETT AVENUE; THENCE 500'41'20"W, ALONG 5AJD EAST RIGHT OF WAY, A DISTANCE OF 101.62 FEET; THENCE, DEPARTING SAID EAST RIGHT OF WAY, N89'54'39"W, A DISTANCE OF 46.29 FEET TO A POINT ON THE WEST RIGHT OF WAY LINE OF BENNETT AVENUE; THENCE N00'47"09"E, A DISTANCE OF '15.83 FEET; THENCE DEPARTING SAID WEST RIGHT OF WAY LINE 572'43'23"E, A DISTANCE OF 21.82 FEET TO THE POINT OF BEGINNING

SAID LANDS CONTAINING APPROXIMATELY 0.12 ACRES (5,023 SQUARE FEET) MORE OR LESS

#### SURVEYOR'S NOTES:

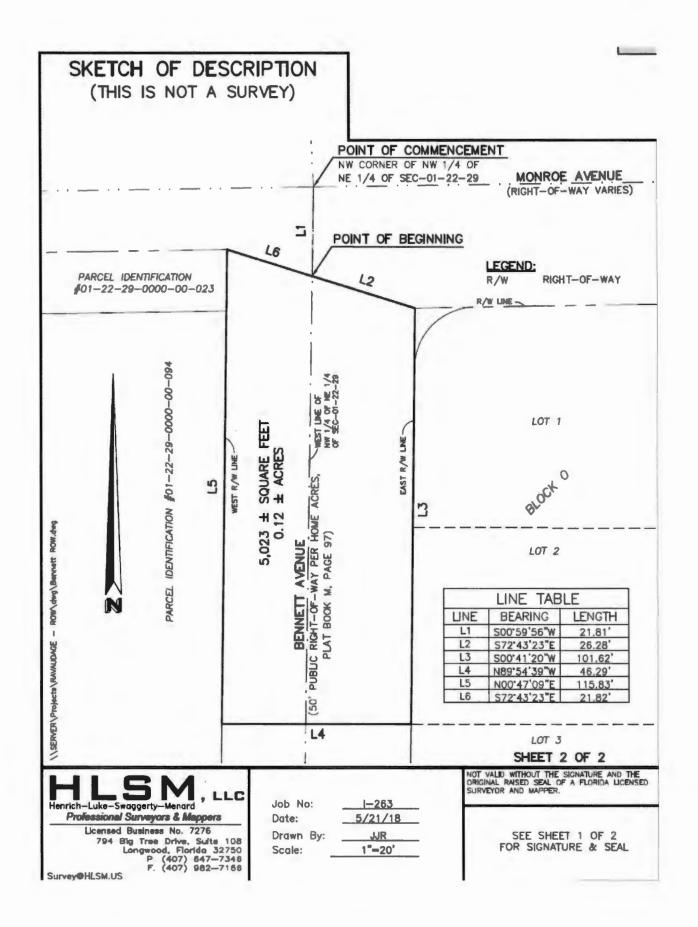
- ROW\dwg\Bennett ROW.dwg

\\SERVER\Pro\_ects\RAVAUDAGE

- 1. THE LANDS AS SHOWN HEREON LIE WITHIN SECTION 01, TOWNSHIP 22 S., RANGE 29 E., ORANGE COUNTY, FLORIDA.
- 2. THIS IS NOT A SURVEY
- 3. BEARINGS SHOWN HEREON ARE ASSUMED RELATIVE TO THE WEST LINE OF THE NW 1/4 OF THE NE 1/4 OF SECTION 1, TOWNSHIP 22 SOUTH, RANGE 29 EAST; SAID BEARING BEING S00'59'56"W (ASSLMED).

SHEET 1 OF 2

HLSM , LLC	Job No: I—263	ORIGINAL RAISED SEAL OF A FLORIDA LICENSED SURVEYOR AND MAPPER.
Professional Surveyors & Mappers  Licensed Business No. 7276 794 Big Tree Drive, Suite 108 Longwood, Floridd 32750 P. (407) 647—7346 F. (407) 982—7166  Survey@HLSM.US	Date: 5/2*/18  Drawr By: JUR	William F. Menard Professional Surveyor & Mapper Florida Registration #5625



## **EXHIBIT "B"**



### NOTICE OF ANNEXATION

CITY OF WINTER PARK
PUBLIC NOTICE

# TO CONSIDER THE ANNEXATION OF 1315 LOREN AVENUE AND 322/312/308 & 304 MONROE AVENUE, and PORTIONS OF BENNETT AVENUE AND LEWIS DRIVE

NOTICE is hereby given that public hearings will be held by the Winter Park City Commission on Monday, February 10, 2020 at 3:30 p.m. and on Monday, February 24, 2020 at 3:30 pm in the Winter Park City Hall, Commission Chambers at 401 S. Park Avenue, Winter Park, Florida, to consider the following:

#### **ORDINANCE NO. 3165-20**

AN ORDINANCE OF THE CITY OF WINTER PARK, FLORIDA, PROVIDING FOR THE ANNEXATION OF APPROXIMATELY 2.06 +/- ACRES OF REAL PROPERTY GENERALLY LOCATED SOUTH OF MONROE AVENUE, NORTH OF ELVIN AVENUE, EAST OF BENNETT AVENUE AND WEST OF ORLANDO AVENUE, AND HAVING ORANGE COUNTY TAX PARCEL IDENTIFICATION NUMBERS 01-22-29-3712-15-010, 01-22-29-3712-16-072, 01-22-29-3712-16-070, 01-22-29-3712-16-092 AND 01-22-29-3712-16-091 AND CERTAIN PORTIONS OF THE LEWIS DRIVE AND BENNETT AVENUE PUBLIC RIGHTS-OF-WAY AS MORE SPECIFICALLY DESCRIBED HEREIN INTO THE MUNICIPAL BOUNDARIES OF THE CITY OF WINTER PARK; REDEFINING THE CITY BOUNDARIES TO GIVE THE CITY OF WINTER PARK JURISDICTION OVER SAID PROPERTY; PROVIDING FOR SEVERABILITY; PROVIDING FOR AN EFFECTIVE DATE.



The complete legal description as well as a complete copy of this proposed Ordinance No. 3165-20 may be obtained and inspected at the office of the City Clerk at 401 S. Park Avenue, Winter Park, Florida during regular business hours.

All interested parties are invited to attend and be heard. Additional information is available in the City Clerk's office so that citizens may acquaint themselves with each issue and receive answers to any questions they may have prior to the meeting.

NOTE: If a person decides to appeal any decision made by the Commission with respect to any matter considered at such meeting or hearing, he/she will need a record of the proceedings, and that, for such purpose, he/she may need to ensure that a verbatim record of the proceedings is made, which record includes the testimony and evidence upon which the appeal is to be based (F.S. 286.0105)

Persons with disabilities needing assistance to participate in any of these proceedings should contact the City Clerk's Office (407-599-3277) at least 48 hours in advance of the meeting.

Rene Cranis, City Clerk

Publish: Sunday, February 9, 2020 and Sunday, February 16, 2020, Orlando Sentinel