#### **Board of County Commissioners**

### Public Hearings

March 24, 2020



### Zellwood Station PD / Riviera Hills Preliminary Subdivision Plan

Case: PSP-18-08-275

**Project Name:** Zellwood Station PD / Riviera Hills PSP

**Applicant:** Christopher Wrenn, D.R. Horton, Inc.

District: 2

Acreage: 71.68 gross acres

**Location:** Generally south of West Ponkan Road and west of Plymouth

**Sorrento Road** 

Request: To subdivide 71.68 acres in order to construct 277 single-

family residential dwelling units.



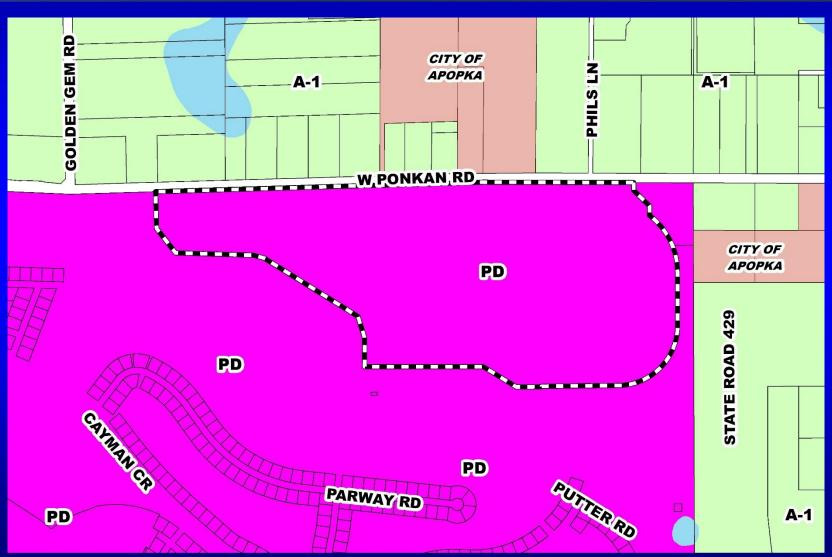
### Zellwood Station PD / Riviera Hills Preliminary Subdivision Plan

**Future Land Use Map** 



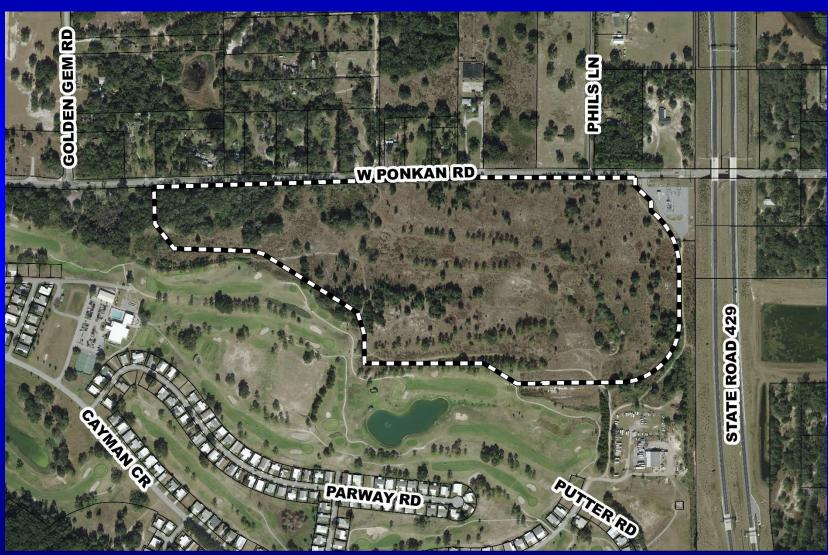


# Zellwood Station PD / Riviera Hills Preliminary Subdivision Plan Zoning Map






# Zellwood Station PD / Riviera Hills Preliminary Subdivision Plan Aerial Map





### Zellwood Station PD / Riviera Hills Preliminary Subdivision Plan

**Overall Preliminary Subdivision Plan** 





#### **Action Requested**

Make a finding of consistency with the Comprehensive Plan and approve the Zellwood Station PD / Riviera Hills PSP dated "Received January 22, 2020", subject to the conditions listed under the DRC Recommendation in the Staff Report.

District 2



### Spring Grove – Jaffers PD / Phase 3 Parcel W-16 & a portion of Parcel W-17 Preliminary Subdivision Plan

Case: PSP-18-11-384

**Project Name:** Spring Grove – Jaffers PD / Phase 3 Parcel W-16 & a portion

of Parcel W-17 PSP

**Applicant:** Eric Warren, Poulos & Bennett, LLC

District: 1

Acreage: 65.98 gross acres

Location: Generally located south of Flemings Road and west of

**Avalon Road** 

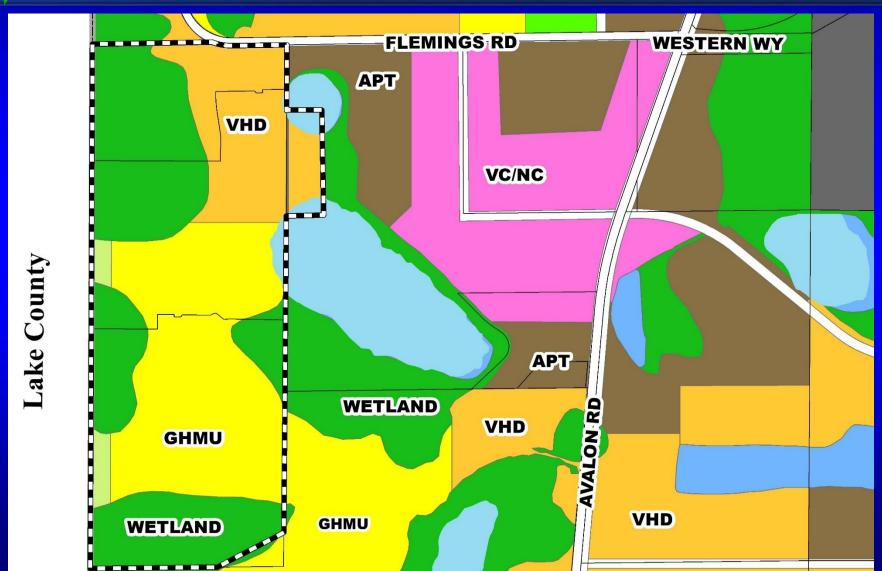
Request: To subdivide 65.98 acres in order to construct 169 single-

family residential dwelling units and Park Tracts P-3 and

P-4.

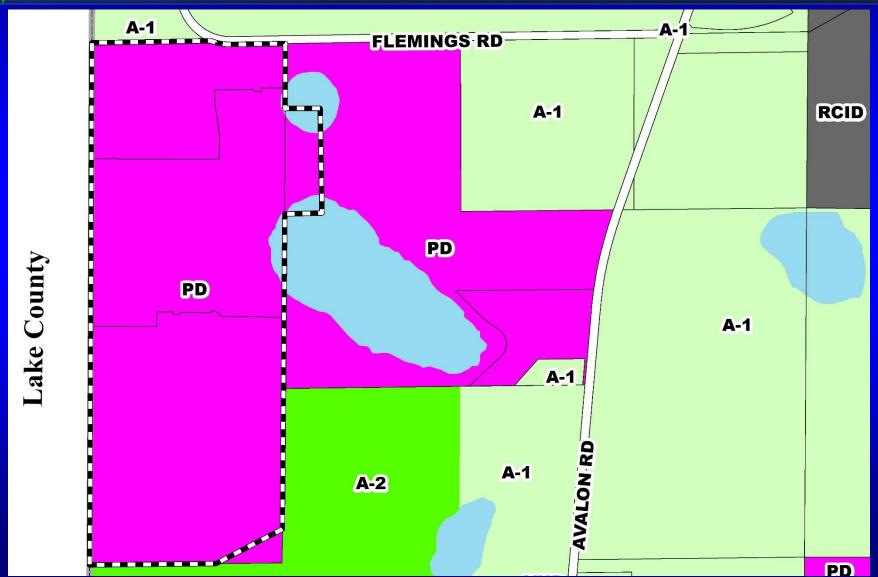


## Spring Grove – Jaffers PD / Phase 3 Parcel W-16 & a portion of Parcel W-17 Preliminary Subdivision Plan Future Land Use Map





## Spring Grove – Jaffers PD / Phase 3 Parcel W-16 & a portion of Parcel W-17 Preliminary Subdivision Plan Zoning Map



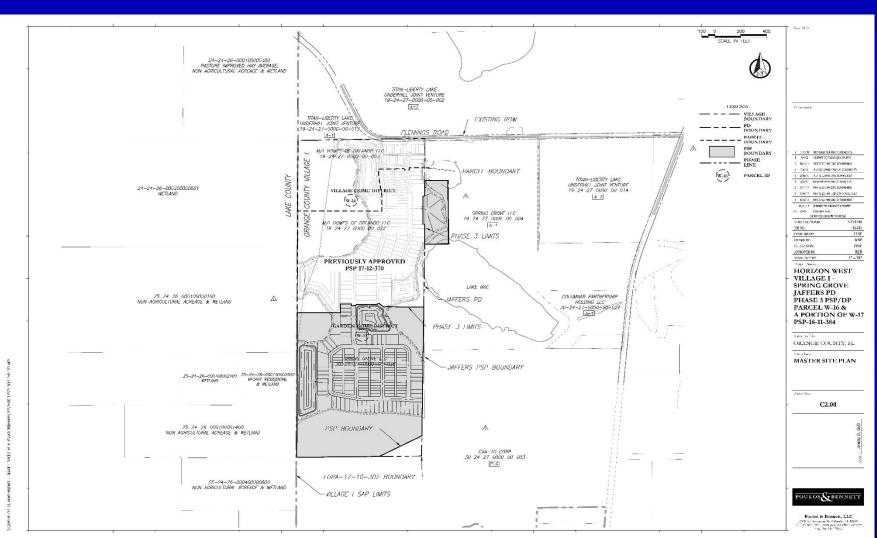


# Spring Grove – Jaffers PD / Phase 3 Parcel W-16 & a portion of Parcel W-17 Preliminary Subdivision Plan Aerial Map





# Spring Grove – Jaffers PD / Phase 3 Parcel W-16 & a portion of Parcel W-17 Preliminary Subdivision Plan Overall Preliminary Subdivision Plan





#### **Updated Condition #24**

Prior to issuance of a Certificate of Completion for this phase, if Flemings Road has not been upgraded or widened pursuant to the Village I Road Network Agreement approved by the of County Commissioners on January 28, 2020, and recorded as Document # 20200109451 in the Public Records of Orange County, Florida, then Sheet C5.10 of this PSP shall apply and that portion of Flemings Road from the subdivision entrance to the APF access road shall be reconstructed to County standards as a two-lane rural section with a minimum of twenty (20) feet pavement width and a five (5) foot sidewalk along the south side of the roadway. The APF access road, if required, shall be constructed to County standards and shall connect to Avalon Road C.R. 545. Additionally, the rural segment of the APF shall be improved to an urban section prior concurrently with any future PSP/DP within this PD that is proposed beyond Phase 4 single-family residential development, and the storm water from such urban segment shall be incorporated into a master storm water facility or an individual storm water pond at no cost to the County.



### **Action Requested**

Make a finding of consistency with the Comprehensive Plan and approve the Spring Grove - Jaffers PD / Phase 3 - Parcel W-16 & a portion of Parcel W-17 PSP dated "Received February 4, 2020", subject to the conditions listed under the DRC Recommendation in the Staff Report as amended.

**District 1** 



## Public Hearings

March 24, 2020