Board of County Commissioners



May 5, 2020



Misty Woods Phase 2 Preliminary Subdivision Plan

Case: PSP-19-08-283

Project Name: Misty Woods Phase 2 PSP

Applicant: Mike Solitro, 1007 Votaw, LLC

District: 2

Acreage: 5.47 gross acres

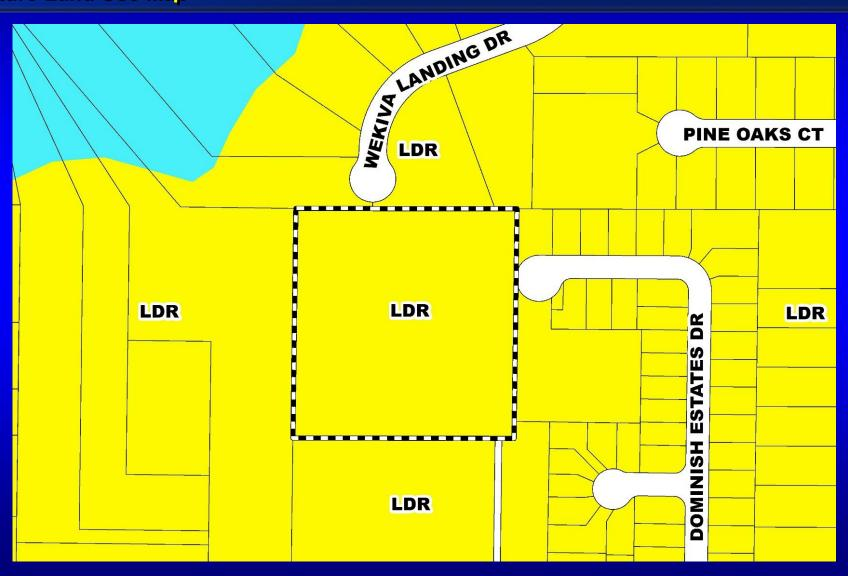
Location: Generally located north of Votaw Road and west of Thompson Road

Request: To subdivide 5.47 acres in order to construct 20 single-family residential dwelling

units. No Waivers are associated with this request.

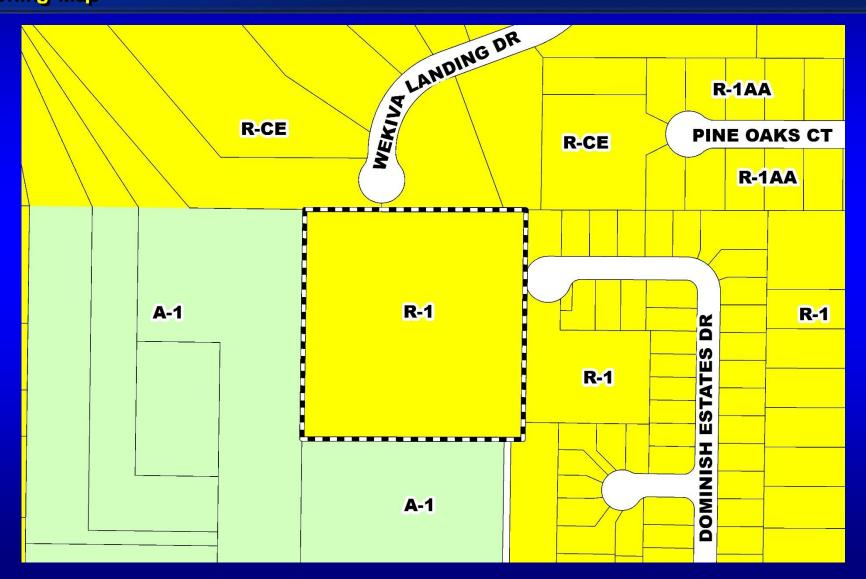


Misty Woods Phase 2 Preliminary Subdivision Plan Future Land Use Map



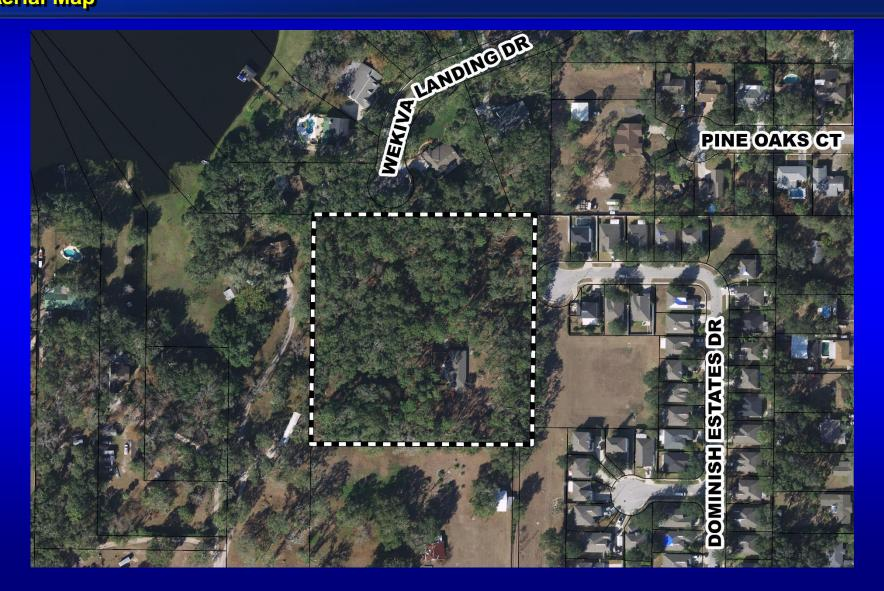


Misty Woods Phase 2 Preliminary Subdivision Plan Zoning Map





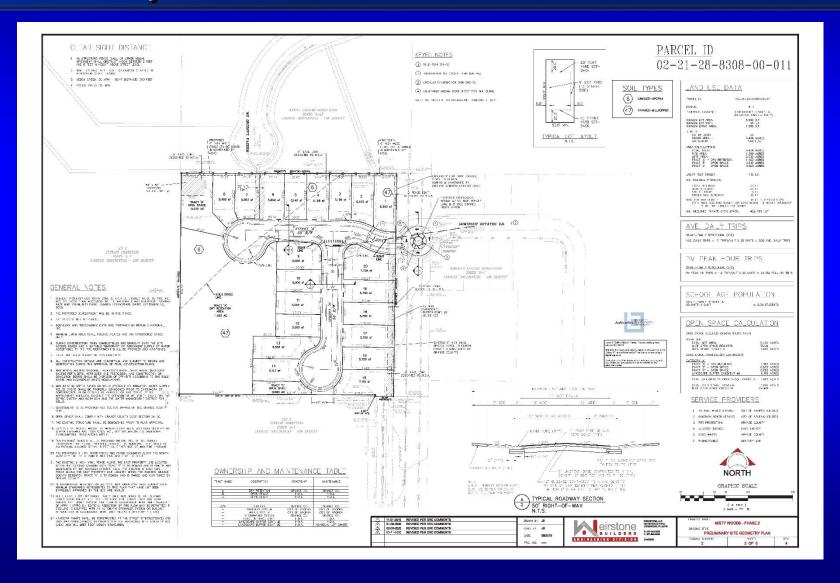
Misty Woods Phase 2 Preliminary Subdivision Plan Aerial Map






Misty Woods Phase 2 Preliminary Subdivision Plan

Overall Preliminary Subdivision Plan





Action Requested

Make a finding of consistency with the Comprehensive Plan and approve the Misty Woods Phase 2 PSP dated "Received March 13, 2020", subject to the conditions listed under the DRC Recommendation in the Staff Report.

District 2



Application Summary

The following public hearings will be opened together:

- Lake Reams Neighborhood PD CDR-15-10-293 & Consent Item G.4 (APF Agreement)
- Lake Reams Neighborhood PD / DevelopCo Reams Road PSP -PSP-16-12-421
- Conservation Area Impact Permit CAI-17-04-014



Lake Reams Neighborhood Planned Development / Land Use Plan

Case: CDR-15-10-293

Project Name: Lake Reams Neighborhood PD

Applicant: Adam Smith, VHB, Inc.

District:

Acreage: 1,174.90 gross acres (overall PD)

306.89 gross acres (affected parcel only)

Location: Generally located east of the intersection of Reams Road and Ficquette Road

Request: To modify the wetland boundary and acres to accurately reflect CAD-15-05-066, to

increase Parcel 25 acreage from 11.3 acres to 26.3 acres, and change the land use district from Upland Greenbelt / Wetlands to Estate District to allow 57 units through the use of 26 Transfer of Development Rights credits from PD Parcel 23. Additionally,

one (1) waiver to reduce the minimum lot width to sixty (60) feet, in lieu of eighty-five

(85) feet is requested.



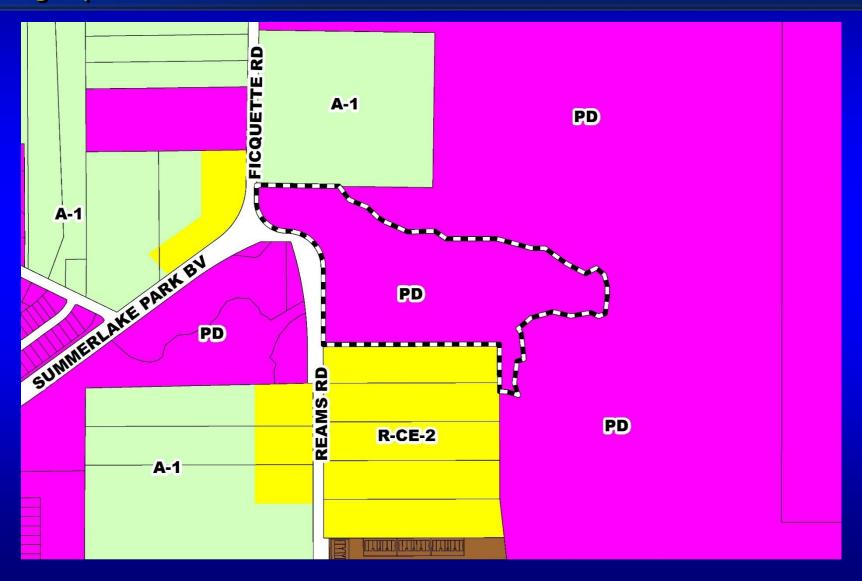
Lake Reams Neighborhood Planned Development / Land Use Plan

Future Land Use Map





Lake Reams Neighborhood Planned Development / Land Use Plan Zoning Map






Lake Reams Neighborhood Planned Development / Land Use Plan Aerial Map





Lake Reams Neighborhood Planned Development / Land Use Plan

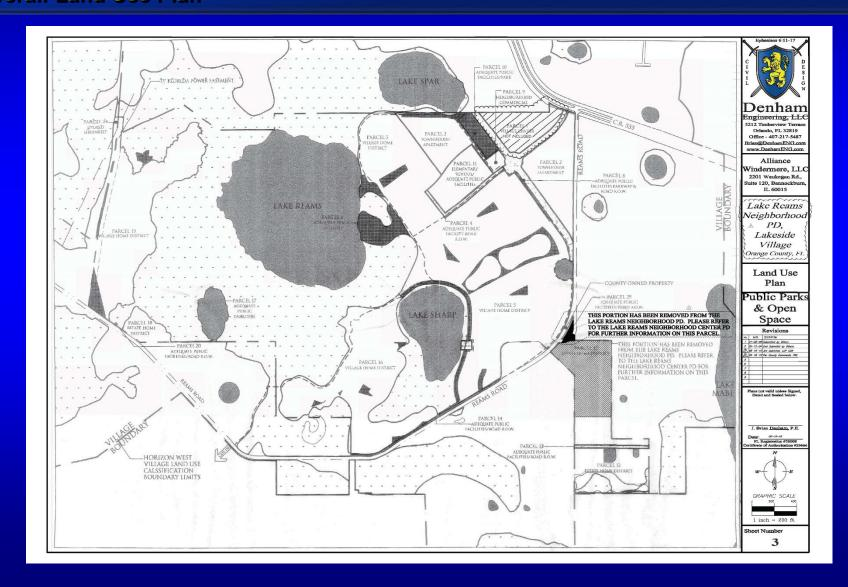
Overall Land Use Plan





Lake Reams Neighborhood Planned Development / Land Use Plan

Overall Land Use Plan





Timeline (FLUM)

- February 2015: Application submitted for FLUM amendment from Greenbelt to Village Home District for 284 single-family units on 70 acres (north and south tracts)
- May 2015: First community meeting
- June 2015: Second community meeting was held and applicant reduced request to Estate District with 75 units on northern property only
- July 2015: BCC transmits only northern property to State
- November 2015: BCC adopts FLUM to Estate District



Timeline (PD CDR)

- October 2015: Change Determination Request submitted for 74 units to be located on the northern property only
- August 2018: DRC recommends approval of PD CDR for 74 units
- August 2019: BCC remands project back to DRC to reduce units and wetland impacts
- March 2019: DRC recommends approval of PD CDR for 57 units
- May 2020: Today's hearing



Action Requested

Make a finding of consistency with the Comprehensive Plan and approve the substantial change to the Lake Reams Neighborhood Planned Development / Land Use Plan (PD/LUP) dated "Received February 13, 2020", subject to the conditions listed under the DRC Recommendation in the Staff Report.

District 1



Lake Reams Neighborhood PD / DevelopCo – Reams Road Preliminary Subdivision Plan

Case: PSP-16-12-421

Project Name: Lake Reams Neighborhood PD / Developco – Reams Road PSP

Applicant: Adam Smith, VHB, Inc.

District:

Acreage: 306.89 gross acres

Location: Generally located east of the intersection of Reams Road and Ficquette Road

Request: To subdivide 306.89 acres in order to construct 57 single-family detached residential

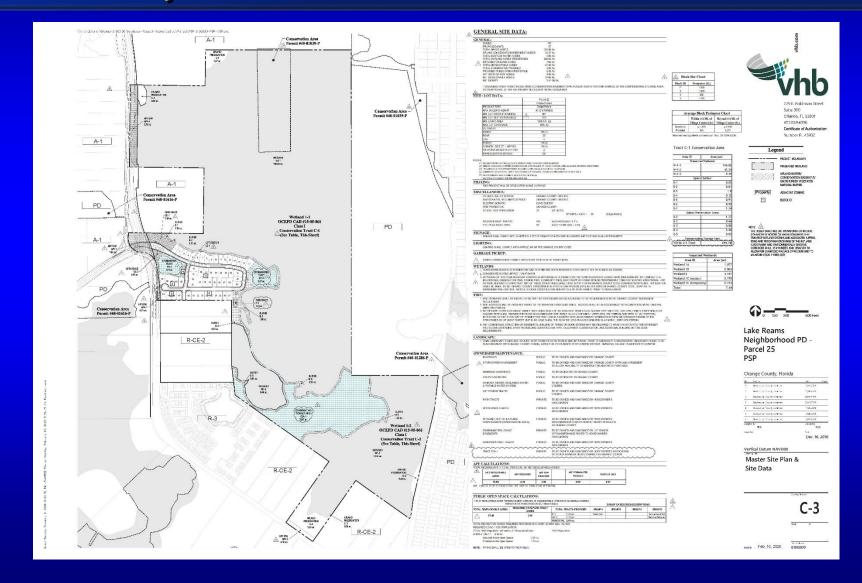
dwelling units. Additionally, one (1) waiver to allow Tract CSA-1 to be accessed through the HOA Park Tract (P-1), in lieu of an access width of 20' to a dedicated public

paved street is requested.



Lake Reams Neighborhood PD / DevelopCo – Reams Road Preliminary Subdivision Plan

Overall Preliminary Subdivision Plan





Action Requested

Make a finding of consistency with the Comprehensive Plan and approve the Lake Reams Neighborhood PD / Developco – Reams Road PSP dated "Received February 11, 2020", subject to the conditions listed under the DRC Recommendation in the Staff Report.

District 1



Action Requested Summary

PD Substantial Change - CDR-15-10-293

Approval, Subject to Conditions; and Approval of Consent Item G.4

Preliminary Subdivision Plan - PSP-16-12-421

Approval, Subject to Conditions

Conservation Area Impact Permit - CAI-17-04-014

Approval, Subject to Conditions

District 1



Village F Master PD / The Mark at Horizon West Development Plan

Case: DP-19-09-295

Project Name: Village F Master PD / The Mark at Horizon West DP

Applicant: Jennifer Stickler, Kimley-Horn & Associates, Inc.

District: 1

Acreage: 21.00 gross acres

Location: Generally located south of Seton Creek Boulevard and west of Seidel Road

Request: To construct 95,568 square feet of retail development and 4,700 square feet of outdoor

seating on a total of 21 acres. No waivers are associated with this request.

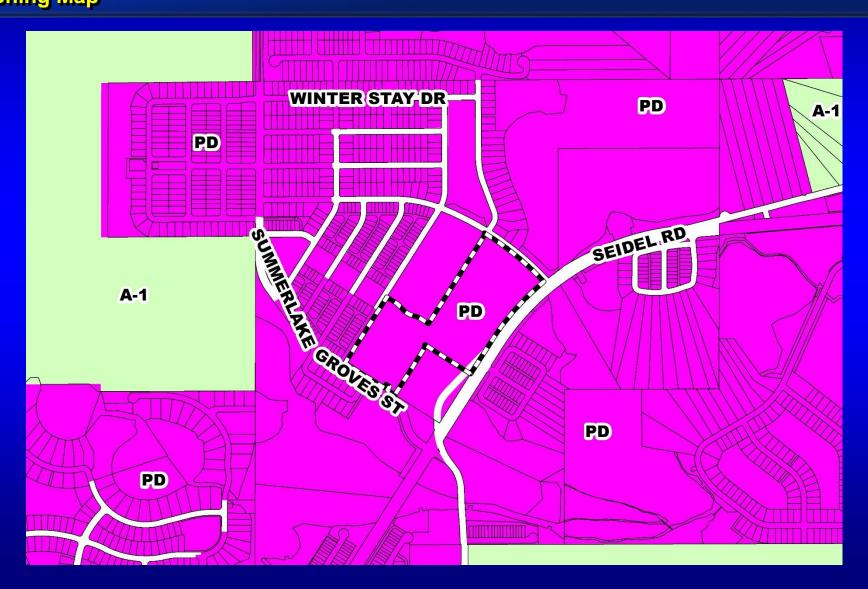


Village F Master PD / The Mark at Horizon West Development Plan Future Land Use Map





Village F Master PD / The Mark at Horizon West Development Plan Zoning Map





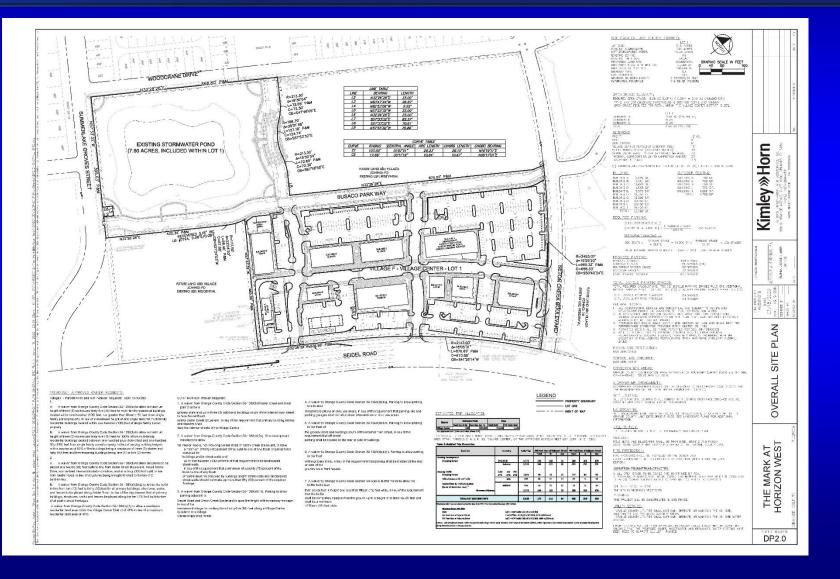
Village F Master PD / The Mark at Horizon West Development Plan Aerial Map





Village F Master PD / The Mark at Horizon West Development Plan

Overall Development Plan





Action Requested

Make a finding of consistency with the Comprehensive Plan and approve the Village F Master PD / The Mark at Horizon West DP dated "Received March 20, 2020", subject to the conditions listed under the DRC Recommendation in the Staff Report.

District 1



RZ-20-01-070 — Mustapha Moutchou Planning and Zoning Commission (PZC) Board-Called Hearing

Case: RZ-20-01-070

Applicant: Mustapha Moutchou

District: 6

Location: 6011 Old Winter Garden Road, 130 Condor Road and 134 Condor Road; or generally

northwest of the intersection of Old Winter Garden Road and Condor Road

Acreage: 0.97-gross acre

From: C-1 (Retail Commercial District) and

R-3 (Multi-Family Dwelling District)

To: C-1 (Retail Commercial District) and

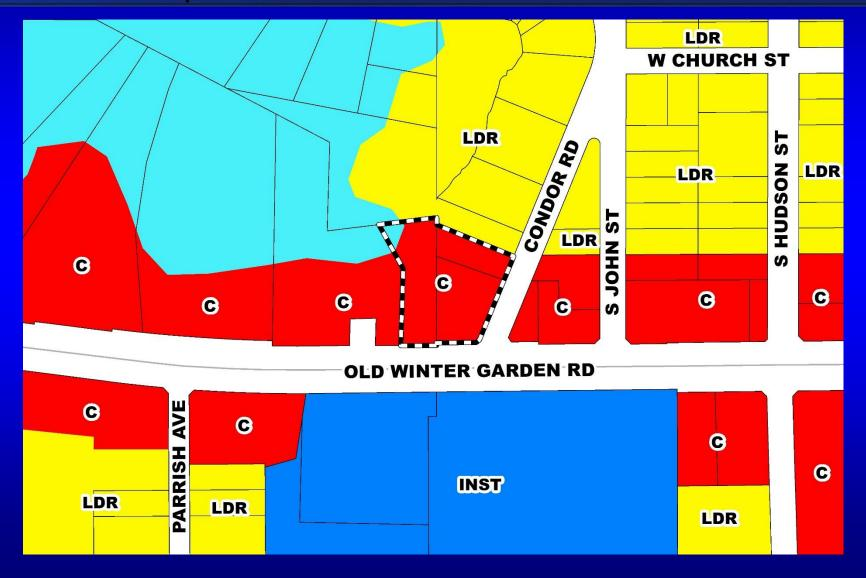
C-2 (General Commercial District)

Proposed Use: Gas Station, Auto Sales, and Auto Repair



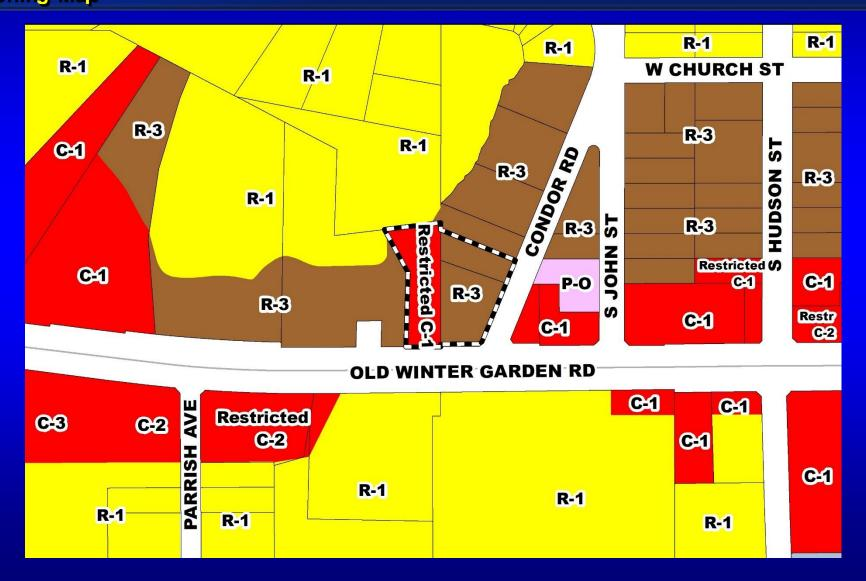
RZ-20-01-070 — Mustapha Moutchou Planning and Zoning Commission (PZC) Board-Called Hearing

Future Land Use Map





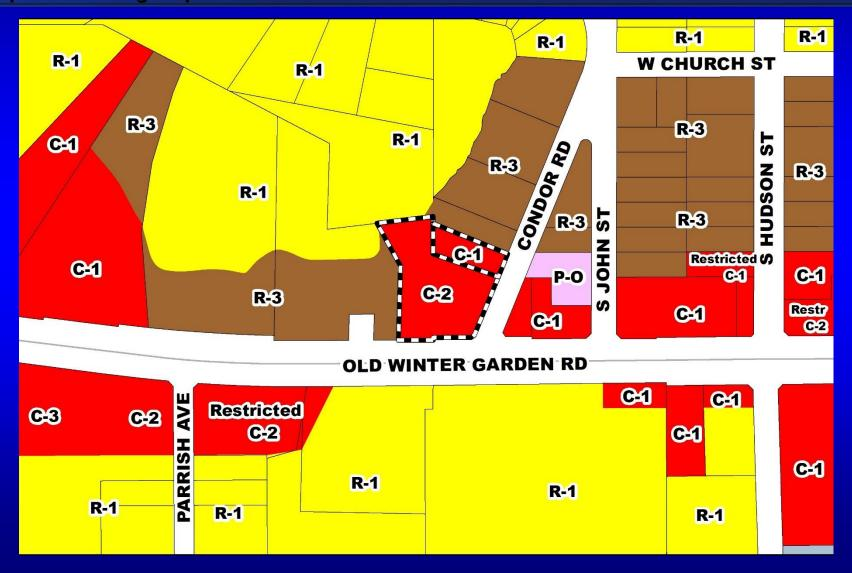
RZ-20-01-070 — Mustapha Moutchou Planning and Zoning Commission (PZC) Board-Called Hearing Zoning Map





RZ-20-01-070 — Mustapha Moutchou Planning and Zoning Commission (PZC) Board-Called Hearing

Proposed Zoning Map





RZ-20-01-070 — Mustapha Moutchou Planning and Zoning Commission (PZC) Board-Called Hearing Aerial Map





Action Requested

PZC Recommendation

Make a finding of consistency with the Comprehensive Plan and recommend APPROVAL of the C-1 (Retail Commercial District) for all three parcels, subject to the following restrictions:

- 1) New billboards and pole signs shall be prohibited; and
- 2) The applicant / developer shall submit a site plan to demonstrate compliance with all Orange County Code requirements (including landscaping and paved surfaces) prior to the accommodation of any non-residential uses; and
- 3) Parcels 25-22-28-7804-00-010, 25-22-28-6424-01-160 and 25-22-28-6424-01-170 shall be aggregated into one (1) lot prior to the issuance of any use permit; and
- 4) Vehicular access shall only be allowed from Old Winter Garden Road, and prohibited from Condor Road; and
- 5) A six (6) foot masonry wall shall be constructed along the northern property line adjacent to the residential use.

District 6

Board of County Commissioners



May 5, 2020