Interoffice Memorandum





March 23, 2020

TO:

Mayor Jerry L. Demings

-AND-

Board of County Commissioners

FROM:

Jon V. Weiss P.E., Chairman

Roadway Agreement Committee

(407) 836-5393

SUBJECT:

May 5, 2020 – Consent Item

Adequate Public Facilities Agreement

Lake Reams Neighborhood PD/Developco Inc Property

Reams Road and Ficquette Road

(Related to CDR-15-10-293)

The Roadway Agreement Committee has reviewed an Adequate Public Facilities Agreement ("Agreement") by and between Developco Inc ("Owner") and Orange County for the dedication of right-of-way for Reams Road. Under the terms of the Agreement, the Owner shall convey to Orange County a total of 4.99 acres of Right-of-Way for Reams Road and Ficquette Road. The dedication of right-of-way shall serve to satisfy the Adequate Public Facilities (APF) requirement under the APF/TDR Ordinance which requires approximately 2.45 acres of public facilities lands to be provided from this property and result in an APF surplus of 2.54 acres. The Owner will receive \$22,500 per acre for the conveyance of 4.99 acres of right-of-way for Reams Road for a total of \$112,275 in transportation impact fee credits.

The Roadway Agreement Committee approved the Agreement on December 11, 2019. The Specific Project Expenditure Report and Relationship Disclosure Forms are on file with the Transportation Planning Division.

ACTION REQUESTED: Approval and execution of Adequate Public Facilities
Agreement for Lake Reams Neighborhood
PD/Developco Inc Property (Reams Road and Fiquette
Road) by and between Developco Inc and Orange
County for the conveyance of 4.99 acres of APF Land,
providing 2.45 acres of APF lands and receiving
\$112,275 in Transportation Impact Fee Credits. District

This instrument prepared by and after recording return to:

A. KURT ARDAMAN, ESQUIRE FISHBACK DOMINICK 1947 LEE ROAD WINTER PARK. FLORIDA 32789 APPROVED BY ORANGE COUNTY BOARD OF COUNTY COMMISSIONERS

BCC Mtg. Date: May 5, 2020

Tax Parcel I.D. No(s): 27-23-27-0000-00-020

ADEQUATE PUBLIC FACILITIES AGREEMENT FOR LAKE REAMS NEIGHBORHOOD PD/DEVELOPCO INC PROPERTY (REAMS ROAD AND FICQUETTE ROAD)

THIS ADEQUATE PUBLIC FACILITIES AGREEMENT FOR LAKE REAMS NEIGHBORHOOD PD/DEVELOPCO INC PROPERTY (REAMS ROAD AND FICQUETTE ROAD) (the "Agreement"), effective as of the latest date of execution (the "Effective Date"), is made and entered into by and between DEVELOPCO INC, a Florida corporation, whose mailing address is 2295 South Hiawassee Road, Suite 214, Orlando, Florida 32835-8747 ("OWNER"), and ORANGE COUNTY, a charter county and political subdivision of the State of Florida whose mailing address is P.O. Box 1393, Orlando, Florida 32802-1393 ("County").

RECITALS:

- A. OWNER is the fee simple owner of certain real property located in Orange County, Florida, as shown in <u>Exhibit "A"</u> and as described on <u>Exhibit "B"</u>, both of which Exhibits are attached hereto and made a part hereof by this reference (The "PD Property").
- B. The PD Property is identified on the Orange County Comprehensive Plan 2010 2030 (the "Comprehensive Plan") Future Land Use map with the "Village" land use designation and constitutes a portion of the Lake Reams Neighborhood PD within Lakeside Village in Horizon West, as same is described and depicted in the Lakeside Village Specific Area Plan approved by the Board of County Commissioners of Orange County, Florida (the "BCC") on May 20, 1997 (the "Lakeside Village SAP").
- C. The PD Property is included in the Horizon West Village Land Use Classification Area. The BCC adopted the Horizon West Village Land Use Classification Comprehensive Policy Plan ("CPP") amendment on June 5, 1995. The Horizon West Village Land Use Classification was the result of a public-private partnership between the BCC and Horizon West, Inc. The partnership conducted an extensive visioning and community consensus building process that was summarized in the Horizon West Study Report issued February 7, 1995.

- D. The Lake Reams Neighborhood PD has relied on the prior approvals of the Horizon West Study and the Lakeside Village SAP, and on the Lakeside Village SAP approvals and studies included in the SAP.
- E. The Lakeside Village SAP contemplates certain detached single family residential uses within the PD Property.
- F. OWNER desires to develop the PD Property in accordance with the Lake Reams Neighborhood PD Amended Land Use Plan ("Lake Reams PD Land Use Plan") submitted by OWNER to COUNTY, and with the PD zoning application on file with COUNTY. In order to minimize the impact to residents to the south of the PD Property, OWNER is willing to cluster fifty-seven (57) single family homes and the stormwater pond on Parcel 25 and utilize Parcel 23 for compensating storage only.
- G. The Goals, Objectives, and Policies contained in the Future Land Use Element of the Comprehensive Plan have been implemented through Chapter 30, Article XIV of the Orange County Code ("APF/TDR Ordinance") adopted by the BCC on May 20, 1997, as amended.
- H. Division 2 of the APF/TDR Ordinance requires, in Section 30-712(b), that OWNER enter into a developer's agreement identifying required adequate public facilities within the development and addressing the conveyance to the COUNTY of such adequate public facilities lands prior to or in conjunction with PD approval, unless otherwise addressed in such agreement pursuant to Section 30-714(c).
- I. The parties have agreed that this Agreement constitutes the aforementioned developer's agreement referenced in Division 2 of the APF/TDR Ordinance.
- J. If OWNER is unable to convey sufficient adequate public facilities lands to County, the APF/TDR Ordinance, at Sections 30-712(b) and 30-714(d), states that OWNER may make payment of an adequate public facility lands fee to COUNTY. Additionally, the APF/TDR Ordinance, at Section 30-714(g), allows for application of APF acreage credits to satisfy an APF deficit.
- K. OWNER is developing the PD Property for fifty-seven (57) detached single family residential uses as contemplated by the Lakeside Village SAP.
- L. It is the intent of the parties that COUNTY will consider approval of the Lake Reams PD Land Use Plan with its consideration of this Agreement.

- M. The PD Property contains approximately 15.95 acres of **net** developable land, and both the Lakeside Village SAP and Section 30-714 of the APF/TDR Ordinance require 1 acre of adequate public facilities acreage for every 6.5 acres of net developable land (the "APF Ratio").
- N. When applied to the PD Property, the APF Ratio requires approximately 2.45 acres of public facilities lands.
- O. As shown on the Lake Reams PD Land Use Plan and as described in this Agreement, OWNER is providing 4.99 acres of adequate public facilities land (the "APF Lands") to COUNTY, thereby creating an APF surplus of 2.54 acres.

NOW THEREFORE, for and in consideration of the above premises, the mutual covenants and agreements set forth herein, and for other good and valuable consideration, the receipt and sufficiency of which are hereby acknowledged, the parties hereby agree as follows:

AGREEMENT

- 1. <u>Recitals.</u> The above recitals are true and correct and are hereby incorporated as material provisions of this Agreement by this reference.
- 2. <u>Dedication of APF Land by OWNER</u>. OWNER shall convey land for APF requirements (APF Lands) as follows:
 - a) Right-of-way for the following transportation improvements/roads (depicted as APF Road ROW on the Lake Reams PD Land Use Plan):

Reams Road/Ficquette Road

4.99 acres (as described in the legal descriptions and sketches of description attached hereto as Exhibit "C" and incorporated by this reference)

3. <u>APF Surplus/Acreage Credits.</u> The APF Ratio requires that OWNER convey to County approximately 2.45 acres of APF Lands. This Agreement provides for conveyance of approximately 4.99 acres of APF Lands, thereby creating a 2.54-acre APF surplus. The County acknowledges that the APF surplus will result in APF acreage credits equivalent to 2.54 acres of APF Lands, which APF acreage credit may be sold and/or assigned by OWNER to other owners within the Lakeside Village SAP who do not have sufficient land within the boundaries of their respective PD's to satisfy the APF Ratio requirements. Such APF acreage credit may only be used within the Lakeside Village SAP.

- 4. <u>Conveyance Procedure.</u> The conveyance of the APF Lands shall be by general warranty deed, free and clear of all liens and encumbrances, except for easements of record acceptable to County, if any. OWNER shall pay all costs associated with the conveyance of the APF Lands, including all recording fees and documentary stamps related to such conveyance. Ad valorem taxes in connection with the conveyance of the APF Lands shall be prorated as of the date of transfer of title and said prorated amount shall be paid by OWNER to Orange County, in escrow, pursuant to Section 196.295, Florida Statutes, unless the conveyance occurs between November 1 and December 31 of the year of conveyance, in which case ad valorem taxes shall be paid in full by OWNER for the year of conveyance.
- a) Title Policy. No less than ninety (90) days prior to conveyance, OWNER shall deliver to County, at OWNER's sole cost and expense, an updated commitment to issue an Owner's Policy of Title Insurance naming County as the insured (the "Title Commitment"). The original Owner's Policy of Title Insurance (the "Title Policy") shall be delivered to County within thirty (30) days after the conveyance of the APF Lands.
- b) Environmental Audit. No less than sixty (60) days prior to conveyance, OWNER shall submit to County a current (within 6 months of conveyance to County) Phase I environmental audit of the areas encompassed by the APF Lands. The Phase I environmental audit shall be conducted in accordance with the requirements of the All Appropriate Inquiries Final Rule, or with the standards set forth in the American Society for Testing and Materials (ASTM) E-1527-13. In the event the Phase I environmental audit presents a matter of concern, as determined by County, then prior to the conveyance, OWNER shall submit to County a Phase II environmental audit. The Phase II environmental audit shall be conducted in accordance with the requirements of the AAIFR and ASTM E-1903-11. If the Phase II environmental audit is performed and reveals the need for remediation to the APF Lands, one of the following events shall occur: (i) OWNER shall remediate the APF Lands to County's satisfaction prior to the conveyance; or (ii) OWNER and County shall negotiate and enter into a separate agreement whereby OWNER shall pay the full cost of remediation; or (iii) County may terminate this Agreement at its option.
- c) Compliance with Section 286.23, Florida Statutes. OWNER shall execute and deliver to County the "Disclosure of Beneficial Interests" required pursuant to section 286.23, Florida Statutes.
- d) Value of APF Lands. The parties agree that the value of the APF Lands, as determined in accordance with Chapter 23 of the Orange County Code, as amended, is \$112,275.00. This total results from an agreed-upon fair market value of \$22,500 per acre, or fraction thereof, and a total acreage of 4.99 acres. Promptly upon County's final acceptance of conveyance of the APF Lands, County shall credit on its books to the account of OWNER, for purposes of Chapter 23 of

the Orange County Code, as amended, transportation impact fee credits in the amount of such aforementioned value of the APF Lands.

- 5. Refinement of Size and Location of APF Lands. The size and location of all APF Lands as depicted on the Master PD Land Use Plan are approximate, although the final size and location shall be substantially similar to that shown on the Lake Reams PD Land Use Plan. The dimensions and locations for a particular component of the APF Lands shall be finalized by County and OWNER prior to County approval of the Preliminary Subdivision Plan or Development Plan ("PSP/DP") that includes the particular APF Lands, and shall be in full compliance with this Agreement. County and OWNER agree that the legal descriptions used to convey the APF Lands to County may be revised based upon final engineering.
- 6. Option on Conveyance to County. As an alternative to conveyance prior to or in connection with Planned Development approval, OWNER has elected to convey at a later time, as contemplated by Sec. 30-714 of the APF/TDR Ordinance, and shall convey no later than PSP/DP approval for fifty-seven (57) lots by the BCC. Conveyance shall be defined as submittal of all conveyance documents, approval by the board of county commissioners, and recordation of the deed(s).

The parties agree that, prior to conveyance to County, OWNER shall have the reasonable right to grade and to import or export fill material upon the APF Lands, subject to and in accordance with an approved grading permit and/or excavation fill permit. Further, OWNER agrees to relinquish control of the APF Lands, and convey such APF Lands to County, within 120 days of demand by County. If conveyance does not occur within such 120-day period, the Manager of County's Real Estate Division may grant one extension of up to 120 days to complete the conveyance. OWNER acknowledges and agrees that any development in connection with the PD Property shall not proceed beyond five percent (5%) of the PD Property's entitlements prior to such conveyance and/or payment of any APF fee in lieu of conveyance. For purposes of this Agreement, the parties agree that 5% of development is defined as three (3) dwelling units. Until such time as the conveyance process begins, OWNER may continue to use the APF Lands in a manner consistent with County's intended use.

With respect to the APF Lands, OWNER shall continue to be responsible for any and all risk of injury and property damage attributable to the acts or omissions of its officers and employees and agrees to defend, indemnify, and hold harmless County and its officers, employees, and agents from and against all claims, actions, losses, judgments, fines, liabilities, costs, and expenses in connection therewith. More specifically, to the extent permitted by law, OWNER shall indemnify and hold harmless County, its officers, agents, and employees from and against any all claims, liability, demands, damages, surcharges, expenses, fees, fines, penalties, suits, proceedings, and actions (including, without limitation, reasonable paralegal and attorney fees and expenses, whether in

court, out of court, in administrative proceedings, or on appeal), including damage to property or property rights that may arise and which are proximately caused by the acts, errors, or omissions of OWNER, its agents, and/or representatives, arising out of its activities related to the APF Lands. In addition, without limiting the foregoing, in the event that any act or omission of OWNER, its agents, and/or representatives, arising from or related to this Agreement, results in any spill or release of hazardous materials or other pollutants, as those terms are defined in federal and state environmental laws and regulations, including, without limitation, any petroleum-based substances, then, to the extent permitted by law, OWNER shall indemnify and hold harmless County, its officers, agents, and employees from and against any and all claims, liability, demands, damages, surcharges, expenses, fees, fines, penalties, suits, proceedings, and actions, including, without limitation, all reasonable, actual cleanup and/or remediation costs and expenses expended by County at the direction of any federal or state agency having jurisdiction, and further including, without limitation, reasonable paralegal and attorney fees and expenses, whether in court, out of court, in administrative proceedings, or on appeal. OWNER shall be responsible for the immediate notification to County of any environmental condition, spill, or release, or any other condition or occurrence of which it becomes aware that may result in a claim for damages, or that occurs as a result of OWNER's activities related to the APF Lands.

In the event that any of the above occurs, County may refuse to accept conveyance of the APF Lands and OWNER may be required to pay an APF fee in lieu of conveyance or to convey alternative adequate public facilities lands acceptable to County. Notwithstanding anything seemingly to the contrary above, the parties acknowledge and agree that satisfaction of OWNER's APF obligations must take place prior to County approval of the initial plat for the PD Property.

- 7. Recording. Within thirty (30) days of the Effective Date, this Agreement shall be recorded in the Public Records of Orange County, Florida, at OWNER's expense
- 8. <u>Limitation of Remedies</u>. County and OWNER expressly agree that the consideration, in part, for each of them entering this Agreement is the willingness of the other to limit the remedies for all actions arising out of or in connection with this Agreement.
- a) <u>Limitations on County's Remedies</u>. Upon any failure by OWNER to perform its obligations under this Agreement, COUNTY shall be limited strictly to only the following remedies:
 - (i) action for specific performance or injunction; or
 - (ii) the right to set off, against the amounts of any impact fees to be credited in favor of OWNER under this Agreement, (A) any amounts due to County from OWNER under this Agreement but remaining unpaid and (B) the cost to County of performing any action or actions required to be done under this Agreement by OWNER, but which OWNER has failed or refused to do when required; or

- (iii) the withholding of development permits and other approvals and/or permits in connection with the Project and/or the PD Property; or
- (iv) any combination of the foregoing.

In addition to the foregoing, nothing in this Agreement prohibits or estops COUNTY from exercising its power of eminent domain with respect to the APF Lands or any portion of the PD Property as County may lawfully elect.

- b) <u>Limitations on OWNER'S Remedies</u>. Upon any failure by COUNTY to perform its obligations under this Agreement, OWNER shall be limited strictly to only the following remedies:
 - (i) action for specific performance; or
 - (ii) action for injunction; or
 - (iii) action for declaratory judgment regarding the rights and obligations of OWNER; or
 - (iv) any combination of the foregoing.

Both parties expressly waive their respective rights to sue for damages of any type for breach of or default under this Agreement by the other. Venue for any actions initiated under or in connection with this Agreement shall be in the Circuit Court of the Ninth Judicial Circuit in and for Orange County, Florida.

- 9. <u>Binding Effect</u>. This Agreement shall be binding upon and shall inure to the benefit and burden of the parties hereto and their respective heirs, successors, and assigns and shall run with title to the PD Property and be binding upon any person, firm, corporation, or other entity acquiring any interest in all or any portion of the PD Property.
- 10. <u>Severability</u>. If any provision of this Agreement, the deletion of which would not adversely affect the receipt of any material benefits by any party hereunder nor substantially increase the burden of any party hereunder, shall be held to be invalid or unenforceable to any extent by a court of competent jurisdiction, the same shall not affect in any respect whatsoever the validity or enforceability of the remainder of this Agreement.
- 11. <u>Notices.</u> Any notice delivered with respect to this Agreement shall be in writing and shall be deemed to be delivered (whether or not actually received) (i) when hand delivered to the person(s) hereinafter designated, or (ii) upon deposit of such notice in the United States mail, postage prepaid, certified mail, return receipt requested, addressed to the person at the address set forth opposite the party's name below, or to such other address or to such other person as the party shall have specified by written notice to the other party delivered in accordance herewith.

COUNTY:

Orange County, Florida, c/o County Administrator

Post Office Box 1393

Orlando, Florida 32802-1393

With copies to:

Orange County Planning, Environmental,

and Development Services Department

Manager, Planning Division

Post Office Box 1393

Orlando, Florida 32802-1393

Orange County Planning, Environmental, and Development Services Department Manager, Transportation Planning Division Orange County Public Works Complex

4200 S. John Young Parkway Orlando, Florida 32839-8070

OWNER:

Developco Inc

2295 South Hiawassee Road, Suite 214

Orlando, Florida 32835-8747

Attn: Aamir Waheed

With copies to:

A. Kurt Ardaman, Esquire

Fishback Dominick

1947 Lee Road

Winter Park, Florida 32789

Erika M. Hughes

VHB, Inc.

225 East Robinson Street, Suite 300

Orlando, Florida 32801

12. <u>Disclaimer of Third Party Beneficiaries</u>. This Agreement is solely for the benefit of the formal parties hereto and no right or cause of action shall accrue by reason hereof to or for the benefit of any third party not a formal party hereto. Nothing in this Agreement, expressed or

implied, is intended or shall be construed to confer upon or give any person or entity any right, remedy, or claim under or by reason of this Agreement or any provisions or conditions hereof, other than the parties hereto and their respective representatives, heirs, successors, and assigns.

- 13. <u>Applicable Law</u>. This Agreement and the provisions contained herein shall be construed, controlled, and interpreted according to the laws of the State of Florida.
- 14. <u>Interpretation</u>. This Agreement shall not be construed more strictly against one party than against the other merely by virtue of the fact that it may have been prepared by counsel for one of the parties, it being recognized that all parties have contributed substantially and materially to the preparation hereof. Captions and section headings in this Agreement are provided for convenience only and shall not be deemed to explain, modify, amplify, or aid in the interpretation, construction, or meaning of this Agreement.
- 15. <u>Attorney Fees</u>. Each party to this Agreement agrees to bear its own attorney and other legal fees and costs in connection with all actions to be undertaken in compliance with, and enforcement of, this Agreement.
- 16. <u>Survival</u>. The obligations of this Agreement shall survive the conveyance of the APF Lands to COUNTY.
- 17. <u>Amendments</u>. No amendment, modification, or other change to this Agreement shall be binding upon the parties unless in writing and formally executed in the same manner as this Agreement.
- 18. <u>Entire Agreement</u>. This Agreement embodies and constitutes the entire understanding of the parties with respect to the subject matter addressed herein, and all prior or contemporaneous agreement, understandings, representations, and statements, oral or written, are merged into this Agreement.
- 19. <u>Counterparts</u>. This Agreement may be executed in up to two (2) counterparts, both of which taken together shall constitute one and the same instrument and any party or signatory hereto may execute this Agreement by signing either such counterpart.
- 20. <u>Authority to Contract</u>. The execution of this Agreement has been duly authorized by the appropriate body or official of each party hereto.
- 21. <u>Termination; Effect of Annexation.</u> This Agreement shall remain in effect so long as the PD Property remains in unincorporated Orange County, Florida, unless the Parties terminate it, in writing, with the same formality as its execution. If any portion of the PD Property is proposed

Adequate Public Facilities Agreement for Lake Reams Neighborhood PD/Developco Inc Property (Reams Road and Ficquette Road) Developco Inc, 2020

to be annexed into a neighboring municipality, County may, in its sole discretion, terminate this Agreement upon notice to OWNER.

[SIGNATURES APPEAR ON THE FOLLOWING PAGES]

Adequate Public Facilities Agreement for Lake Reams Neighborhood PD/Developco Inc Property (Reams Road and Ficquette Road) Developco Inc, 2020

IN WITNESS WHEREOF, the parties have caused this Agreement to be duly executed by their respective duly authorized representatives on the dates set forth below.

ORANGE COUNTY, FLORIDA
By: Board of County Commissioners

By: Burn. Burn.

Jerry L. Demings,

Orange County Mayor

Date: MAY 0 5 2020

ATTEST: Phil Diamond, CPA, County Comptroller
As Clerk of the Board of County Commissioners

By: ______
Deputy Clerk

Printed Name: _____ Katle Smith

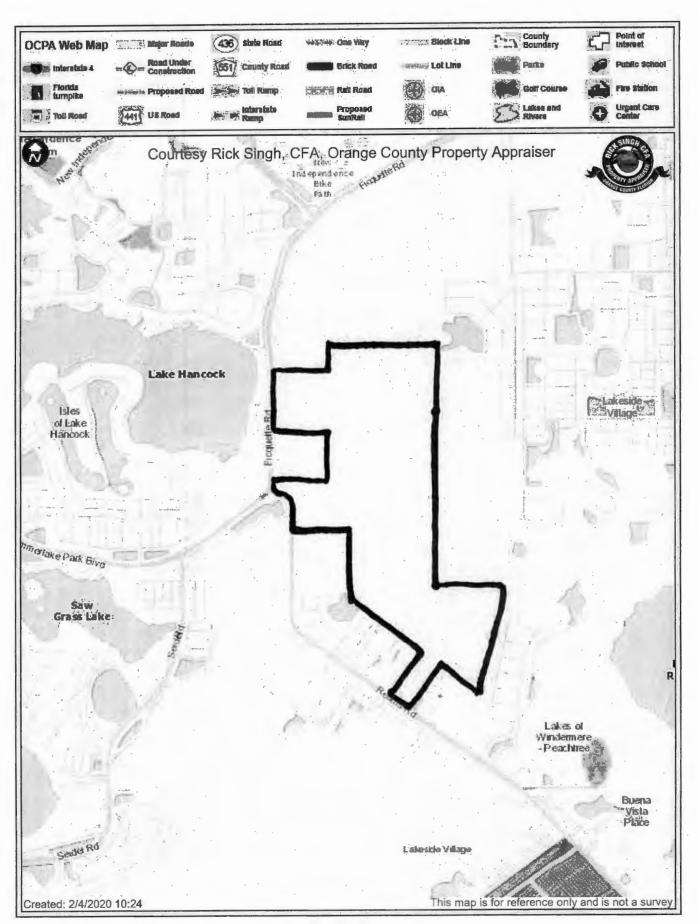
DEVELOPCO INC, a Florida corporation

Aamir Waheed, President

WIŢNESSES:
Ably a James
Print Name: Holly A. James
Print Name: Michelle Lindsay
STATE OF FLORIDA
COUNTY OF ORANGE
The foregoing instrument was acknowledged before me by means of physical presence by Aamir Waheed, as President of Developco Ine, a Florida corporation, on behalf of the corporation, this 12 day of February, 2020. He is personally known to me or has produced as identification.
witness my hand and official seal in the County and State last aforesaid this 12 ¹¹ day of February, 2020.
MICHELLE LINDSAY MY COMMISSION # FF 994586 EXPIRES: June 27, 2020 Bonded Thru Notary Public Underwriters Wy Commission Expires: June 27, 2020 Wy Commission Expires: June 27, 2020

 $\label{lem:lem:polician} A dequate \ Public \ Facilities \ Agreement \ for \ Lake \ Reams \ Neighborhood \ PD/Developco \ Inc. \ Property \ (Reams \ Road \ and \ Ficquette \ Road) \ Developco \ Inc. \ 2020$

Exhibit "A"
Project Location Map
(1 page to follow)



Adequate Public Facilities Agreement for Lake Reams Neighborhood PD/Developco Inc Property (Reams Road and Ficquette Road) Developco Inc, 2020

Exhibit "B" Legal description and sketch of description of PD Property (5 pages to follow)

LEGAL DESCRIPTION:

A Portion of the following described parcels:

TRACT 9, PARCEL I:

Commence at the Northeast corner of Section 27 a concrete monument: thence North 89 degrees 45 minutes 47 seconds West 492.30 feet to an iron pin on the East R/W of Ficquette Road, thence with said R/W 5395.95 feet to on iron pin on said East R/W, thence South 88 degrees 35 minutes 00 seconds East 1000.00 feet to a point, thence North 01 degrees 25 minutes 00 seconds East 1059.16 feet to a point, thence North 89 degrees 19 minutes 21 seconds East 3299.31 feet to a concrete monument, thence South 00 degrees 44 minutes 33 seconds West 1324.17 feet to a concrete monument thence North 89 degrees 34 minutes 41 seconds West 4101.52 feet along the South line of Sections 25 & 27 to an iron pin on the East R/W of Ficquette Road, thence with the arc of curves to the right 320.13 feet to an Iron pin on said R/W the point of beginning containing 101.48 acres in Sections 26 & 27, Township 23 South, Range 27 East, Orange County, Fl. TRACT 10, PARCEL II:

Commence at the Northeast corner of Section 27 a concrete monument; thence North 89 degrees 45 minutes 47 seconds West 492,30 feet to an iron pin on the East R/W of Ficquette Road, thence with said right-of-way Southerly 5766.07 feet to a concrete monument on said right-of-way, thence South 89 degrees 34 minutes 41 seconds East 4101.52 feet to a concrete monument on the West line of a power line easement, thence with said easement line South 04 degrees 04 minutes 45 seconds East 149.44 feet, South 07 degrees 04 minutes 24 seconds West 1353.60 feet to an iron pin, thence North 89 degrees 29 minutes 30 seconds West 2786.12 feet to an iron pin, thence North 00 degrees 30 minutes 30 seconds East 1320.00 feet to an Iron pin, thence North 89 degrees 29 minutes 30 seconds West 1000.00 feet to a concrete monument on the East right-of-way of Ficquette Road, the point of curvature of a curve to the left, thence with the arc of said curve 256.06 feet to a concrete manument, the point of beginning. Containing 102.76 acres in Section 34 and 35, Township 23 South, Range 27 East, Orange County, Florida. TRACT 11, PARCEL III:

Commence at the Southeast corner of Section 35, Township 23 South, Range 27 East, thence North 89 degrees 24 minutes 14 seconds West 2436.76 feet along the South line of said Section to an iron pin on the East right—of—way of Reams Road, thence Northerly along said East right—of—way 7008.76 feet to an iron pin the point of beginning of the tract herein described thence continue said right of way North 00 degrees 30 minutes 30 seconds East 220.0 feet to an iron pin, on said right-of-way, thence South 89 degrees 29 minutes 30 seconds East 1000.00 feet to an iron pin, thence South 00 degrees 30 minutes 30 seconds West 220.0 feet to an iron pin, thence North 89 degrees 29 minutes 30 seconds West 1000.0 feet to an iron pin, thence North 89 degrees 29 minutes 30 seconds West 1000.0 feet to an iron pin on the East right-of-way of Reams Road, the point of beginning. Containing 5.05 acres in Section 34, Township 23 South, Range 27 East, Orange County, Florida.

TRACT 12, PARCEL IV: Commence at the Southeast corner of Section 35, Township 23 South, Range 27 East, Orange County, Florida, thence North 89 degrees 24 minutes 14 seconds West 2436.65 feet along the South line of said Section to an iron pin on the East right—of—way of Reams Road, thence Northerly along said right—of—way 6788.76 feet to an iron pin on said right—of—way, the point of beginning of the tract herein described; Thence continue along said right—of—way North 00 degrees 30 minutes 30 seconds East 220.00 feet to an iron pin on said right-of-way, thence South 89 degrees 29 minutes 30 seconds East 1000.00 feet to a point thence South 00 degrees 30 minutes 30 seconds West 220.00 feet to a point, thence North 89 degrees 29 minutes 30 seconds West 1000.00 feet to the point of beginning, containing 5.05 acres all in Section 34, Township 23 South, Range 27 East. Orange County, Florida.
TRACT 27 PARCEL V:

Commence at the Southeast corner of Section 35, Township 23 South, Range 27 East, thence North 89 degrees 24 minutes 14 seconds West with the South line of said Section 2436.76 feet to an iron pin on the East R/W of Reams Road, thence with said R/W North 54 degrees 04 minutes 10 seconds West 2720.24 feet to an iron pin on said R/W, the point of beginning of the tract herein described, thence continue with said R/W North 54 degrees 04 minutes 10 seconds West 220.0 feet



1420 East Röbinson Street Orlando, Florida 32801 * (407) 897-1443

SURVEYOR'S NOTES:

THIS IS NOT A SURVEY. THIS SKETCH IS NOT VALID UNLESS SEALED WITH AN EMBOSSED SURVEYOR'S SEAL.

BEARINGS SHOWN HEREON ARE BASED ON THE SOUTH LINE OF THE SOUTHEAST 1/4 OF SECTION 35, TOWNSHIP 23 SOUTH, RANGE 27 EAST BEING ASSUMED AS S 89°59'47" E.

97256 JOB NO.. DATE: 03/10/05 1" = 1500 FEET SCALE: FIELD BY:__ BA / MC / JC / KH

CALCULATED BY: JLR DRAWN BY:__ JLR / SM CHECKED BY:

FOR THE LICENSED BUSINESS # 6723 BY:

JAMES L. RICKMAN, PSM # 5633

to an iron pin on said R/W thence North 35 degrees 55 minutes 50 seconds East 1000.0 feet to a point, thence North 54 degrees 04 minutes 10 seconds West 1540.0 feet to a point, thence North 05 degrees 59 minutes 44 seconds West 396.07 feet to a point, thence South 89 degrees 29 minutes 30 seconds Eost 1478.52 feet to a point, thence South 00 degrees 30 minutes 30 seconds West 1413.89 feet to a point, thence South 35 degrees 55 minutes 50 seconds West 1000.0 feet to an iron pin an the East R/W of Reams Read the point of beginning containing 34.98 acres in Section 35, Township 23 South, Range 27 East, Orange County, Florida.

TRACT 28, PARCEL VI:

Commence at the Southeast corner of Section 35, Township 23 South, Range 27 East, thence North 89 degrees 24 minutes 14 seconds West with the South line of said Section 2436.76 feet to an iron pin on the East R/W of Reams Road, thence with said R/W North 54 degrees 04 minutes 10 seconds West 2500.24 feet to an iron pin on said R/W, the point of beginning of the tract herein described, thence continue with said R/W North 54 degrees 04 minutes 10 seconds West 220.00 feet to an iron pin on said R/W, thence North 35 degrees 55 minutes 50 seconds East 1000.00 feet to a point, thence North 00 degrees 30 minutes 30 seconds East 1413.68 feet to a point, thence South 89 degrees 29 minutes 30 seconds East 1307.60 feet to a point on the West line of a 75—foot Florida Power Company easement, thence with said West line South 07 degrees 04 minutes 24 seconds West 589.39 feet, South 13 degrees 56 minutes 16 seconds West 1245.23 feet South 08 degrees 52 minutes 09 seconds West 226.43 feet, thence leaving said easement line South 35 degrees 55 minutes 50 seconds West 37.43 feet to a point, thence North 54 degrees 04 minutes 10 seconds West 880.90 feet to a point, thence South 35 degrees 55 minutes 50 seconds West 1000.0 feet to an Iron pin on the East R/W of Reams Road, the point of beginning, containing 57.52 acres in Section 35, Township 23 South, Range 27 East, Orange County, Florida. TRACT 6. PARCEL VII:

Commence at the Northeast corner of Section 27, thence North 89 degrees 45 minutes 47 seconds 492.36 feet to an iron pin on the East R/W of Ficquette Road, thence with said R/W 3416.41 feet to the point of beginning of the tract herein described, thence South 88 degrees 35 minutes East 1004.24 feet to a point, thence North 01 degrees 25 minutes East 481.08 feet to a point, thence South 89 degrees 18 minutes 56 second East 3283.21 feet to an iron pin, thence South 89 degrees 19 minutes 11 seconds West 1322.84 feet to a concrete monument, thence South 89 degrees 19 minutes 21 seconds West 3299.31 feet thence North 01 degrees 25 minutes West 700.84 feet to a point, thence North 88 degrees 35 minutes East, 1000.00 feet to an iron pin on the East right—of—way of Reams Road thence with said R/W North 01 degrees 25 minutes West 100.12 feet, thence North 00 degrees 37 minutes West 119.41 feet to an iron pin the point of beginning, containing 107.93 acres in Section 26 & 27, Township 23 South, Range 27 East, Orange County, Florida. TRACT 7. PARCEL VIII Commence at the Northeast corner of Section 27 a concrete monument; thence North 89 degrees 45 minutes 47 seconds West 492.30 feet to an iron pin on the East R/W of Ficquette Road; thence with said R/W 3535.94 feet to an iron pin on said R/W the point of beginning of the tract herein described, thence South 88 degrees 35 minutes East 1000.0 feet to a point thence South 01 degrees, 25 minutes West 880.0 feet to a point, thence North 88 degrees 33 minutes West 1000.0 feet to an iron pin on said R/W the point of beginning containing 20.20 acres in Township 23 South. Range 27 East, Orange County. Florido.



Orlando, Floride 32801 * (407) 897-1443

SURVEYOR'S NOTES:

1. THIS IS NOT A SURVEY.

. THIS SKETCH IS NOT VALID UNLESS SEALED WITH AN EMBOSSED SURVEYOR'S SEAL.

3. BEARINGS SHOWN HEREON ARE BASED ON THE SOUTH LINE OF THE SOUTHEAST 1/4 OF SECTION 35, TOWNSHIP 23 SOUTH, RANGE 27 EAST BEING ASSUMED AS S 89'59'47" E.

Being more particularly described as follow:

A portion of land lying in Sections 26, 27, 34 and 35, all in Township 23 South, Range 27 East, Orange County, Florida, described as follows: Commence at the Northeast corner of said Section 27; Orange County, Florida, described as follows: Commence at the Northeast corner of said Section 27; thence run South 89'35'48" West along the North line of said Section 27, for a distance of 489.22 feet to a point on the Easterly right—of—way line of Ficquette Road, point also being on a non—tangent curve concave Southeasterly and having a radius of 925.37 feet; thence departing said North line, run Southerly along said Easterly right—of—way line the following courses and distances: from a tangent bearing of South 53"29'08" West, run Southwesterly along aforesaid curve, through a central angle on 08"27"19", for an arc distance of 136.56 feet to a point of tangency; thence run South 45"01'48" West, for a distance of 932.64 feet to a point of curvature of a curve, concave Southeasterly, and having a radius of 543.69 feet; thence run Southwesterly along said curve, through a central angle of 30°42'46", for an arc distance of 291.44 feet to a point of tangency; thence run South 14"19"03" West, for a distance of 1119.05 feet to a point of curvature of a curve, concave Easterly, and having a radius of 925.37 feet; thence run Southerly along said curve, through a central angle of 21°07'06", for arc distance of 341.08 feet to a point of tangency, thence run South 08'48'04" East, for a distance of 208.36 feet; thence run South 03'55'00" East, for a distance of 393.99 feet to a Point of Beginning; thence departing aforesaid Easterly right-of-way line, run South 89"11"37" East, for a distance of 1005.84 feet; thence run North 00"48"23" East, for a distance of 481.08 feet; thence run South 89'56'27" East, for a distance of 1950.56 feet; thence run South 00°02'06" West, for a distance of 79.46 feet to a point on the South line of the Northwest 1/4 of aforesaid Section 26; thence run South 00'00'08" West, for a distance of 4102.89 feet; thence run North 90°00'00" East, for a distance of 1182.02 feet to a point on the Westerly line of a 75 foot Florida Power Corporation Easement, as recorded in Official Records Baok 2099, Page 850 of the Public Records of Orange County, Florida; thence run Southerly along said Westerly line of a 75 foot Florida Power Corporation Easement the following courses and distances: run South 06"24'22" West, for a distance of 627.15 feet; thence run South 13"19'26" West, for a distance of 1244.92 feet; thence run South 08"06'43" West, for a distance of 233.29 feet; thence departing aforesaid Westerly line, run South 3518'53" West, for a distance of 30.47 feet; thence run North 54'41'07" West, for a distance of 880.00 feet; thence run South 35'18'53" West, for a distance of 1000.00 feet to a point on the Northeasterly right-of-way line of Reams Road; thence run North 54'41'07" West along said Northeasterly right—of—way line, for a distance of 440.00 feet; thence departing said Northeasterly right—of—way line, run North 35"18"53" East, for a distance of 1000.00 feet; thence run North 54"41"07" West, for a distance of 1540.00 feet; thence run North 06 "32'20" West, for a distance of 393.84 feet; thence run North 00"07'11" West, for a distance of 880.00 feet; thence run South 89"52"49" West, for a distance of 1000.00 feet to a point on said Northeasterly right—of—way line of Reams Road; thence run Northerly along said Northeasterly right—of—way line the following courses and distances: run North 00°07°11" West, for a distance of 440.00 feet to a point of curvature of a curve, concave Southwesterly, having a radius of 204.08 feet; thence run Northwesterly along said curve, through a central angle of 89°56′53″, for an arc distance of 320.38 feet to a point of reverse curvature of a curve, concave Northeasterly, and having a radius of 174.84 feet; thence run Northwesterly along said curve, through a central angle of 90°46°44", for an arc distance of 277.01 to a point; thence run North 00°48'16" East, for a distance of 84.67 feet; thence departing said Northeasterly right-of-way line, run South 8911'37" East, for a distance of 1000.00 feet; thence run North 00'48'23" East, for a distance of 880.00 feet; thence run North 89"1'37" West, for a distance of 1000.00 feet to a point on aforesaid Easterly right—of—way line of Ficquette Road; thence run North 00"48'23" East along said Easterly right—of—way line, for a distance of 1029.30 feet; thence run North 03'55'00" West along said Easterly right—of—way line, for a distance of 70.94 feet to said Point of Beginning. Contains 311.698 acres more or less.



420 East Robinson Street Orlando, Florida 32801 * (407) 897-1443

SURVEYOR'S NOTES:

THIS IS NOT A SURVEY.
THIS SKETCH IS NOT VALID UNLESS SEALED WITH AN EMBOSSED SURVEYOR'S SEAL.
BEARINGS SHOWN HEREON ARE BASED ON THE SOUTH LINE OF THE SOUTHEAST 1/4 OF SECTION 35, TOWNSHIP 23
SOUTH, RANGE 27 EAST BEING ASSUMED AS S 89"59"47" E.

97256 JOB NO. CALCULATED BY: JLR 03/10/05 JLR / SM DATE: DRAWN BY:_ 1" = 1500 FEET SCALE: CHECKED BY:_ FIELD BY: BA / MC / JC / KH

LINE TABLE					
LINE	LENGTH	BEARING			
L1	489.22'	S 89'35'48" W			
L2	932.64	S 45'01'48" W			
L3	1119.05'	S 14'19'03" W			
L4	208.36'	S 06'48'04" E			
L5	393.99'	S 03'55'00" E			
L6	1005.84'	S 8911'37" E			
L7	481.08	N 00'48'23" E			
L8	1950.56'	S 89'56'27" E			
L9	79.46'	S 00°02'06" W			
L10	4102.89	S 00°00'08" W			
L11	1182.02	N 90'00'00" E			
L12	627.15'	S 06'24'22" W			
L13	1244.92'	S 13'19'26" W			
L14	233.29'	S 08'06'43" W			
L15	880.00'	N 54°41'07" W			
L16	30.47	S 3518'53" W			
L17	1000.00'	S 3518'53" W			
L18	440.00'	N 54'41'07" W			
L19	1000.00'	N 3518'53" E			
L20	1540,00'	N 54°41'07" W			
L21	393.84	N 06'32'20" W			
L22	880.00'	N 00'07'11" W			
L23	1000.00'	S 89°52'49" W			
L24	440.00'	N 00°07'11" W			
L25	84.67'	N 00°48'16" E			
L26	1000.00'	S 8911'37" E			
L27	880.00'	N 00'48'23" E			
L28	1000.00'	N 8941'37" W			
L29	1029.30'	N 00'48'23" E			
L30	70.94	N 03'55'00" W			

		CURVE T	ABLE		
CURVE	LENGTH	RADIUS	DELTA	BEARING	TANGENT BEARING
C1	136.56'	925.37	8'27'19"	S4915'28"W	S53'29'08"W
C2	291.44'	543.69	30'42'46"	S29'40'25"W	
C3	341.08	925.37	21'07'06"	S03°45'29"W	
C4	320.38'	204.08	89'56'53"	N45'05'37"W	
C5	277.01	174.84	90'46'44"	S44"40"42"E	



1420 East Röbinson Street Orlanda, Florida 32801 * (407) 897–1443

SURVEYOR'S NOTES:

THIS IS NOT A SURVEY.
THIS SKETCH IS NOT VALID UNLESS SEALED WITH AN EMBOSSED SURVEYOR'S SEAL.
BEARINGS SHOWN HEREON ARE BASED ON THE SOUTH LINE OF THE SOUTHEAST 1/4 OF SECTION 35, TOWNSHIP 23
SOUTH, RANGE 27 EAST BEING ASSUMED AS S 89'59'47" E.

JOB NO	97256	CALCULATED BY:	JLR
	03/10/05		
	1" = 1500 FEET		
	BA / MC / JC / KH		

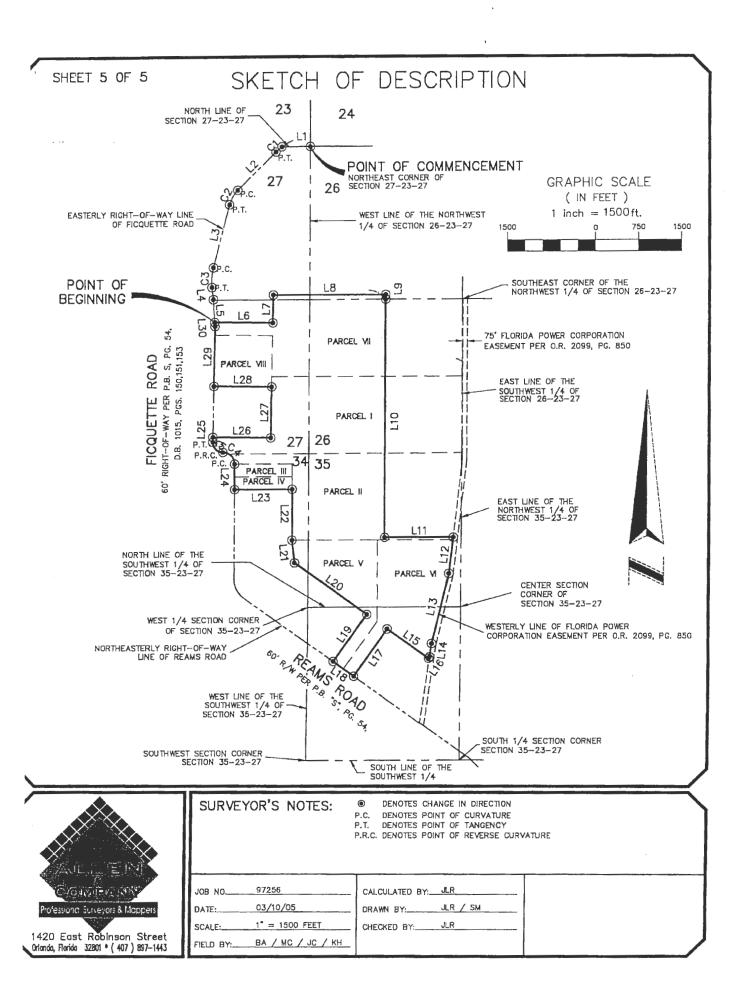


Exhibit "C" Legal descriptions and sketches of description for APF Lands (8 pages to follow)

LEGAL DESCRIPTION

A portion of land as described in Official Records Book 7966, Page 3272 as Recorded in the Public Records of Orange County, Florida. Said land being more particularly described as follows:

Commence at the northeast corner of Section 27, Township 23 South, Range 27 East; thence run along the North line of said Section 27, South 89° 33' 55" West, 490.43 feet to a point on the existing easterly right of way line of Ficquette Rood, as shown on the ORANGE COUNTY, FLORIDA, PUBLIC WORKS DEPARTMENT, RIGHT-OF-WAY ACQUISITION DIVISION, RIGHT OF WAY MAP, FICQUETTE ROAD, Project No. C.I.P. 5140, Dated: 10/29/2019 and as described within Deed Book 1015, Page 150 and Deed Book 1015, Page 153, Public Records of Orange County, Florida; thence leaving said North line, run the following seven courses along said existing easterly right of way line, originating at a point on a non-tangent curve concave southeasterly, having a radius of 925.37 feet, a central angle of 008° 27' 59" and a chord of 136.61 feet that bears South 49° 14' 44" West; thence along the arc of said curve a distance of 136.74 feet to the point of tangency; thence South 45° 00' 44" West, 930.56 feet to the point of curvature of a curve to the left, having a radius of 543.69 feet, a central angle of 030° 41' 37" and a chord of 287.79 feet that bears South 29° 39' 56" West; thence along the arc of said curve a distance of 291.26 feet to the point of tangency; thence South 14° 19' 07" West, 1119.08 feet to the point of curvature of a curve to the left, having a radius of 925.37 feet, a central angle of 020° 57' 09" and a chord of 336.51 feet that bears South 03° 50' 33" West; thence along the arc of said curve a distance of 338.40 feet to the point of tangency; thence South 06° 38' 02" East, 224.05 feet; thence South 03° 56' 01" East, 383.26 feet to a point on the boundary line of the land described within said Official Records Book 7966, Page 3272 also being the POINT OF BEGINNING; thence leaving said existing easterly right of way line, run along said boundary line, South 89° 11' 23" East, 89.38 feet to a point on the proposed easterly right of way line of said Figguette Road, per ORANGE COUNTY, FLORIDA. PUBLIC WORKS DEPARTMENT, RIGHT-OF-WAY ACQUISITION DIVISION, RIGHT OF WAY MAP, FICQUETTE ROAD, Project No. C.I.P. 5140, Dated: 10/29/2019; thence continue along said boundary line and proposed right of way, South 89° 11' 23" East, 10.01; thence leaving said boundary line, run the following four courses along said proposed easterly right of way line, originating on a non-tangent curve concave westerly; having a radius of 4663.66 feet, a central angle of 002° 58' 36" and a chord of 242.26 feet that bears South 00° 40' 21" East; thence along the arc of said curve a distance of 242.28 feet; thence South 00° 48' 57" West, 819.43 feet; thence South 89° 11' 03" East, 20.00 feet; thence South 00° 48' 57" West, 37.42 feet and returning to a point on said boundary line of the lands described within Official Records Book 7966, Page 3272; thence leaving said proposed easterly right of way line, run along said boundary line, North 89° 11' 23" West, 120.00 feet to the aforesaid existing easterly right of way line of Ficquette Road; thence the following two courses along said existing easterly right of way line, North 00° 48' 57" East, 1030.61 feet; thence North 03° 56' 01" West, 68.65 feet to the POINT OF BEGINNING.

Said parcel contains 2.533 acres, more or less.

NOTES

- 1. THE SKETCH OF DESCRIPTION IS NOT A SURVEY.
- THIS SKETCH AND DESCRIPTION IS NOT VALID WITHOUT THE ORIGINAL SIGNATURE AND SEAL OF THE FLORIDA LICENSED SURVEYOR AND MAPPER LISTED BELOW.
- THE LAND DESCRIPTION HEREON WAS WRITTEN BY THIS SURVEYOR AT THE DIRECTION OF THE CLIENT.
- BEARINGS SHOWN HEREON ARE BASED ON THE NORTH LINE OF SECTION 27, TOWNSHIP 23 SOUTH, RANGE 27 EAST, ORANGE COUNTY FLORIDA, BEING SOUTH 89°33'55" WEST. PER ORANGE COUNTY, FLORIDA, PUBLIC WORKS DEPARTMENT, RIGHT-OF-WAY ACQUISITION DIVISION, RIGHT OF WAY MAP, FICQUETTE ROAD. PROJECT NO. C.I.P. 5140, DATED: 10/29/2019.

CERTIFICATION

I HEREBY STATE THAT THIS SKETCH AND DESCRIPTION IS TRUE AND CORRECT TO THE BEST OF MY KNOWLEDGE AND BELIEF; AND THAT THIS SKETCH AND DESCRIPTION MEETS THE STANDARDS OF PRACTICE FOR FLORIDA SURVEYORS AND MAPPERS, AS SET FORTH IN CHAPTER 5J-17.05 OF THE FLORIDA ADMINISTRATIVE CODE, PURSUANT TO CHAPTER 472.027, FLORIDA STATUTES.

JAMES L. DIORIO

FLORIDA LICENSE NO. 6397

PROFESSIONAL SURVEYOR AND MAPPER

SECTION 27, TOWNSHIP 23 SOUTH, RANGE 27 EAST - ORANGE COUNTY, FLORIDA

Vanasse Hangen Brustlin, Inc.

Landmark Center Two 225 E. Robinson St., Suite 300 Orlando, FL 32801 407.839.4006 / FAX 407.839.4008 Licensed Business # 7153

DRAWN BY: C.A.P. CHECKED: E.J.D.

PROJECT # 61965.00 DRAWING: 61965.00 ROW 1.DWG

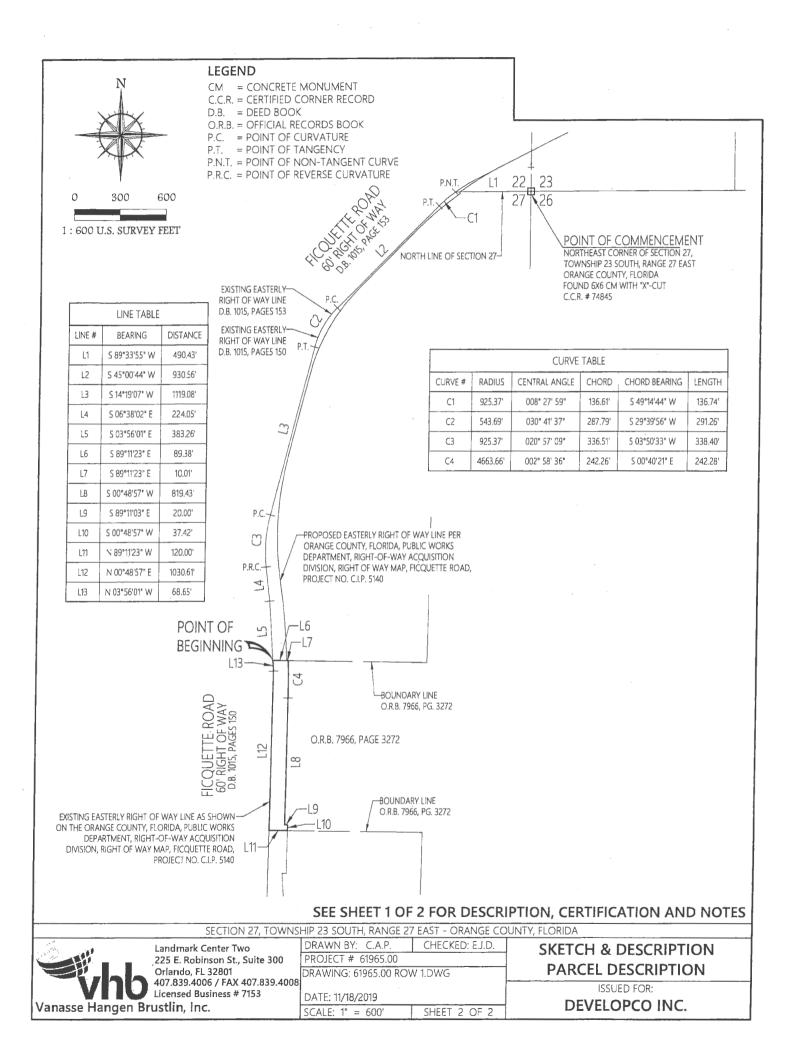
DRAWING DATE: 11/15/2019

SHEET 1 OF 2

SKETCH & DESCRIPTION PARCEL DESCRIPTION

ISSUED FOR:

DEVELOPCO INC.



LEGAL DESCRIPTION:

A portion of land as described in Official Records Book 7966, Page 3272 as Recorded in the Public Records of Orange County, Florida. Said land being more particularly described as follows:

Commence at the northeast corner of said Section 27, Township 23 South, Range 27 East; thence run along the North line of said Section 27, South 89° 33' 55" West, 490.43 feet to a point on the existing easterly right of way line of Ficquette Rood as shown on the ORANGE COUNTY, FLORIDA, PUBLIC WORKS DEPARTMENT, RIGHT-OF-WAY ACQUISITION DIVISION, RIGHT OF WAY MAP, FICQUETTE ROAD, Project No. C.I.P. 5140, Dated: 10/29/2019; and per Deed Book 1015, Page 150 and Deed Book 1015, Page 153, Public Records of Orange County, Florida; thence leaving said North line, run the following eight courses along said existing easterly right of way line, originating at a point on a non-tangent curve concave southeasterly, having a radius of 925.37 feet, a central angle of 008° 27' 59" and a chord of 136.61 feet that bears South 49° 14' 44" West; thence along the arc of said curve a distance of 136.74 feet to the point of tangency; thence South 45° 00' 44" West, 930.56 feet to the point of curvature of a curve to the left, having a radius of 543.69 feet, a central angle of 030° 41' 37" and a chord of 287.79 feet that bears South 29° 39' 56" West; thence along the arc of said curve a distance of 291.26 feet to the point of tangency; thence South 14° 19' 07" West, 1119.08 feet to the point of curvature of a curve to the left, having a radius of 925.37 feet, a central angle of 020° 57' 09" and a chord of 336.51 feet that bears South 03° 50' 33" West; thence along the arc of said curve a distance of 338.40 feet to the point of tangency; thence South 06° 38' 02" East, 224.05 feet; thence South 03° 56' 01" East, 451.91 feet; thence South 00° 48' 57" East, 1910.62 feet to a point on the boundary line of said Official Records Book 7966, Page 3272, also being the POINT OF BEGINNING; thence leaving said existing easterly right of way line, run along said boundary line, South 89° 11' 23" East, 214.76 feet to a point on the proposed easterly right of way line of said Figurette Road, per ORANGE COUNTY, FLORIDA, PUBLIC WORKS DEPARTMENT, RIGHT-OF-WAY ACQUISITION DIVISION, RIGHT OF WAY MAP, FICQUETTE ROAD, Project No. C.I.P. 5140, Dated: 10/29/2019; thence continuing along said boundary line and along said proposed right of way line, South 89° 11' 23" East, 18.31 feet to a point on a non-tangent curve concave northeasterly, having a radius of 1996.32 feet, a central angle of 002° 56' 36" and a chord of 102.55 feet that bears South 21° 06' 50" East; thence leaving said boundary line, run along said proposed right of way line and the arc of said curve a distance of 102.56 feet to a point on a non-tangent curve concave southwesterly, having a radius of 2148.73 feet, a central angle of 008° 07' 19" and a chord of 304.34 feet that bears South 17° 46' 45" East; thence along said proposed right of way line and the arc of said curve a distance of 304.60 feet to a point on the existing easterly right of way line of Reams Road as shown on said right of way map and per Plat Book 3, Page 85; thence leaving the proposed right of way line of said Ficquette Road, run the following three courses along the existing right of way line of Reams Road, being a point on a non-tangent curve concave southwesterly, having a radius of 204.08 feet, a central angle of 067° 47' 52" and a chord of 227.64 feet that bears North 56° 10' 04" West; thence along the arc of said curve a distance of 241.49 feet to the point of reverse curvature of a curve to the right, having a radius of 174.84 feet, a central angle of 090° 52' 57" and a chord of 249.16 feet that bears North 44° 37' 32" West; thence along the arc of said curve a distance of 277.33 feet to the point of tangency; thence North 00° 48' 57" East, 84.70 feet to the POINT OF BEGINNING.

Said parcel contains 1.642 acres, more or less.

NOTES:

- 1. THE SKETCH OF DESCRIPTION IS NOT A SURVEY.
- THIS SKETCH AND DESCRIPTION IS NOT VALID WITHOUT THE ORIGINAL SIGNATURE AND SEAL OF THE FLORIDA LICENSED SURVEYOR AND MAPPER LISTED BELOW.
- THE LAND DESCRIPTION HEREON WAS WRITTEN BY THIS SURVEYOR AT THE DIRECTION OF THE CLIENT.
- 4. BEARINGS SHOWN HEREON ARE BASED ON THE NORTH LINE OF SECTION 27, TOWNSHIP 23 SOUTH, RANGE 27 EAST, ORANGE COUNTY FLORIDA, BEING SOUTH 89°33'55" WEST. PER ORANGE COUNTY, FLORIDA, PUBLIC WORKS DEPARTMENT, RIGHT-OF-WAY ACQUISITION DIVISION, RIGHT OF WAY MAP, FICQUETTE ROAD, PROJECT NO. C.I.P. 5140, DATED: 10/29/2019.

CERTIFICATION

I HEREBY STATE THAT THIS SKETCH AND DESCRIPTION IS TRUE AND CORRECT TO THE BEST OF MY KNOWLEDGE AND BELIEF; AND THAT THIS SKETCH AND DESCRIPTION MEETS THE STANDARDS OF PRACTICE FOR FLORIDA SURVEYORS AND MAPPERS, AS SET FORTH IN CHAPTER 5J-17 OF THE FLORIDA ADMINISTRATIVE CODE, PURSUANT TO CHAPTER 472.027, FLORIDA STATUTES.

JAMES L. DIORIO

PROFESSIONAL SURVEYOR AND MAPPER

FLORIDA LICENSE NO. 6984

SECTION 27 & 34, TOWNSHIP 23 SOUTH, RANGE 27 EAST - ORANGE COUNTY, FLORIDA

Whb

Landmark Center Two 225 E. Robinson St., Suite 300 Orlando, FL 32801 407.839.4006 / FAX 407.839.4008 Licensed Business # 7153 DRAWN BY: C.A.P. PROJECT # 61965.00

DRAWING: ROW 2.DWG

CHECKED: EJ.D.

DRAWING DATE: 11/18/2019

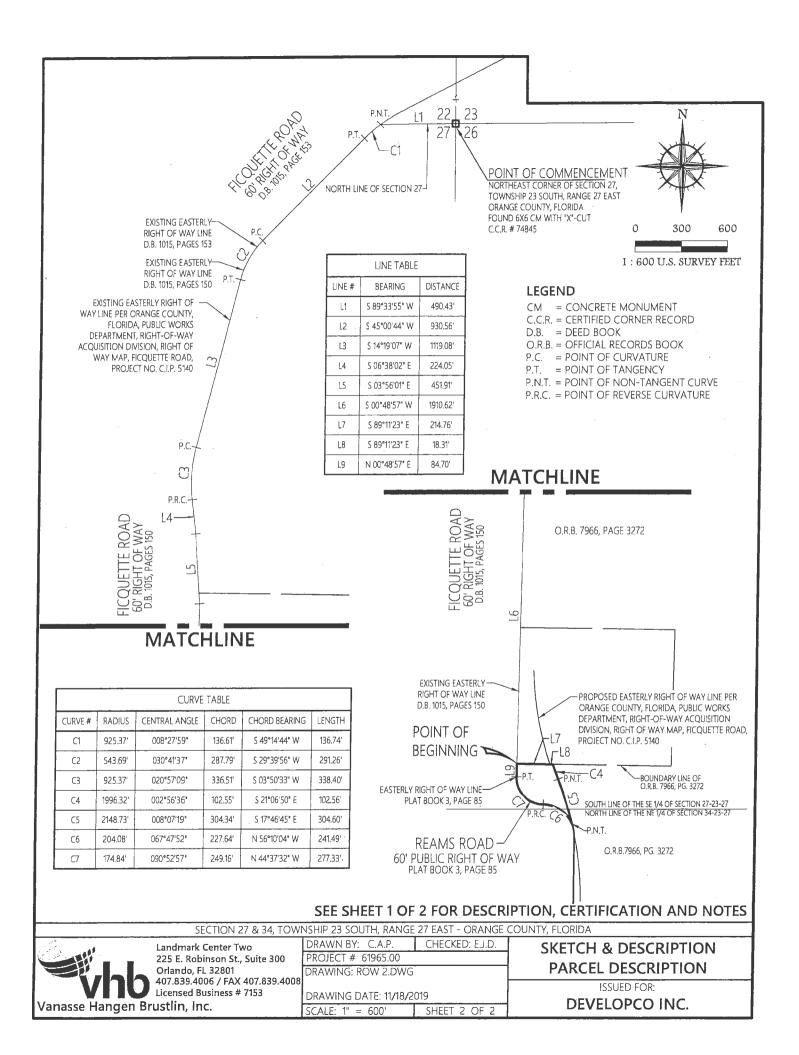
SHEET 1 OF 2

SKETCH & DESCRIPTION PARCEL DESCRIPTION

ISSUED FOR:

DEVELOPCO INC.

Vanasse Hangen Brustlin, Inc.



LEGAL DESCRIPTION:

A portion of land as described in Official Records Book 7966, Page 3272 as Recorded in the Public Records of Orange County, Florida. Said land being more particularly described as follows:

Commence at the Southwest corner of Section 35, Township 23 South, Range 27 East; thence along the West line of said Section 35, North 00° 08' 35" East, 2,026.54 feet to a point on the existing easterly right of way line of Reams Road as recorded in Plat Book 3, Page 85 of the Public Records of Orange County, Florida and also being shown on the ORANGE COUNTY, FLORIDA, PUBLIC WORKS DEPARTMENT, RIGHT-OF-WAY ACQUISITION DIVISION, RIGHT OF WAY IDENTIFICATION MAP, REAMS ROAD, Project No. Y-16-816-CH; thence leaving said West line, run along said existing easterly right of way line, South 54° 41' 07" East, 550.94 feet to a point on a boundary line of lands described within said Official Records Book 7966, Page 3272, also being the POINT OF BEGINNING; thence leaving said existing easterly right of way line, run along said boundary line, North 35° 18' 53" East, 50.00 feet to a point on the proposed easterly right of way line of Reams Road as shown on said RIGHT OF WAY IDENTIFICATION MAP; thence leaving said boundary line, run along said proposed easterly right of way line, South 54° 41' 07" East, 440.00 feet to a point on a boundary line of the lands described in said Official Records Book 7966, Page 3272; thence South 35° 18' 53" West, 28.69 feet to a point on the aforesaid existing easterly right of way line of Reams Road; thence leaving said proposed easterly right of way line, continue along said boundary line and run the following two courses along said existing easterly right of way line of Reams Road South 35° 18' 53" West, 21.31 feet; thence North 54° 41' 07" West, 440.00 feet to the POINT OF BEGINNING.

Said parcel contains 22,000 Square Feet, more or less.

NOTES:

- THE SKETCH OF DESCRIPTION IS NOT A SURVEY.
- THIS SKETCH AND DESCRIPTION IS NOT VALID WITHOUT THE ORIGINAL SIGNATURE AND SEAL OF THE FLORIDA LICENSED SURVEYOR AND MAPPER LISTED BELOW.
- 3. THE LAND DESCRIPTION HEREON WAS WRITTEN BY THIS SURVEYOR AT THE DIRECTION OF THE CLIENT.
- 4. BEARINGS SHOWN HEREON ARE ASSUMED AND BASED ON THE WEST LINE OF SECTION 35, TOWNSHIP 23 SOUTH, RANGE 27 EAST, ORANGE COUNTY FLORIDA, BEING NORTH 00°08'35" EAST. PER ORANGE COUNTY, FLORIDA, PUBLIC WORKS DEPARTMENT, RIGHT-OF-WAY ACQUISITION DIVISION, RIGHT OF WAY IDENTIFICATION MAP, REAMS ROAD, Project No. Y-16-816-CH, Dated: 6/2018

CERTIFICATION

I HEREBY STATE THAT THIS SKETCH AND DESCRIPTION IS TRUE AND CORRECT TO THE BEST OF MY KNOWLEDGE AND BELIEF; AND THAT THIS SKETCH AND DESCRIPTION MEETS THE STANDARDS OF PRACTICE FOR FLORIDA SURVEYORS AND MAPPERS, AS SET FORTH IN CHAPTER 5J-17 OF THE FLORIDA ADMINISTRATIVE CODE, PURSUANT TO CHAPTER 472.027, FLORIDA STATUTES

JAMES L. DIORIO

PROFESSIONAL SURVEYOR AND MAPPER

FLORIDA LICENSE NO. 6397

SECTION 35, TOWNSHIP 23 SOUTH, RANGE 27 EAST - ORANGE COUNTY, FLORIDA

Landmark Ce 225 E. Robins Orlando, FL 3 407.839.4006 Licensed Busi Vanasse Hangen Brustlin, Inc.

Landmark Center Two 225 E. Robinson St., Suite 300 Orlando, FL 32801 407.839.4006 / FAX 407.839.4008 Licensed Business # 7153

DRAWN BY: C.A.P. PROJECT # 61965.00

T # 61965.00

DRAWING: 61965.00 ROW 4-50 foot take DWG

DRAWING DATE: 12/30/2019

SHEET 1 OF 2

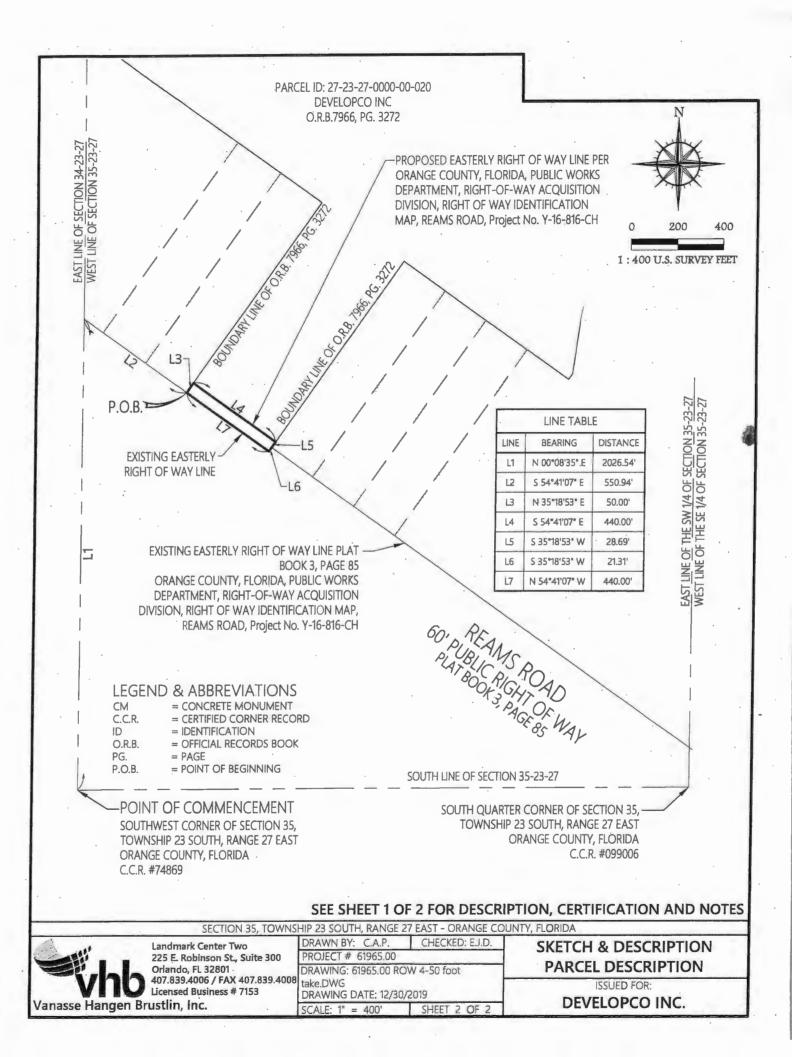
CHECKED: E.J.D.

SKETCH & DESCRIPTION PARCEL DESCRIPTION

DATE

ISSUED FOR:

DEVELOPCO INC.



LEGAL DESCRIPTION:

A portion of land as described in Official Records Book 7966, Page 3272 as Recorded in the Public Records of Orange County, Florida. Said land being more particularly described as follows:

Commence at the northeast corner of said Section 27, Township 23 South, Range 27 East; thence run along the North line of said Section 27, South 89° 33' 55" West, 490.43 feet to a point on the existing easterly right of way line of Ficquette Rood as shown on the ORANGE COUNTY, FLORIDA, PUBLIC WORKS DEPARTMENT, RIGHT-OF-WAY ACQUISITION DIVISION, RIGHT OF WAY MAP, FICQUETTE ROAD, PROJECT NO. C.I.P. 5140, DATED: 10/29/2019 and per Deed Book 1015 and per Page 150 and Deed Book 1015, Page 153 as recorded in the Public Records of Orange County, Florida; thence leaving said North line, run the following eight courses along said existing easterly right of way line, originating at a point on a non-tangent curve concave southeasterly, having a radius of 925.37 feet, a central angle of 008° 27' 59" and a chord of 136.61 feet that bears South 49° 14' 44" West; thence along the arc of said curve a distance of 136.74 feet to the point of tangency; thence South 45° 00' 44" West, 930.56 feet to the point of curvature of a curve to the left, having a radius of 543.69 feet, a central angle of 030° 41' 37" and a chord of 287.79 feet that bears South 29° 39' 56" West; thence along the arc of said curve a distance of 291.26 feet to the point of tangency: thence South 14° 19' 07" West, 1119.08 feet to the point of curvature of a curve to the left, having a radius of 925.37 feet, a central angle of 020° 57' 09" and a chord of 336.51 feet that bears South 03° 50' 33" West; thence along the arc of said curve a distance of 338.40 feet to the point of tangency; thence South 06° 38' 02" East, 224.05 feet; thence South 03° 56' 01" East, 451.91 feet; thence South 00° 48' 57" East, 1995.32 feet to a point on the existing easterly right of way line of Reams Road as shown on said right of way map and per Plat Book 3, Page 85; thence leaving the existing easterly right of way line of said Figurette Road, run along the existing easterly right of way line of Reams Road the following two courses, originating at a point of curvature of a curve to the left, having a radius of 174.84 feet, a central angle of 090° 52' 57" and a chord of 249.16 feet that bears South 44° 37' 32" East; thence along the arc of said curve a distance of 277.33 feet to the point of reverse curvature of a curve to the right, having a radius of 204.08 feet, a central angle of 086° 41' 07" and a chord of 280.14 feet that bears South 46° 43' 26" West; thence along the arc of said curve a distance of 308.76 feet to the POINT OF BEGINNING; said point being on the proposed easterly right of way line of said Reams Road, per ORANGE COUNTY, FLORIDA, PUBLIC WORKS DEPARTMENT, RIGHT-OF-WAY ACQUISITION DIVISION, RIGHT OF WAY MAP, FICQUETTE ROAD, PROJECT NO. C.I.P. 5140, DATED: 10/29/2019; thence leaving said easterly right of way line, run the following two courses along said proposed easterly right of way line, originating at a point on a non-tangent curve concave westerly, having a radius of 2148.73 feet, a central angle of 011° 47' 21" and a chord of 441.35 feet that bears South 06° 02' 15" East; thence along the arc of said curve a distance of 442.13 feet to the point of tangency; thence South 00° 08' 35" East, 12.12 feet; thence leaving said proposed right of way line, run South 89° 51' 25" West, 45.00 feet to a point on the aforementioned existing easterly right of way line of said Reams Road; thence the following two courses along said existing easterly right of way line of Reams Road, South 89° 51' 25" West, 30.00 feet; thence North 00° 08' 35" West, 439.56 feet to a point on a non-tangent curve concave westerly, having a radius of 204.08 feet, a central angle of 003° 15' 05" and a chord of 11.58 feet that bears North 01° 45' 20" West; thence along the arc of said curve a distance of 11.58 feet to the POINT OF BEGINNING.

Said parcel contains 13,698 square feet, more or less.

NOTES:

- 1. THE SKETCH OF DESCRIPTION IS NOT A SURVEY.
- THIS SKETCH AND DESCRIPTION IS NOT VALID WITHOUT THE ORIGINAL SIGNATURE AND SEAL OF THE FLORIDA LICENSED SURVEYOR AND MAPPER LISTED BELOW.
- THE LAND DESCRIPTION HEREON WAS WRITTEN BY THIS SURVEYOR AT THE DIRECTION OF THE CLIENT.
- 4. BEARINGS SHOWN HEREON ARE BASED ON THE NORTH LINE OF SECTION 27, TOWNSHIP 23 SOUTH, RANGE 27 EAST, ORANGE COUNTY FLORIDA, BEING SOUTH 89°33'55" WEST. PER ORANGE COUNTY, FLORIDA, PUBLIC WORKS DEPARTMENT, RIGHT-OF-WAY ACQUISITION DIVISION, RIGHT OF WAY MAP, FICQUETTE ROAD, PROJECT NO. C.I.P. 5140, DATED: 10/29/2019.

CERTIFICATION

I HEREBY STATE THAT THIS SKETCH AND DESCRIPTION IS TRUE AND CORRECT TO THE BEST OF MY KNOWLEDGE AND BELIEF; AND THAT THIS SKETCH AND DESCRIPTION MEETS THE STANDARDS OF PRACTICE FOR FLORIDA SURVEYORS AND MAPPERS, AS SET FORTH IN CHAPTER 5J-17 OF THE FLORIDA ADMINISTRATIVE CODE, PURSUANT TO CHAPTER 472.027, FLORIDA STATUTES.

JAMES L. DIORIO

FLORIDA LICENSE NO. 6984

PROFESSIONAL SURVEYOR AND MAPPER

2/6/20

DATE

SECTION 34, TOWNSHIP 23 SOUTH, RANGE 27 EAST - ORANGE COUNTY, FLORIDA

Landmark Ce 225 E. Robins Orlando, FL 3 407.839.4006 Licensed Busi Vanasse Hangen Brustlin, Inc.

Landmark Center Two 225 E. Robinson St., Suite 300 Orlando, Fl. 32801 407.839.4006 / FAX 407.839.4008 Licensed Business # 7153

DRAWN BY: C.A.P. CHECKED: E.J.D.
PROJECT # 61965.00
DRAWING: ROW 3.DWG

DRAWING DATE: 11/18/2019

SHEET 1 OF 2

SKETCH & DESCRIPTION PARCEL DESCRIPTION

ISSUED FOR:

DEVELOPCO INC.

