

ORANGE COUNTY

PLANNING DIVISION

2020-1 CONTINUED SMALL SCALE DEVELOPMENT AMENDMENTS

2010 - 2030 COMPREHENSIVE PLAN



BOARD OF COUNTY COMMISSIONERS

AUGUST 11, 2020 ADOPTION PUBLIC HEARING AGENDA ITEM J.15



PREPARED BY:

ORANGE COUNTY PLANNING, ENVIRONMENTAL AND DEVELOPMENT SERVICES

PLANNING DIVISION
COMPREHENSIVE PLANNING SECTION

2020 Interoffice Memorandum



August 11, 2020

TO:

Mayor Jerry L. Demings

-AND-

Board of County Commissioners (BCC)

FROM:

Alberto A. Vargas, MArch., Manager, Planning Divisi

THROUGH:

Jon V. Weiss, P.E., Director

Planning, Environmental, and Development Services Department

SUBJECT:

Adoption Public Hearings - 2020-1 Small-Scale Development Amendments and,

Where Applicable, Concurrent Substantial Change or Rezoning Requests

The 2020-1 **Small-Scale Development** Amendment and, where applicable, concurrent Rezoning Request, is scheduled for a BCC adoption public hearing on August 11, 2020. The adoption public hearing for one (1) of the 2020-1 Privately-Initiated Small-Scale Development Amendments (2020-1-S-5-1) was conducted before the Planning and Zoning Commission (PZC)/Local Planning Agency (LPA) on June 18, 2020. The report is also available under the Amendment Cycle section of the County's Comprehensive Planning webpage. See:

http://www.orangecountyfl.net/PlanningDevelopment/ComprehensivePlanning.aspx.

The 2020-1 Small-Scale Development Amendments scheduled for consideration on August 11, 2020 includes one (1) Privately-Initiated Future Land Use Map Amendment located in District 5 and includes a concurrent rezoning request. If the BCC adopts the proposed amendments, the Small-Scale Development Amendments will become effective 31 days after the public hearing, provided no challenges are brought forth for any of the amendments.

Any questions concerning this document should be directed to Alberto A. Vargas, MArch, Manager, Planning Division, at (407) 836-5802 or <u>Alberto.Vargas@ocfl.net</u> or Greg Golgowski, AICP, Chief Planner, Comprehensive Planning Section, at (407) 836-5624 or <u>Gregory.Golgowski@ocfl.net</u>.

AAV/mm

Enc: 2020-1 Small-Scale Development Amendments BCC Adoption Binder

c: Christopher R. Testerman, AICP, Assistant County Administrator

Joel Prinsell, Deputy County Attorney Erin Hartigan, Assistant County Attorney Whitney Evers, Assistant County Attorney Roberta Alfonso, Assistant County Attorney

Gregory Golgowski, AICP, Chief Planner, Planning Division Olan D. Hill, AICP, Assistant Manager, Planning Division

Eric P. Raasch, AICP, Planning Administrator, Planning Division

Read File

2020-1 SMALL-SCALE DEVELOPMENT

AMENDMENTS TO THE 2010-2030 COMPREHENSIVE PLAN BOARD OF COUNTY COMMISSIONERS ADOPTION BOOK

INTRODUCTION

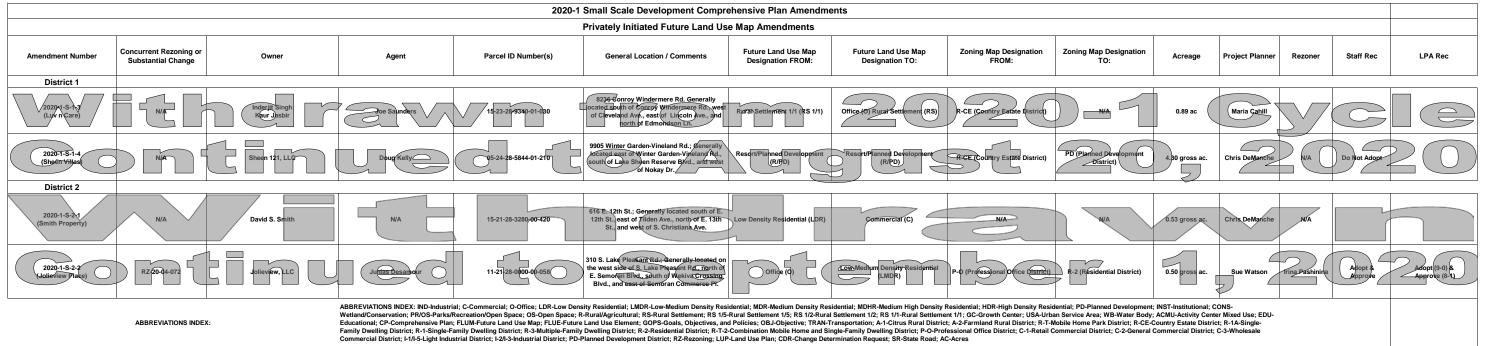
This is the Board of County Commissioners (BCC) adoption public hearing book for the proposed Second Small-Scale Development Amendments (2020-1) to the Future Land Use Map (FLUM) and Comprehensive Plan (CP). The adoption public hearings for one (1) of the 2020-1 Privately-Initiated Small-Scale Development Amendments (2020-1-S-5-1) was conducted before the Planning and Zoning Commission (PZC)/Local Planning Agency (LPA) on June 18, 2020.

Please note the following modifications to this report:

KEY TO HIGHLIGHTED CHANGES						
Highlight	Highlight When changes made					
Yellow	Following the LPA adoption public hearing (by staff)					

The 2020-1 Small-Scale Development Amendment scheduled for consideration on August 11 includes one (1) privately-initiated Future Land Use Map Amendment located in Districts 5 (2020-1-S-5-1) which has a concurrent rezoning request. If the BCC adopts the proposed amendments, the Small-Scale Development Amendments will become effective 31 days after the public hearing, provided no challenges are brought forth for any of the amendments.

Any questions concerning this document should be directed to Alberto A. Vargas, MArch, Manager, Planning Division, at (407) 836-5802 or Alberto.Vargas@ocfl.net or Greg Golgowski, AICP, Chief Planner, Comprehensive Planning Section, at (407) 836-5624 or Gregory.Golgowski@ocfl.net.



Pg. 1 of 3 2020-1 Small Scale Development Amendments - Summary Chart

2020-1 Small Scale Development Comprehensive Plan Amendments														
Privately Initiated Future Land Use Map Amendments														
Amendment Number	dment Number Concurrent Rezoning or Substantial Change Owner Agent Parcel ID Number(s) General Location / Comments Future Land Use Map Designation TO: FROM: Zoning Map Designation TO: Staff Reconstruction TO: Staff Rec											Staff Rec	LPA Rec	
District 3			,											
2020++5-3-1 (fka 2019-2-5-3-5) Celenza Property	RZ-20-04-032	Louis Celenza Louis Celenza	Louis Celenza	24-30-5240-07-071/072/073/074	G425, 6523, 6419, and 6445 Hoffner Ave.; Generally located porth of Hoffner Ave., east of Redditt Rd., south of Nassau Ive., and west of Volusia Dr.	Low-Medium Density Residential (LMDR)	Commercial (C)	A-2 (Farmland Rural District)	C-2 (General Commercial District)	6.06 gross ac	Maria Cahill	Sapho Vatel	2	
2020-1-S-3-2 (Valencia College Lane)	CDR-20-02-032	AC Five, LLC	Jon C. Wood	24-22-30-0000-00-005	8751 Valencia College Ln.; Generally located north of Valencia College Ln., west of SR 417, and east of John Wesley Wy.	Planned Development- Commercial (PD-C)	Planned Development-Medium-High Density Residential (PD-MHDR)	PD (Planned Development District) (Valencia College Lane PD/LUP)	PD (Planned Development District (Valencia College Lane PD/LUP)	7.83 gross ac.	Jennifer DuBois	Nicolas Thalmueller	Adopt	Adopt (9-0)
2020-1-S-3-3 (Carse Property)		Carse Limited Partnership 1	Rebecca Wilson	06-23-30-1432-02-010/030/041	1700 S. Bumby Ave.; Generally located on the West side of S. Bumby Ave., south of Henderson Dr., east of Cloverlawn Ave., and north of Carlton Dr.	Commercial (C) and Low-Medium Density Residential (LMDR)	Planned Development- Commercial/Medium Density Residential (PD-C/MDR)	N/A	N/A	1.74 gross ac.	Sue Watson			
District 5														
2020-1-S-5-1 (3210 Rouse Road Retail)	RZ-20-04-063	Olton Properties	StoryBook Holdings, LLC Jose Chaves, P.E.	09-22-31-0000-00-004	3370 Rouse Rd.; Generally located west of Rouse Rd., south of University Blvd., east of Hillmont Cr., and north of Buck Rd.	Medium Density Residential (MDR)	Commercial (C)	R-1A (Single-Family Dwelling District)	C-1 (Retail Commercial District)	5.61 gross/3.98 net developable ac.	Jennifer DuBois	James	Adopt and Approve subject to 2 restrictions	Adopt and Approve subj to 2 restrictions (7-0)
2020-1-S-6-2 (E. colental Sturdent Housing)	LUP-20-02-069	KMP Properties LLC; East Colonia Investments, LLC; and Cordner IV, LLC	Dustin Aukland/foll Brothers Apartment Living	23-22-31-0000(00-0(4/01)/074)	1272Z E. Colonial Dr.; Generally located north of E-Gelonial Dr., what of Bonneville Dr., and east of Challenger PKWy	Commercial (C) and Low-Medium Density Residential (LMDR)	Planned Development-High Density Regidential (PD-HDR) (Student Housing)	C> (Relail Commercial District) and R/2 (Residential District)	PD (Planned Development District) (E. Colonial Student Housing PD/LUP)	8.17 gross ac.	Jeanne DuBois	Nate Wicke	Aeropt and Approve	
District 6												ı I		
2020-1-S-6-1 Hudson Street Urban Nova	RZ-20-04-061	Primo Homes LLC	Nicholas Alix	25-22-28-4484-11-010; 25-22-28-4484-04-010										
			ABBREVIATIONS INDEX: IND-Industrial; (C-Commercial; O-Office; LDR-Low Dens	sity Residential; LMDR-Low-Medium Density Residential; LMDR-Low-Medium Density Residence (-Rural/Agricultural: RS-Rural Settlement: RS 1/5-F	dential; MDR-Medium Density Res	sidential; MDHR-Medium High Density F	Residential; HDR-High Density Resident	lential; PD-Planned Development	; INST-Institutional; C	ONS-			

ABBREVIATIONS INDEX:

ABBREVIATIONS INDEX: IND-Industrial; C-Commercial; O-Office; LDR-Low Density Residential; LMDR-Medium Density Residential; MDR-Medium Density Residential; MDR

2001-1 Small Scale Development Amendments - Summary Chast

				2020-1	Small Scale Development Comp	rehensive Plan Amendme	ents							
					Privately Initiated Future Land U	Ise Map Amendments								
Amendment Number	Concurrent Rezoning or Substantial Change	Owner	Agent	Parcel ID Number(s)	General Location / Comments	Future Land Use Map Designation FROM:	Future Land Use Map Designation TO:	Zoning Map Designation FROM:	Zoning Map Designation TO:	Acreage	Project Planner	Rezoner	Staff Rec	LPA Rec
				2020-1	Small Scale Development Comp	rehensive Plan Amendme	ents							
					Staff Initiated Comprehensive P	lan Text Amendments								
Amendment Number Sponsor Description of Proposed Changes to the 2010-2030 Comprehensive Plan (CP) Project Planner Rezoner					Staff Rec	LPA Rec								
2020-1-S-	2020-1-S-FLUE-1 Planning Division Text amendment to Future Land Use Element Policy FLU8.1.4 establishing the maximum densities and intensities for proposed Planned Developments within Orange County (2020-1-S-3-2) Jennifer DuBois N/A Adopt							Adopt	Adopt (8-0)					
2020-15-FLUE-2 Flanning-Division							Adopt (7-0)							
	ABBREVIATIONS INDEX: IND-Industrial; C-Commercial; O-Office; LDR-Low Density Residential; MDR-Medium Density Residential; MDR-Medium High Density Residential; HDR-High Density Residential; PD-Planned Development; INST-Institutional; CONS-Wetland/Conservation; PR/OS-Parks/Recreation/Open Space; OS-Open Space; R-Rural/Agricultural; RS-Rural Settlement 1/5; RS 1/2-Rural Settlement 1/1; GC-Growth Center; USA-Urban Service Area; WB-Water Body; ACMU-Activity Center Mixed Use; EDU-Educational; CP-Comprehensive Plan; FLUE-Future Land Use Rap; FLUE-Future Land Use Rap; FLUE-Future Land Use Report Plan; FLUE-Future Land Use Rap; FLUE-Future Lan													

2020-1 Small Scale Development Amendments - Summary Chart

TABLE OF CONTENTS

SN	IALL	-SCALE DEVELOPMENT AMENDMENTS	
		ately-initiated Small Scale Development Future licable, Concurrent Substantial Change or Rezo	e Land Use Map (FLUM) Amendments and Where oning Requests
	Ame	endment	Page
	2.	Amendment 2020-1-S-5-1	15
		and	
		Rezoning RZ-20-04-063	
Ord	dinai	nce	Tab 3
			Tab 4
Fac	ilitie	es Analyses	Tab 5
			Tab 6
-	. .		T.1. T



Applicant/Owner:

Jose Chaves, P.E., StoryBook Holdings, LLC / Olton Properties

Location:

3370 Rouse Road; generally located west of Rouse Road, south of University Boulevard, north of Buck Road, and east of the Little Econlockhatchee River.

Existing Use:

Undeveloped land

Parcel ID Numbers:

09-22-31-0000-00-004

Tract Size:

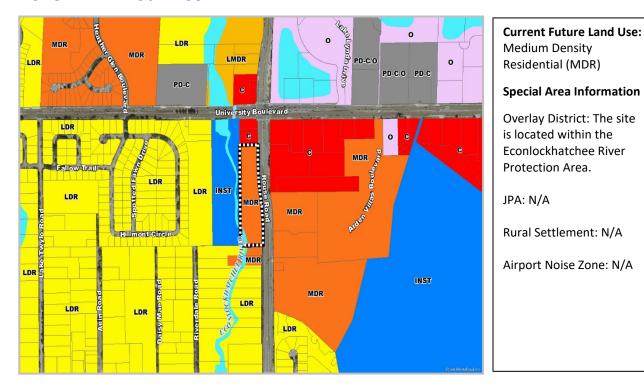
5.61 gross/4.21 net developable acres

	following meetings and h	earings have been held for this	Project Information
Report/Public Hearing		Outcome	Request: Medium Density Residential (MDR) to Commercial (C)
✓	An informational video presentation was made available to the public on June 4, 2020.	A virtual community meeting was held June 16, 2020, with one attendee, who expressed support for the project.	Proposed Development Program: Up to 15,000 square feet of C-1 (Retail Commercial District) uses
√	Staff Report	Recommend adoption of the proposed amendment and approval of the concurrent rezoning request, subject to two (2) restrictions	Concurrent Rezoning: Case RZ-20-04-063 R-1A (Single-Family Dwelling District) to C-1 (Retail Commercial District)
~	LPA Adoption Hearing June 18, 2020	Recommend adoption (7-0)	Public Facilities and Services: Please see the Public Facilities & Services Appendix for specific analysis of each public facility.
✓	PZC Rezoning Hearing June 18, 2020	Recommend approval, subject to two (2) restrictions (7-0)	Environmental: Conservation Area Determination CAD-19-11-171 was issued May 15, 2020, and expires May 15, 2025. The site consists of 4.21 upland acres and 1.40
	BCC Adoption Hearing	August 11, 2020	acres of wetlands and surface water. No wetland impacts are proposed. However, the applicant is requesting to impact a portion of the required 50-foot average upland
	BCC Rezoning Hearing	August 11, 2020	buffer. Conservation Area Impact (CAI) Permit application CAI-20-06-040 is undergoing EPD review. Utilities: The site is located in Orange County Utilities' (OCU's) potable water and wastewater service areas. Reclaimed water is presently unavailable.

SITE AERIAL



FUTURE LAND USE – CURRENT



Current Future Land Use: Medium Density

Residential (MDR)

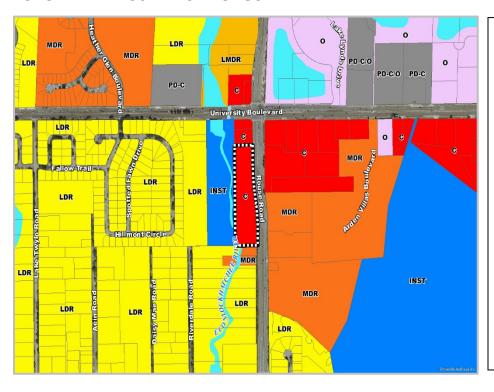
Overlay District: The site is located within the Econlockhatchee River Protection Area.

JPA: N/A

Rural Settlement: N/A

Airport Noise Zone: N/A

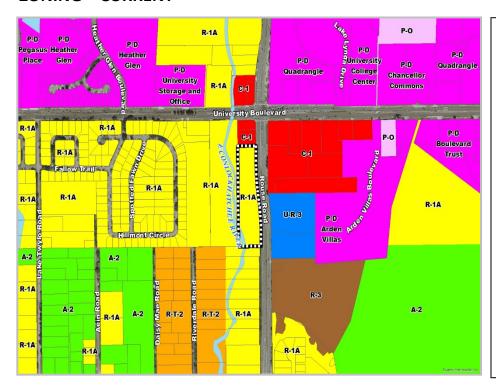
FUTURE LAND USE – AS PROPOSED



Proposed Future Land Use:

Commercial (C)

ZONING – CURRENT



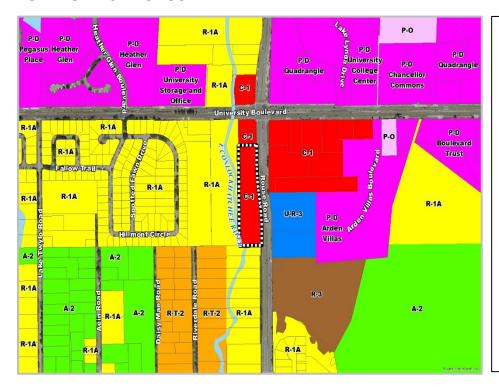
Zoning: R-1A (Single-Family Dwelling District)

Existing Uses:

- N: Orange County retention pond
- S: Single-family homesite/woods
- E: The Bridge at Orlando (assisted living community), Life Care Center of Orlando (skilled nursing and rehabilitation facility), University Court (office complex), and Speedway gas station/ convenience store W: Little

W: Little
Econlockhatchee River
and wetlands

ZONING – AS PROPOSED



Proposed Zoning: C-1 (Retail Commercial District)

Staff Recommendations

If the requested Comprehensive Plan amendment is adopted, the Board will then need to take action on the proposed rezoning. These items need to be addressed as two separate motions by the Board. Below are the staff recommendations for each of these items.

- 1. **COMPREHENSIVE PLAN AMENDMENT:** Make a finding of **consistency** with the Comprehensive Plan (see Future Land Use Element Goal FLU2; Objective FLU8.2; Policies FLU1.1.5, FLU1.4.4, FLU1.4.6, and FLU8.2.1; and Neighborhood Element Objective N1.1), determine that the amendment is in compliance, and **ADOPT** Amendment 2020-1-S-5-1, Medium Density Residential (MDR) to Commercial (C).
- 2. **REZONING:** Make a finding of **consistency** with the Comprehensive Plan (see Future Land Use Element Goal FLU2; Objective FLU8.2; Policies FLU1.1.5, FLU1.4.4, FLU1.4.6, and FLU8.2.1; and Neighborhood Element Objective N1.1) and **APPROVE** Rezoning Case RZ-20-04-063, R-1A (Single-Family Dwelling District) to C-1 (Retail Commercial District), subject to the following two (2) restrictions:
 - 1. Billboards and pole signs shall be prohibited.
 - 2. The following C-1 (Retail Commercial District) uses shall be prohibited:
 - a. Gas stations and automobile service stations;
 - b. Automotive lube shops;
 - c. Carwashes;
 - d. Laundry plants, processing of laundry and dry cleaning, and dry cleaning plants.

Analysis

1. Background and Development Program

The applicant, Jose Chaves, is seeking to change the Future Land Use Map (FLUM) designation of the 5.61-acre subject property, presently undeveloped, from Medium Density Residential (MDR) to Commercial (C). In conjunction with this proposed FLUM amendment, the applicant has applied for a rezoning of the site (Case RZ-20-04-063) from R-1A (Single-Family Dwelling District) to C-1 (Retail Commercial District). If both requests are approved, it is the intent of the prospective developer, B&B Capital, to develop up to 15,000 square feet of commercial space, with uses limited to those permitted in the C-1 zoning district, the least intense of the County's commercial categories.

As shown in the site visit and aerial photographs, the property is comprised of upland vegetation and forested wetlands, with the Little Econlockhatchee River flowing through the southwest corner of the site. On May 15, 2020, the Orange County Environmental Protection Division (EPD) issued Conservation Area Determination CAD-19-11-171, with an expiration date of May 15, 2025. The CAD established the presence of 4.21 upland acres and 1.40 acres of wetlands and surface water on the property. Due to the site's location in the Econlockhatchee River Protection Area, wetlands designated Class I or II require the maintenance of an upland buffer with an average width of fifty (50) feet and a minimum width of twenty-five (25) feet, pursuant to Section 15-442(f) of the Orange County Code. In the informational video provided for public viewing in lieu of a traditional community meeting, the applicant included a proposed site plan for the multi-tenant commercial project, attached to this staff report as Exhibit "A". While the applicant has pledged that there will be no impacts to the Little Econlockhatchee River, the onsite wetlands, or the required 25-foot minimum upland buffer—as depicted on the site plan and noted in the presentation—he intends to seek approval for 10,841 square feet of impacts to the 50-foot average upland buffer and 7,173 square feet

of onsite mitigation. Staff emphasizes that the applicant's proposed impacts to the 50-foot average upland buffer and corresponding onsite mitigation will necessitate the approval of a Conservation Area Impact (CAI) Permit. The applicant has submitted a CAI Permit application, CAI-20-06-040, currently undergoing review by EPD's Environmental Permitting and Compliance Section. Although supportive of the requested amendment and rezoning and the applicant's intent to subsequently develop a commercial center oriented toward Rouse Road, away from the Little Econlockhatchee River and its wetland system, staff stresses that the applicant's site plan is considered speculative at this point.

In recognition of the subject property's environmental sensitivity, staff recommends the placement of two restrictions on the proposed rezoning. In addition to a recommended prohibition of billboards and pole signs on the site, staff recommends the prohibition of the following land uses, which—although permitted in the C-1 zoning district—could prove detrimental to the river and its wetland system: (a) gas stations and automobile service stations; (b) automotive lube shops; (c) carwashes; and (d) laundry plants, processing of laundry and dry cleaning, and dry cleaning plants.

Community Meeting

A Public Information Presentation, in lieu of a traditional community meeting, was provided to the public on June 4, 2020, and was available for viewing until June 17, 2020. This video consisted of a staff-prepared presentation, followed by a presentation created by the applicant. The Public Information Presentation was viewed 62 times, with staff receiving 14 feedback forms from viewers: 12 expressing opposition to the project, one supportive, and one neutral. In addition, staff received two email messages from area residents opposing the project. Those in opposition expressed concern about the project's potential negative impacts to the Little Econlockhatchee River and its surrounding wetlands, incompatibility with neighboring residential development, and traffic and congestion on area roads. Others in opposition stated that additional commercial space is not needed in this area of the County and that the project would exacerbate the problem of urban sprawl.

The Public Information Presentaion was followed by a virtual community meeting held on June 16, 2020. One area resident, who expressed support for the the proposed commercial development, participated in the virtual meeting.

2. Project Analysis

Consistency

The proposed FLUM Amendment and associated rezoning request appear to be **consistent** with the applicable Goals, Objectives, and Policies of the Orange County Comprehensive Plan. As discussed above, the applicant is proposing to develop a 15,000-square-foot multi-tenant commercial center on a vacant infill site within the County's Urban Service Area Boundary. If these two applications are approved, uses will be limited to those permitted under the C-1 zoning classification, the least intense of the County's commercial categories, with the exception of the staff-recommended prohibited uses.

Staff notes that under the subject property's present MDR future land use designation, which allows development at a maximum density of twenty (20) dwelling units per net acre, up to 79 residential units could potentially be constructed on the site's 4.21 upland acres, provided the property was rezoned to a residential classification consistent with the MDR designation. Staff believes that the proposed commercial project, oriented toward Rouse Road, away from the Little Econlockhatchee River and its wetland system, would be preferable to a 79-unit residential development. Staff emphasizes, though, that the applicant's proposed impacts to the required 50-foot average upland

buffer and associated onsite mitigation will require the approval of his CAI Permit application, CAI-20-06-040, and that his site plan is conceptual at this time

Staff finds this proposal consistent with **Future Land Use Element Goal FLU2**, which states that Orange County will encourage urban strategies such as infill development, coordinated land use and transportation planning, and mixed-use development, which promote efficient use of infrastructure, compact development, and an urban experience with a range of choices and living options. In the same vein, staff finds the request consistent with **Policy FLU1.1.5**, which encourages mixed-use development, infill development, and transit-oriented development to promote compact urban form and efficiently use land and infrastructure in the Urban Service Area.

The requested amendment and rezoning petition also appear consistent with Policy FLU1.4.6, which states that the County is seeking more integrated forms of commercial and non-residential development, including vertical mixed-use design and complementary land uses in close proximity to one another. As shown on the aerial photograph, the subject property is located immediately south of the intersection of two major collector roadways, Rouse Road and University Boulevard, in an area characterized by a mix of commercial, office, and community facility uses, and residential development with a variety of housing types, including single-family subdivisions, large residential homesites, assisted living communities, and multi-family complexes. The site is bordered to the north by an Orange County stormwater retention pond, while The Bridge at Orlando (an assisted living development), Life Care Center of Orlando (a skilled nursing and rehabilitation facility), University Court (a professional office complex), and a Speedway gas station/convenience store lie to the east of property, on the opposite side of Rouse Road. Development of a commercial infill project would be a logical use of the 5.61-acre site, as the parcel's environmental constraints, geometry, and location along a major collector road render it—in staff's opinion—more suitable for non-residential, rather than residential, activity. Staff believes the desired 15,000 square feet of commercial space would prove compatible with the existing development pattern, as it would serve the neighboring residential population and the employees and customers of the various offices and businesses in the surrounding area, while avoiding impacts to the Little Econlockhatchee River and surrounding wetlands.

Furthermore, staff finds the request consistent with **Policy FLU1.4.4**, which states that the disruption of residential areas by poorly located and designed commercial activities shall be avoided, and **Neighborhood Element Objective N1.1**, which establishes that Orange County shall ensure that future land use changes are compatible with or do not adversely impact existing or proposed neighborhoods. While the Summer Woods single-family residential subdivision lies to the west of the subject property, it is buffered by its stormwater retention pond, the Little Econlockhatchee River, and the river's wetland system. Likewise, the large residential homesites to the south of the site, oriented toward Riverdale Road, are separated from the subject property by the Little Econlockhatchee River—which bisects each lot—and their heavily-wooded rear yards, which line Rouse Road. To further ensure compatibility with neighboring residential development, the proposed project will undergo commercial plans review if the two applications are approved, during which such issues as buffering, landscaping, stormwater retention, access management, parking, lighting, and architectural design will be addressed in detail.

Staff notes the proposed 15,000 square feet of commercial development, if approved, will use infrastructure that is already in place. Per Orange County Utilities (OCU), potable water and wastewater service will be furnished by OCU, with no facility improvements necessary to maintain level of service standards. Moreover, the multi-tenant project would use the existing transportation network, which serves pedestrians and bicyclists, as well as automobile drivers. The property is located immediately south of the signalized intersection of Rouse Road and University Boulevard.

Crosswalks extend across Rouse and University, and sidewalks are in place along both sides of the two roads to help ensure the safety of pedestrians. Furthermore, there are signed bicycle lanes along both sides of Rouse Road that link to the Little Econ Greenway to the south. Rouse Road, however, is not currently served by transit, although there are multiple LYNX bus stops along both sides of University Boulevard.

Compatibility

The requested FLUM Amendment and rezoning appear to be **compatible** with the development trend of the surrounding area. **Future Land Use Element Objective FLU8.2** states that compatibility will continue to be the fundamental consideration in all land use and zoning decisions, while **Policy FLU8.2.1** requires land use changes to be compatible with the existing development pattern and development trends in the area. As discussed earlier, the subject property is located in an urban area characterized by a mix of commercial, office, residential, and community facility uses. It is staff's belief that the proposed 15,000 square feet of commercial development will provide additional convenience retail, dining, and/or service options for the diverse neighboring residential population and the employees and customers of the various offices and businesses in the surrounding area.

As discussed previously, the applicant has pledged that his project will not result in impacts to the Little Econlockhatchee River, the onsite wetlands, or the required 25-foot minimum upland buffer, adding that his proposed impacts to the required 50-foot average upland buffer and associated onsite mitigation will be done in accordance with the conditions of his Conservation Area Impact (CAI) Permit, if ultimately approved. The applicant's intent to orient the commercial center toward Rouse Road, away from the river and its surrounding wetlands, will help protect these natural resources while simultaneously maintaining the natural buffer that separates the site from the neighboring residential activity to the west. In addition, staff recommends the imposition of a rezoning restriction prohibiting gas stations and automobile service stations; automotive lube shops; carwashes; and laundry plants, processing of laundry and dry cleaning, and dry cleaning plants—uses which could prove detrimental to the river and its wetland system.

Staff believes the project, if ultimately designed and constructed with a sensitivity toward the Little Econlockhatchee River, could contribute to the County's larger goals of protecting and conserving its natural resources, promoting infill and compact urban form within the Urban Service Area, efficiently using existing infrastructure, reducing trip lengths, and encouraging accessibility via multiple modes of transportation. Staff, therefore, recommends adoption of this requested amendment and approval of the concurrent rezoning petition, subject to the two restrictions in this staff report.

Division Comments

Environmental Protection Division.

Planning Division Note: Subsequent to the receipt of the comments below, Conservation Area Determination CAD-19-11-171 was completed. On May 15, 2020, the Environmental Protection Division (EPD) issued CAD-19-11-171, with an expiration date of May 15, 2025. The CAD established that the 5.61-acre subject parcel is comprised of 4.21 upland acres and 1.40 acres of wetlands and surface water (the portion of the Little Econlockhatchee River that flows through the southwest corner of the site). The applicant has submitted a CAI Permit application, CAI-20-06-040, currently undergoing review by EPD's Environmental Permitting and Compliance Section.

February 7, 2020, EPD Comments:

Wetlands connected to the Little Econlockhatchee River are located onsite. Conservation Area Determination application CAD-19-11-171 was submitted for this project, and it is in progress. The CAD must be completed, with a certified wetland boundary survey approved by EPD, in accordance with Orange County Code Chapter 15, Article X, Wetland Conservation Areas, prior to approval of this amendment application.

Until wetland permitting is complete, the net developable area is uncertain, but is estimated at less than four (4) acres. The net developable area is the gross area less the wetlands and surface waters area. The buildable area is the net developable area less protective buffer areas required to prevent adverse secondary impacts. The applicant is advised not to make financial decisions based upon development within the wetland or the upland protective buffer areas. Any plan showing development in such areas without Orange County and other jurisdictional governmental agency wetland permits is speculative and may not be approved.

Per Comprehensive Plan Policy FLU1.1.2 C., density and floor area ratio (FAR) calculations are determined by dividing the total number of units and the square footage by the net developable area. In order to include Class I, II and III conservation areas in the density and FAR calculations, the parcels shall have an approved Conservation Area Impact (CAI) Permit from EPD, in addition to an approved CAD. Approval of this request does not authorize any direct or indirect conservation area impacts.

This project site is located within the geographical limits of the Econlockhatchee River Protection Ordinance. Basin-wide regulations apply, per Orange County Code Chapter 15, Article XI, Section 15-442. The basin-wide regulations include, but are not limited to, wetlands and protective buffers, wildlife habitat, stormwater management, and landscaping with native plant species. Within the Econ protection area, wetlands designated as Class I or II require a 50-foot-wide average upland buffer, and impacts require approval from the Orange County Board of County Commissioners.

Development of the subject property shall comply with all state and federal regulations regarding wildlife and plants listed as imperiled (endangered, threatened, or species of special concern). The applicant is responsible for determining the presence of listed species and obtaining any required habitat permits from the U.S. Fish and Wildlife Service (USFWS) and/or the Florida Fish & Wildlife Conservation Commission (FWC).

All development is required to treat stormwater runoff for pollution abatement purposes. Discharge that flows directly into wetlands or surface waters without pretreatment is prohibited. Please refer to Orange County Code Sections 30-277 and 30-278.

Transportation Planning Division: The Transportation Planning Division's trip generation analysis indicates that the development of up to 79 dwelling units under the subject property's current MDR future land use designations will generate 81 p.m. peak hour trips. The proposed development of up to 15,000 square feet of commercial space under the requested Commercial future land use designation is projected to generate 75 new p.m. peak hour trips, resulting in a net decrease of 6 p.m. peak hour trips. The project would not, therefore, impact area roadways.

Based on the County's Concurrency Management System Database, not all roadways within the project impact area operate at acceptable levels of service, and capacity is not available to be encumbered.

The subject property is located adjacent to Rouse Road, a four-lane Urban Class I road. Based on the Concurrency Management System database dated October 28, 2019, this roadway currently operates at Level of Service C, and capacity is available to be encumbered. Some other roadway segments

within the project's impact area do not operate at acceptable levels of service. This information is dated and is subject to change.

Based on the Concurrency Management System database dated October 28, 2019, the following roadway segment is operating below the adopted level of service standard within the project's impact area: University Boulevard from Dean Road to Rouse Road. Likewise, this information is dated and subject to change.

Background traffic was developed based on the 2% annual growth rate, in accordance with historical AADT within the project's impact area. Committed trips were used if they exceed background traffic volumes developed with annual growth rates to account for growth in the area.

Analysis of short-term (5-year) conditions indicates that the following roadway segment is projected to fail, in addition to the previously-mentioned segment: University Boulevard from Rouse Road to Alafaya Trail.

Per Transportation Planning, the deficiencies on these roadway segments will occur with and without the addition of the proposed project trips.

Transportation Planning's analysis of the future roadway network indicates that there are no road agreements, planned and programmed roadway improvements, or right-of-way requirements associated with this proposed project site.

Transportation Planning notes that the subject property is not located within the County's Alternative Mobility Area (AMA). In addition, the subject property is not located along a backlogged/constrained facility or multimodal corridor.

Final permitting of any development on this site will be subject to review and approval under the capacity constraints of the County's Transportation Concurrency Management System. Such approval will not exclude the possibility of a proportionate share payment in order to mitigate any transportation deficiencies. Finally, to ensure that there are no revisions to the proposed development beyond the analyzed use, the land use will be noted on the County's Future Land Use Map or as a text amendment to the Comprehensive Plan.

Utilities Engineering Division: The subject parcel lies within Orange County Utilities' (OCU's) potable water, wastewater, and reclaimed water service areas. Per OCU, a 24-inch water main is located within the Rouse Road right-of-way. In regard to wastewater, a 20-inch forcemain is in place within the Rouse Road right-of-way, approximately 500 feet south of the property, and there is a 30-inch gravity main within the Rouse Road right-of-way. Reclaimed water, however, is currently unavailable in the vicinity of the site. OCU has informed staff that no improvements to County facilities to maintain current level of service (LOS) standards are needed at this time.

Schools: Orange County Pubic Schools (OCPS) did not comment on this case, as it does not involve an increase in residential units or density.

3. Rezoning Request Analysis

SITE DATA

Adjacent Zoning N: C-1 (Retail Commercial District) (1967)

E: UR-3 (University Residential District) (1972) and C-1 (Retail

Commercial District) (1982)

W: R-1A (Single-Family Dwelling District) (1964)

S: R-1A (Single-Family Dwelling District) (1967)

Adjacent Land Uses N: Undeveloped land (County stormwater retention pond)

E: Nursing home, assisted living community, and professional

office complex

W: Undeveloped land (Little Econlockhatchee River)

S: Undeveloped land

APPLICABLE C-1 (RETAIL COMMERCIAL DISTRICT) DEVELOPMENT STANDARDS

Minimum Lot Area: 6,000 square feet

Minimum Lot Width: 80 feet (on major streets, see Article XV)

60 feet (on all other streets)

Maximum Building Height: 50 feet (35 feet within 100 feet of all residential districts)

Minimum Floor Area: 500 square feet

Minimum Building Setbacks

Front: 25 feet (on major streets, see Article XV)

Rear: 20 feet

Side: 0 feet (15 feet when abutting residential districts)

Side (Street): 15 feet

PERMITTED USES

The intent and purpose of this C-1 (Retail Commercial District) are as follows: This district is comprised of lands and structures used primarily for the furnishing of select commodities and services at retail. This district is encouraged:

- (1) At intersections of collectors and/or arterials;
- (2) Where it will not direct commercial traffic through residential districts;
- (3) Where adequate public facilities and services are available, as defined in the Comprehensive Plan;
- (4) Where compatible with adjacent areas or where buffers can be provided to ensure compatibility; and
- (5) To a limited extent, in Rural Settlements throughout the County to meet the needs of an identified community or in Growth Centers, as defined in the Comprehensive Plan.

Specific uses shall be identified by the letter "P" in the use table set forth in Section 38-77 of the Orange County Code.

SPECIAL INFORMATION

Rural Settlement

The subject property is not located within a Rural Settlement.

Joint Planning Area (JPA)

The subject property is not located within a JPA.

Overlay District Ordinance

The subject property is located within the Econlockhatchee River Protection Area.

Airport Noise Zone

The subject property is not located within an Airport Noise Zone.

Water / Wastewater / Reclaimed Water

Existing service or provider

Water: Orange County

Wastewater: Orange County

Reclaimed Water: Orange County (currently unavailable)

Schools

Orange County Pubic Schools (OCPS) did not comment on this case, as it does not involve an increase in residential units or density.

Parks and Recreation

Orange County Parks and Recreation did not comment on this case, as it does not involve an increase in residential units or density.

Code Enforcement

No code enforcement, special magistrate, or lot cleaning issues on the subject property have been identified.

Neighborhood Services

Orange County Neighborhood Services did not comment on this case.

Specific Project Expenditure Report and Relationship Disclosure Forms

The original Specific Project Expenditure Report and Relationship Disclosure Form are currently on file with the Planning Division.

State of Florida Notice

Pursuant to Section 125.022, Florida Statutes, issuance of this development permit by the County does not in any way create any rights on the part of the applicant to obtain a permit from a state or federal agency and does not create any liability on the part of the County for issuance of the permit if the applicant fails to obtain requisite approvals or fulfill the obligations imposed by a state or federal agency or undertakes actions that result in a violation of state or federal law. Pursuant to Section 125.022, the applicant shall obtain all other applicable state or federal permits before commencement of development.

4. Policy References

Goal FLU2 – URBAN STRATEGIES. Orange County will encourage urban strategies such as infill development, coordinated land use and transportation planning, and mixed-use development, which promote efficient use of infrastructure, compact development and an urban experience with a range of choices and living options.

OBJ FLU8.2 – Compatibility will continue to be the fundamental consideration in all land use and zoning decisions.

FLU1.1.5 – Orange County shall encourage mixed-use development, infill development and transitoriented development to promote compact urban form and efficiently use land and infrastructure in the Urban Service Area. The County may require minimum FARs and densities in its Land Development Code to achieve the County's desired urban framework. Infill is defined as development consistent with the *Infill Master Plan* (2008).

FLU1.4.4 – The disruption of residential areas by poorly located and designed commercial activities shall be avoided. Primary access to single-family residential development through a multi-family development shall be avoided.

FLU1.4.6 – The following guidelines illustrate different types of commercial and retail development consistent with the Orange County Comprehensive Plan. It is the goal of the 2030 CP to increase densities and intensities in the Urban Service Area in order to accommodate projected growth. The Commercial floor area ratio (FAR) shall be 3.0 unless otherwise restricted by County policy or code (See FLU1.1.4A, FLU2.2.4 – FLU2.2.7, and FLU3.2.1 – FLU3.2.13). The basis for increasing densities and intensities is the finding that productive use of vacant land within the Urban Service Area is critical to the County's future urban form. Therefore, with respect to new development and redevelopment, the County is seeking more integrated forms of commercial and non-residential development, including vertical mixed-use design and complementary land uses in close proximity to one another, in its desired development pattern for the County's Urban Service Area.

The following criteria are intended to serve as guidance for commercial-related future land use amendment requests within the Urban Service Area. Consistent with FLU1.4.5, Orange County may require a market study for Commercial and Office future land use requests. A mix of two or more uses will be encouraged where appropriate.

Neighborhood Centers and Neighborhood Activity Nodes – Neighborhood center commercial is intended to serve the needs of nearby residents, employees, visitors and businesses (within two to three miles).

Village Centers – Village Center commercial is intended to more centrally serve the needs of residents, employees, visitors and businesses within a community of neighborhoods (within three to five miles).

Lifestyle Centers – Lifestyle Centers are open-air shopping centers with a mix of national retailers and local boutiques and housing choices. These locations emphasize convenience and a mix of uses and choices.


Wholesale/Retail – Also may be referred to as Big Box retail or Power Centers. Big Box retail, as defined by County Ordinance 2007-1, is described as a retail wholesale commercial establishment (store) with more than seventy-five thousand (75,000) square feet of gross floor area, which may include a home improvement center or a membership warehouse club. The gross floor area of such a store includes outdoor storage areas and any outdoor area providing services.

Туре	Size	Gross Leasable Area	FAR				
Neighborhood Center	4	20,000 -40,000	See applicable County policy or code				
	acres	SF					
Community Center	10	100-300,000 SF	See applicable County policy or code				
	acres						
Village Center	20	200-400,000 SF	See applicable County policy or code				
	acres						
Lifestyle Centers	25	400,000 SF	See applicable County policy or code				
	acres						
Wholesale/Retail	See Ordinance 2007-1, Big Box Ordinance						
Centers							
All commercial should have safe, adequate and appropriate access per FLU1.4.8.							

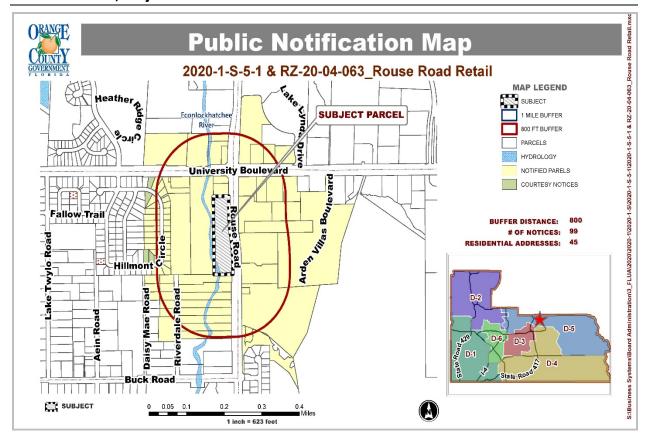
FLU8.2.1 – Land use changes shall be required to be compatible with the existing development and development trend in the area. Performance restrictions and/or conditions may be placed on property through the appropriate development order to ensure compatibility. No restrictions or conditions shall be placed on a Future Land Use Map change.

OBJ N1.1 – Orange County shall ensure that future land use changes are compatible with or do not adversely impact existing or proposed neighborhoods.

Site Visit Photos



PUBLIC NOTIFICATION MAP



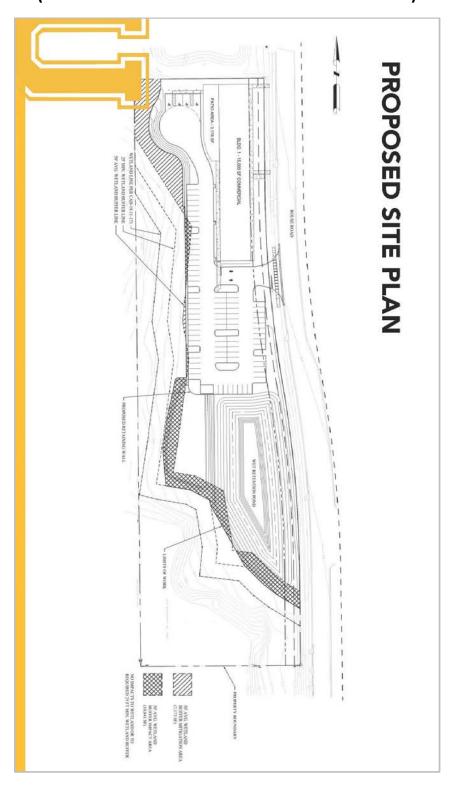
Notification Area

- 800 feet plus neighborhood and homeowners' associations within a one-mile radius of the subject site
- 99 notices sent

Exhibit "A"

Applicant's Proposed Site Plan

(Included in the Public Information Presentation)





Commission District #5 Emily Bonilla, Commissioner

Case Planners:

Jennifer DuBois, Planner 407-836-5396

Jennifer.DuBois@ocfl.net

James Hartsfield, Planner 407-836-5806

James.Hartsfield@ocfl.net

LAND USE / REZONING REQUEST

SMALL-SCALE FUTURE LAND USE MAP AMENDMENT AND REZONING REQUEST

An informational presentation summarizing the Future Land Use Map Amendment and Rezoning applications referenced below has been prepared in lieu of holding a formal community meeting.

To access this information and submit any related questions or comments, visit the web address www.bit.ly/ocpublic and select the folder labeled "University Station".

You are encouraged to view a prepared informational presentation regarding the Future Land Use Map Amendment and Rezoning applications listed below. The presentation includes a summary of the applications and the review process, as well as instructions for providing questions or comments prior to the June 18, 2020, Local Planning Agency (LPA) / Planning & Zoning Commission (PZC) public hearing.

REQUEST

Future Land Use Map (FLUM) Amendment: 2020-1-S-5-1

From: Medium Density Residential (MDR)

To: Commercial (C)

Rezoning: RZ-20-04-063

From: R-1A (Single-Family Dwelling District)

To: C-1 (Retail District)

Project Name: University Station

Owner: Olton Properties

Applicant: Jose Chaves, P.E.

Parcel ID: 09-22-31-0000-00-004

Acreage: 5.61 gross/3.98 net acres

Location: 3370 Rouse Road or generally west of

Rouse Road, south of University Boulevard,

and east of Hillmont Circle and the

Econlockhatchee River.

SUBJECT PROPERTY LOCATION



SUMMARY OF REQUEST

The proposal is to change the Future Land Use Map designation of the subject property from **Medium Density Residential (MDR)** to **Commercial (C)** and to rezone the site from **R-1A (Single-Family Dwelling District)** to **C-1 (Retail Commercial District)** to allow for the development of up to 15,000 square feet of commercial space.

PUBLIC HEARING NOTICE

Public hearings for this request will be held before the Orange County Local Planning Agency (LPA) / Planning & Zoning Commission (PZC) and Board of County Commissioners (BCC). Each public hearing will be advertised in the *Orlando Sentinel*. Please note that the hearing dates are tentative and are subject to change.

FREQUENTLY ASKED QUESTIONS

Q: Will there be a community meeting?

Due to the COVID-19 health emergency, Orange County is unable to conduct community meetings at this time. In lieu of a community meeting, we are providing a community review period with information related to the applicant's request shared through a web folder, available at www.bit.ly/ocpublic. Questions or comments may be submitted through the feedback form which is included with the case materials or via email to the Case Planner(s) listed on this notice.

Q: How can I participate in the development review process?

OPPORTUNITIES FOR PUBLIC COMMENT

Public Review and Comment Period Case materials will be available until Wednesday, June 17, 2020

www.bit.ly/ocpublic (folder: University Station)

Local Planning Agency (LPA) /
Planning & Zoning Commission (PZC)
Public Hearing

Thursday, June 18, 2020 10:00 a.m. Board of County Commissioners

Public Hearing Tuesday, July 28, 2020 2:00 p.m.

If you are unable to access the web folder listed above, written comments or requests may be mailed or emailed to the Case Planner. Property information can also be obtained by accessing the Orange County Property Appraiser's website at www.ocpafl.org or the OCFL Atlas at www.ocpafl.org or the OCFL or white the way of the way of the way of the ocpafl.

Q: Where are the public hearings located?

In compliance with CDC's Social Distancing Guidelines and keep our citizens safe, the Orange County Local Planning Agency (LPA) / Planning & Zoning Commission (PZC) and the Board of County Commissioners (BCC) will conduct public hearings virtually until further notice. However, Orange County remains committed to providing alternative public comment platforms. All comments directed to the LPA/PZC may be submitted through feedback forms which are included with the case materials (shared folders are located at www.bit.ly/ocpublic), or by mailing or emailing the Case Planner listed on the front page of this notice. Comments directed to the BCC may be emailed to the Mayor and/or District Commissioners (mayor@ocfl.net; District2@ocfl.net; Di

Q: What is the difference between Future Land Use and Zoning?

Future Land Use Map designations indicate the general use or "vision" for a property, and regulate the types of activity or development that may ultimately be allowed on it, including maximum allowable residential and non-residential development. Future Land Use Map designations are adopted as part of the County's Comprehensive Plan, with oversight by the State. Zoning districts are more descriptive planning classifications, but must be consistent with Future Land Use Map designations. Zoning categories regulate more specific development aspects, such as allowed uses, building sizes, setbacks, or parking.

Q: What type of activity or development could take place on the subject site today?

The County's adopted 2010-2030 Future Land Use Map designates the subject parcel as **Medium Density Residential (MDR)**, which allows for the consideration of single- and multi-family residential development at a maximum density of twenty (20) dwelling units per net acre. The County's Official Zoning Map depicts the subject parcel as **R-1A (Single-Family Dwelling District)**, which provides for single-family residential development. Certain structures and uses required to serve the educational, religious, utilities, and non-commercial recreational needs of residential areas may be permitted as special exceptions.

Q: What type of activity could be considered if the Board of County Commissioners adopted the request?

The requested **Commercial (C)** future land use designation allows for the consideration of neighborhood- and community-scale commercial and office development. The applicant is also seeking to rezone the site to **C-1 (Retail Commercial District)**, which provides for the furnishing of select commodities and services at retail, to allow for the development of up to 15,000 square feet of commercial space.

Any party requesting additional information regarding the proposed amendment should contact the Orange County Planning Division at 201 S. Rosalind Ave., 2nd Floor, Orlando, FL, 32801, (407) 836-5600, or via email at planning@ocfl.net.

In accordance with the Americans with Disabilities Act (ADA), any person requiring special accommodations to participate in this proceeding should contact the Orange County Communications Division no later than two (2) business days prior to the proceeding at 201 S. Rosalind Ave., 3rd Floor, Orlando, FL, 32801, (407) 836-6568

Para más información, favor de comunicarse con la División de Planificación, al número (407) 836-3111

Pou plis enfòmasyon, kontakté Dépatman Planifikasiyon, nan nimewo (407) 836-3111.

1 2		DRAFT
3		08-03-20
4	ORDINANCE NO. 2020	
5	AN ODDINANCE DEDTAINING TO COMPREHENCIVE	
6	AN ORDINANCE PERTAINING TO COMPREHENSIVE	
7 8	PLANNING IN ORANGE COUNTY, FLORIDA; AMENDING THE ORANGE COUNTY COMPREHENSIVE PLAN,	
9	COMMONLY KNOWN AS THE "2010-2030	
10	COMPREHENSIVE PLAN," AS AMENDED, BY ADOPTING	
11	A SMALL SCALE DEVELOPMENT AMENDMENT	
12	PURSUANT TO SECTION 163.3187, FLORIDA STATUTES;	
13	AND PROVIDING AN EFFECTIVE DATE.	
14		
15	BE IT ORDAINED BY THE BOARD OF COUNTY COMMISSI	IONERS OF
16	ORANGE COUNTY:	
17	Section 1. Legislative Findings, Purpose, and Intent.	
18	a. Part II of Chapter 163, Florida Statutes, sets forth procedures and rec	quirements for
19	a local government in the State of Florida to adopt a comprehensive plan and amount	endments to a
20	comprehensive plan;	
21	b. Orange County has complied with the applicable procedures and re	quirements of
22	Part II of Chapter 163, Florida Statutes, for amending Orange County's 2010-2030 C	omprehensive
23	Plan;	
24	c. On June 18, 2020, the Orange County Local Planning Agency ("	LPA") held a
25	public hearing at which it reviewed and made recommendations regarding the ac	loption of the
26	proposed amendment to the Comprehensive Plan, as described in this ordinance; an	d
27	d. On August 11, 2020, the Orange County Board of County C	ommissioners
28	("Board") held a public hearing on the adoption of the proposed amendment to the C	omprehensive
29	Plan, as described in this ordinance, and decided to adopt it.	

- 30 Section 2. Authority. This ordinance is adopted in compliance with and pursuant to 31 Part II of Chapter 163, Florida Statutes.
- 32 Section 3. Amendment to Future Land Use Map. The Comprehensive Plan is hereby 33 amended by amending the Future Land Use Map designation as described at Appendix "A," 34 attached hereto and incorporated herein.

Section 4. Effective Dates for Ordinance and Amendment.

35

36

37

38

39

40

41

42

43

44

45

46

47

- (a) This ordinance shall become effective as provided by general law.
- (b) Pursuant to Section 163.3187(5)(c), Florida Statutes, the small scale development amendment adopted in this ordinance may not become effective until 31 days after adoption. However, if an amendment is challenged within 30 days after adoption, the amendment that is challenged may not become effective until the Department of Economic Opportunity or the Administration Commission issues a final order determining that the adopted amendment is in compliance.
- (c) In accordance with Section 163.3184(12), Florida Statutes, any concurrent zoning changes approved by the Board are contingent upon the related Comprehensive Plan amendment becoming effective. Aside from any such concurrent zoning changes, no development orders, development permits, or land uses dependent on this amendment may be issued or commence before the amendment has become effective.

48	ADOPTED THIS 11th DAY OF AUGUST	, 2020.
49		
50		ORANGE COUNTY, FLORIDA
51		By: Board of County Commissioners
52		
53		
54		
55		By:
56		By: Jerry L. Demings
57		Orange County Mayor
58		
59	ATTEST: Phil Diamond, CPA, County Comptrolle	r
60	As Clerk to the Board of County Commissioners	
61		
62		
63		
64	By:	
65	Deputy Clerk	

APPENDIX "A"

FUTURE LAND USE MAP AMENDMENT

Appendix A*							
	Privately Initiated Future Land Use Map Amendment						
Amendment Number Future Land Use Map Designation FROM: Future Land Use Map Designation TO:							
2020-1-S-5-1	2020-1-S-5-1 Medium Density Residential (MDR) Commercial (C)						
*The Future Land Use Map (FLUM) shall not depict the above designation until such time as it becomes effective.							

From: <u>Varga, Vanessa</u>

To: <u>DeManche, Christopher M; Golgowski, Gregory F</u>

Subject: RE: 2020-1 Small Scale Cycle Future Land Use Map Amendments Facilities Analysis Request

Date: Thursday, January 30, 2020 8:51:38 AM **Attachments:** 2020-1 Small Scale Facilities Analysis.pdf

image002.png image003.png

Good Morning,

Below are the code violation found:

For the Parcel ID# 15-23-28-9340-01-030 there is an Incident# 519944 / CEB-2019-391723H - Open abandoned dilapidated dwelling with open unmaintained swimming pool. The Officer handling the case is Ken Nicholson.

For the Parcel ID# 15-21-28-3280-00-420 there is an Incident #: 532814 / CEB-2019-401204Z - Improper land use. The Officer handling the case is Melya Tavel.

Please let me know if you have any questions.!

Thank you,

Vanessa Varga

Code Enforcement Specialist II

Orange County Code Enforcement Division
Planning, Environmental, and Development Services
2450 W. 33rd Street, 2nd Floor – Orlando, FL 32839

Web: ocfl.net/codeenforcement



From: DeManche, Christopher M < Christopher.DeManche@ocfl.net>

Sent: Tuesday, January 28, 2020 11:17 AM

To: Arthurs, Deborah < <u>Deborah.Arthurs@ocfl.net</u>>; Atkins, Belinda < <u>Belinda.Atkins@ocfl.net</u>>; Divine, Daniel < <u>Daniel.Divine@ocfl.net</u>>; Dubus, Anne < <u>Anne.Dubus@ocfl.net</u>>; Fasnacht, Kurt

<<u>Kurt.Fasnacht@ocfl.net</u>>; Flynt, James <<u>James.Flynt@ocfl.net</u>>; Hepker, David A

<<u>David.Hepker@ocfl.net</u>>; Lujan, Jacob G <<u>Jacob.Lujan@ocfl.net</u>>; Moffett, Cedric

<<u>Cedric.Moffett@ocfl.net</u>>; Spivey, Robert <<u>Robert.Spivey@ocfl.net</u>>; Suedmeyer, Matt

<<u>Matt.Suedmeyer@ocfl.net</u>>; Thomas Williams, Catina L <<u>Catina.ThomasWilliams@ocfl.net</u>>;

Whitfield, Anoch P < <u>Anoch.Whitfield@ocfl.net</u>>; <u>Brandice.Alexander@ocfl.net</u>;

<u>Amy.Bradbury@ocfl.net</u>; <u>Robert.Goff@ocfl.net</u>; <u>Barrie.McMillen@ocfl.net</u>; Rountree, Keenya

< <u>Keenya.Rountree@ocfl.net</u>>; Nastasi, Renzo < <u>Renzo.Nastasi@ocfl.net</u>>

Subject: 2020-1 Small Scale Cycle Future Land Use Map Amendments Facilities Analysis Request

Importance: High

Good Afternoon,

The Planning Division is requesting a public facility and capacity report for the 2020-1 Small Scale Cycle Future Land Use Map Amendments.

To assist you in your review, I have provided a Summary Chart that lists the amendment data and information, a Development Yield Estimates Sheet that reflects the existing and proposed development scenarios accompanied by a Future Land Use/Location Map for the request. Any environmental or transportation analysis that the applicants provided are located in the following directory:

\\ocnas\county share\Planning\Section - Comp Planning\2020-1 Small Scale Cycle Facilities Analysis Request

Ultimately, we need you to determine whether there is adequate capacity to serve development resulting from the proposed land use change and to identify those facilities that would be impacted. When applicable, please identify the existing Level of Service (LOS) of the impacted facilities.

The first public hearing for this request will be on April 16, 2020 before the Local Planning Agency; therefore, we would appreciate receiving information and comments by Friday, February 7, 2020. Your comments will be incorporated into the materials that are shared with the commissioners, so we request that you provide this information in writing (electronic / hard copies) and on letterhead.

Should you have any questions or need additional information, please contact me at (407) 836-5619, or Greg Golgowski at (407) 836-5624 or Gregory.Golgowski@ocfl.net.

Thank you in advance for your assistance.

Best Regards,

Christopher M. DeManche, MPA

Planner III Orange County Planning Division 201 S. Rosalind Ave., 2nd Floor Orlando, FL 32802-1393

Tel: 407.836.5619

Email: Christopher.DeManche@ocfl.net





Interoffice Memorandum

DATE: February 7, 2020

TO: Alberto Vargas, Manager

Planning Division

THROUGH: John Geiger, PE, Sr. Engineer

Environmental Protection Division

FROM: Sarah Bernier, REM, Sr. Environmental Specialist

Environmental Protection Division

SUBJECT: Facilities Analysis and Capacity Report Request for the

2020-1 Small Scale Comprehensive Plan Amendments

As requested, Environmental Protection Division staff reviewed the subject Comprehensive Plan Amendments. We understand that the first public hearing for these requests will be on April 16, 2020 before the Local Planning Agency. Attached is a summary chart with the environmental analysis results.

If you have any questions regarding the information provided, please contact Sarah Bernier at 407-836-1471 or John Geiger at 407-836-1504.

Attachment

SB/JG

cc:

Greg Golgowski, Chief Planner, Comprehensive Planning Christopher DeManche, Planner, Comprehensive Planning David Jones, Manager, Environmental Protection Division Elizabeth Johnson, Assistant Manager, Environmental Protection Division Tim Hull, Environmental Program Administrator, Environmental Protection Division

Orange County Environmental Protection Division Comments to the Local Planning Agency for the 2020-1 Small Scale Comprehensive Plan Amendments

1) Amendment #2020-1-S-1-1

RZ-20-04-068 Wadina Office Project

FLU from Low Density Residential (LDR) to Office (O)

Rezoning from A-1 (Citrus Rural District) to P-O (Professional Office District)

Proposed Development: 1,150 sq. ft. office building

Owner: Paul Wadina

Agent: Alison M. Yurko, P.A. **Parcel:** 28-22-28-6689-13-190

Address: 3750 Old Winter Garden Rd

District: 1

Area: 0.20 gross acres

EPD Comments:

This project site may be impacted by soil or groundwater contamination resulting from an incident at the Park Ridge Grocery store across Rowe Avenue. The contaminated area extends beyond the grocery store property boundary, and it is undergoing assessment and remediation. No activity will be permitted that may disturb, influence, or otherwise interfere with areas of soil/groundwater contamination, or any remediation activities, or within the hydrological zone of influence of any contaminated area. Such activities include, but are not limited to, the use of potable or irrigation wells and dewatering. An owner/operator who exacerbates any existing contamination or does not properly dispose of any excavated contaminated media may become liable for some portion of the contamination pursuant to the provisions in section 376.308, F.S. For more information contact the Florida Department of Environmental Protection (FDEP) at 407-897-4100 concerning facility ID 489046956.

2) Amendment #2020-1-S-1-2

CDR-20-01-003 Buena Vista Commons PD

FLU from Office (O) to Activity Center Mixed Use (ACMU)

Rezoning from/to PD (Planned Development)

Proposed Development: 219,542 sq. ft. of non-residential (max under ACMU); PD rezoning

request is limited to 17,611 sq. ft. of commercial uses Building 1 & 2

Owner: Karam Duggal

Agent: Constance D Silver, PE, Tri3 Civil Engineering

Parcel: 15-24-28-1080-01-000 (portion) **Address:** 11444 S. Apopka Vineland Rd

District: 1 **Area:** 1.68 acres

EPD Comments:

No comment at this time.

Orange County Environmental Protection Division Comments to the Local Planning Agency for the 2020-1 Small Scale Comprehensive Plan Amendments

3) Amendment #2020-1-S-1-3

Luv n Care Animal Boutique

FLU from Rural Settlement (1du/ac) RS 1/1 to Office (O) Rural Settlement (RS)

Zoning: R-CE (Country Estate District)

Proposed Development: 5,828 sq. ft. of office use

Owner: Inderjit Singh, Kaur Jasbir

Agent: Joe Saunders

Parcel: 15-23-28-9340-01-030

Address: 8336 Conroy Windermere Rd

District: 1

Area: 0.89 acres

EPD Comments:

If a septic system is required or in use, the applicant shall notify the Florida Department of Health (FDOH), Environmental Health Division (407-858-1497), about the septic system permit application, modification or abandonment. Also refer to Orange County Code Chapter 37, Article XVII for details on Individual On-Site Sewage Disposal as well as the FDOH.

Prior to demolition or construction activities associated with existing structures, provide a Notice of Asbestos Renovation or Demolition form to the Orange County Environmental Protection Division (EPD). For more information or to determine if an exemption applies, contact the EPD Air Quality Management staff at 407-836-1400.

4) Amendment #2020-1-S-1-4

Sheen Villas

FLU from/to Planned Development (PD)

Rezoning from R-CE (Country Estate District) to PD (Planned Development District)

Proposed Development: Up to 10 du/ac

Owner: Sheen 121, LLC Agent: Doug Kelly

Parcels: 05-24-28-5844-01-210

Address: 9905 Winter Garden Vineland Rd

District: 1

Area: 4.30 gross / 3.29 net developable acres

EPD Comments:

One Class III wetland of 1.01 acre is located on site. Orange County Conservation Area Determination CAD-19-10-153 was completed for this property on December 16, 2019, in accordance with Orange County Code Chapter 15, Article X Wetland Conservation Areas. This determination is binding for a period of 5 years.

The net developable area is 3.29 acres, defined as the gross acreage less the wetlands and surface waters acreage. Per Comprehensive Plan Policy FLU1.1.2 C., density and floor area ratio (FAR)

7/15/20 Page 2 of 14 \\ocnas\Planning\Comp_Planning\AMENDMENT CYCLE\2020-1\BCC\BCC Adoption Small Scale July 28, 2020\Facilities Responses\EPD\2020-1 Small Scale EPD Comments.doc

calculations are determined by dividing the total number of units and the square footage by the net developable area. In order to include Class I, II and III conservation areas in the density and FAR calculations, the parcels shall have an approved Conservation Area Impact (CAI) permit from the Orange County Environmental Protection Division (EPD) in addition to an approved Conservation Area Determination (CAD). Approval of this request does not authorize any direct or indirect conservation area impacts.

The Windermere Water and Navigation Control District has an established Municipal Service Taxing Unit (MSTU) for the purpose of funding lake management services. To the extent that this project is part of the taxing district, this project shall be required to be a participant.

Development of the subject property shall comply with all state and federal regulations regarding wildlife and plants listed as imperiled (endangered, threatened, or species of special concern.) The applicant is responsible to determine the presence of listed species and obtain any required habitat permits from the U.S. Fish and Wildlife Service (USFWS) and/or the Florida Fish & Wildlife Conservation Commission (FWC). The ecological assessment report dated January 17, 2017 reported that no listed species were observed on site, but recommended a formal gopher tortoise survey prior to development.

All development is required to treat stormwater runoff for pollution abatement purposes. Discharge that flows directly into wetlands or surface waters without pretreatment is prohibited. Reference Orange County Code Sections 30-277 and 30-278.

5) Amendment #2020-1-S-2-1

Smith Property

FLU from Low Density Residential (LDR) to Commercial (C)

Zoning: C-3 (Wholesale Commercial)

Proposed Development: 700-800 sq. ft. commercial modular office (contractor trailer),

Permitted (1.5 FAR) 34,630 sq. ft. commercial building

Owner: David S. Smith

Agent:

Parcel: 15-21-28-3280-00-420 **Address:** 616 E 12th Street, Apopka

District: 2 **Area:** 0.53 acres

EPD Comments:

This site is located within the geographical limits of the Wekiva Study Area, as established by the Wekiva Parkway and Protection Act, Section 369.316 F.S. Special area regulations may apply.

If a septic system is required or in use, the applicant shall notify the Florida Department of Health (FDOH), Environmental Health Division (407-858-1497), about the septic system permit application, modification or abandonment. Also refer to Orange County Code Chapter 37, Article XVII for details on Individual On-Site Sewage Disposal as well as the FDOH.

7/15/20 Page 3 of 14 \\ocnas\Planning\Comp_Planning\AMENDMENT CYCLE\2020-1\BCC\BCC Adoption Small Scale July 28, 2020\Facilities Responses\EPD\2020-1 Small Scale EPD Comments.doc

6) Amendment #2020-1-S-2-2

RZ-20-04-072 Jolieview Place

FLU from Office (O) to Low-Medium Density Residential (LMDR)

Rezoning from P-O (Professional Office District) to R-2 (Residential District)

Proposed Development: Up to 5 duplex dwelling units

Owner: Jolieview, LLC Agent: Junias Desamour

Parcels: 11-21-28-0000-00-058 **Address:** 310 S. Lake Pleasant Rd.

District: 2

Area: 0.50 gross acres

EPD Comments:

This site is located within the geographical limits of the Wekiva Study Area, as established by the Wekiva Parkway and Protection Act, Section 369.316 F.S. Special area regulations apply. These requirements may reduce the net developable acreage. Regulations include, but are not limited to: septic tank criteria, open space requirements, stormwater treatment, upland preservation, setbacks related to karst features and the watershed, and aquifer vulnerability. In addition to the state regulations, local policies are included in Orange County Comprehensive Plan 2010-2030, Future Land Use Element (but not limited to) Objective FLU6.6 Wekiva and the related policies.

If a septic system is required or in use, the applicant shall notify the Florida Department of Health (FDOH), Environmental Health Division (407-858-1497), about the septic system permit application, modification or abandonment. Also refer to Orange County Code Chapter 37, Article XVII for details on Individual On-Site Sewage Disposal as well as the FDOH.

All development is required to treat runoff for pollution abatement purposes. Discharge that flows directly into wetlands or surface waters without pretreatment is prohibited. Reference Orange County Code Sections 30-277 and 30-278.

7) Amendment #2020-1-S-2-3

LUP-19-12-418 Kings Landing

FLU from Low Density Residential (LDR) to Low-Medium Density Residential (LMDR)

Rezoning from A-1 (Citrus Rural District) to PD (Planned Development District)

Proposed Development: Up to 70 townhome units, Permitted up to 10 du/ac (89 maximum)

Owner: Kings Landing

Agent: Kingdom Church Inc., Pastor David Jacques

Parcels: 01-22-28-0000-00-009

Address: N Powers Dr.

District: 2 **Area:** 8.97 acres

EPD Comments:

This site is located within the Wekiva Study Area, as established by the Wekiva Parkway and

7/15/20 Page 4 of 14 \\ocnas\Planning\Comp_Planning\AMENDMENT CYCLE\2020-1\BCC\BCC Adoption Small Scale July 28, 2020\Facilities Responses\EPD\2020-1 Small Scale EPD Comments.doc

Protection Act, Section 369.316 F.S. Special area regulations apply. These requirements may reduce the net developable acreage. Regulations include, but are not limited to: septic tank criteria, open space requirements, stormwater treatment, upland preservation, setbacks related to karst features and the watershed, and aquifer vulnerability. In addition to the state regulations, local policies are included in Orange County Comprehensive Plan 2010-2030, Future Land Use Element (but not limited to) Objective FLU6.6 Wekiva and the related policies.

Development of the subject property shall comply with all state and federal regulations regarding wildlife and plants listed as imperiled (endangered, threatened, or species of special concern.) The applicant is responsible to determine the presence of listed species and obtain any required habitat permits from the U.S. Fish and Wildlife Service (USFWS) and/or the Florida Fish & Wildlife Conservation Commission (FWC).

All development is required to treat runoff for pollution abatement purposes. Discharge that flows directly into wetlands or surface waters without pretreatment is prohibited. Reference Orange County Code Sections 30-277 and 30-278.

This project site may have a prior agricultural land use that resulted in soil and/or groundwater contamination due to spillage of petroleum products, fertilizer, pesticide or herbicide. Prior to the earlier of platting, demolition, site clearing, grading, grubbing, review of mass grading or construction plans, the applicant shall provide documentation to assure compliance with the Florida Department of Environmental Protection (FDEP) regulation 62-777 Contaminant Cleanup Target Levels, and any other contaminant cleanup target levels found to apply during further investigations, to the Orange County Environmental Protection and Development Engineering Divisions. If an Environmental Site Assessment (ESA) has been completed for this site, please submit a copy with this application.

8) Amendment #2020-1-S-3-1 (fka 2019-2-S-3-5)

RZ-19-10-048 Celenza Property

FLU from Low-Medium Density Residential (LMDR) to Commercial (C)

Rezoning from A-2 (Farmland Rural District) to C-2 (General Commercial District)

Proposed Development: Up to 271,161 sq. ft. of commercial development

Owner: Louis Celenza Agent: Louis Celenza

Parcels: 14-23-30-5240-07-071/073/074 **Address:** 6425, 6419 and 6445 Hoffner Ave.

District: 3

Area: 4.15 gross acres

EPD Comments:

If a septic system is required or in use, the applicant shall notify the Florida Department of Health (FDOH), Environmental Health Division (407-858-1497), about the septic system permit application, modification or abandonment. Also refer to Orange County Code Chapter 37, Article XVII for requirements of Individual On-Site Sewage Disposal as well as the FDOH.

7/15/20 Page 5 of 14 \\ocnas\Planning\Comp_Planning\AMENDMENT CYCLE\2020-1\BCC\BCC Adoption Small Scale July 28, 2020\Facilities Responses\EPD\2020-1 Small Scale EPD Comments.doc

All development is required to treat runoff for pollution abatement purposes. Discharge that flows directly into wetlands or surface waters without pretreatment is prohibited. Reference Orange County Code Sections 30-277 and 30-278.

Any miscellaneous garbage, hazardous waste, yard waste (including excess fertilizers, herbicides and pesticides), and construction or demolition debris shall be disposed of off-site according to the solid waste and hazardous waste regulations. Call the Orange County Solid Waste Hotline at 407-836-6601 for information.

9) Amendment #2020-1-S-3-2

CDR-20-02-032 Valencia College Lane PD

FLU from Planned Development-Commercial (PD-C) to Planned Development-Medium-High Density Residential (PD-MHDR)

Rezoning from/to PD (Planned Development District)

Proposed Development: Up to 252 multi-family dwelling units

Owner: AC Five LLC Agent: Jon C. Wood

Parcels: 24-22-30-0000-00-005

Address: 8751 Valencia College Lane

District: 3 **Area:** 7.83 gross

EPD Comments: New CAD in progress

Two Class III wetlands and a Class I canal hydrologically connected to the Little Econlockhatchee River are located on site. Conservation Area Determination application CAD-19-11-192 was submitted for this project and it is in progress. The CAD must be completed with a certified wetland boundary survey approved by the Environmental Protection Division (EPD), in accordance with Orange County Code Chapter 15, Article X Wetland Conservation Areas, prior to approval of this amendment application. CAD 00-108 was previously completed for this site.

Until wetland permitting is complete, the net developable area is uncertain, estimated at less than 6 acres. The net developable area is the gross area less the wetlands and surface waters area. The buildable area is the net developable area less protective buffer areas required to prevent adverse secondary impacts. The applicant is advised not to make financial decisions based upon development within the wetland or the upland protective buffer areas. Any plan showing development in such areas without Orange County and other jurisdictional governmental agency wetland permits is speculative and may not be approved.

Per Comprehensive Plan Policy FLU1.1.2 C., density and floor area ratio (FAR) calculations are determined by dividing the total number of units and the square footage by the net developable area. In order to include Class I, II and III conservation areas in the density and FAR calculations, the parcels shall have an approved Conservation Area Impact (CAI) permit from the Orange County EPD in addition to an approved Conservation Area Determination (CAD). Approval of

7/15/20 Page 6 of 14 \\ocnas\Planning\Comp_Planning\AMENDMENT CYCLE\2020-1\BCC\BCC Adoption Small Scale July 28, 2020\Facilities Responses\EPD\2020-1 Small Scale EPD Comments.doc

this request does not authorize any direct or indirect conservation area impacts.

Development of the subject property shall comply with all state and federal regulations regarding wildlife and plants listed as imperiled (endangered, threatened, or species of special concern.) The applicant is responsible to determine the presence of listed species and obtain any required habitat permits from the U.S. Fish and Wildlife Service (USFWS) and/or the Florida Fish & Wildlife Conservation Commission (FWC). The ecological assessment dated November 8, 2019 reported that no listed species were observed on site.

All development is required to treat stormwater runoff for pollution abatement purposes. Discharge that flows directly into wetlands or surface waters without pretreatment is prohibited. Reference Orange County Code Sections 30-277 and 30-278.

10) Amendment #2020-1-S-3-3 (fka 2019-1-S-3-2) WITHDRAWN Carse Property

FLU from Commercial (C) and Low-Medium Density Residential (LMDR) to Planned Development-Commercial/Medium Density Residential (PD-C/MDR)

Proposed Development: Up to 15,000 sq. ft. commercial and up to 37 multi-family townhomes (based on survey submitted in previous cycle, property is allowed a maximum of 34 units)

Owner: Carse Limited Partnership

Agent: Rebecca Wilson

Parcels: 06-23-30-1432-02-010/030/041

Address: 1700 S. Bumby Ave. and Henderson Dr.

District: 3

Area: 1.74 gross acres

EPD Comments:

The Carse Oil / Citgo Food Mart at 1700 S Bumby Ave is a location of ongoing petroleum contamination remediation. No activity will be permitted on the site that may disturb, influence or interfere with: areas of soil or groundwater contamination, any remediation activities, or within the hydrological zone of influence of any contaminated area, unless prior approval has been obtained through the Florida Department of Environmental Protection (FDEP) and such approval has been provided to the Environmental Protection Division (EPD) of Orange County. An owner/operator who exacerbates any existing contamination or does not properly dispose of any excavated contaminated media may become liable for some portion of the contamination pursuant to the provisions in section 376.308, F.S. For more information contact the FDEP concerning Facility No. 48-8628047.

 $7/15/20 Page \ 7 \ of \ 14 $$ \operatorname{Page} \ Planning\Comp_Planning\AMENDMENT \ CYCLE\2020-1\BCC\BCC \ Adoption \ Small \ Scale \ July 28, 2020\Facilities \ Responses\EPD\2020-1 \ Small \ Scale \ EPD \ Comments.doc$

11) Amendment #2020-1-S-3-4

RZ-20-04-074 Palumbo & Bertrand

FLU from Low-Medium Density Residential (LMDR) to Office (O)

Rezoning from R-3 (Multiple Family Dwelling District) to P-O (Professional Office District)

Proposed Development: 1,900 sq. ft. office uses

Owner: Palumbo & Bertrand, PA

Agent: Elizabeth Bertrand, Palumbo & Bertrand, P.A.

Parcel: 06-23-30-1420-02-011

Address: 2500 S. Bumby Ave at E Crystal Lake Ave

District: 3

Area: 0.17 gross acres

EPD Comments:

If a septic system is required or in use, the applicant shall notify the Florida Department of Health (FDOH), Environmental Health Division (407-858-1497), about the septic system permit application, modification or abandonment. Also refer to Orange County Code Chapter 37, Article XVII for details on Individual On-Site Sewage Disposal as well as the FDOH.

Prior to demolition or construction activities associated with existing structures, provide a Notice of Asbestos Renovation or Demolition form to the Orange County Environmental Protection Division (EPD). For more information or to determine if an exemption applies, contact the EPD Air Quality Management staff at 407-836-1400.

12) Amendment #2020-1-S-4-1

LUP-20-01-001 The Gardens at Waterford Lakes

FLU from Low-Medium Density Residential (LMDR) to Medium Density Residential (MDR)

Rezoning from R-2 (Residential District) to PD (Planned Development District)

Proposed Development: Up to 63 dwelling units

Owner: DC Investments Orlando, Inc.

Agent: Carlos A Rivero

Parcels: 26-22-31-0000-00-014 **Address:** 707 Woodbury Rd.

District: 4 **Area:** 1.80 acres

EPD Comments:

Orange County Conservation Area Determination CAD-19-09-135 and impact permit CAI-19-11-065 were completed to delineate and remove the Class III wetland of 0.4 acre on site. This request shall comply with all related permit conditions of approval.

This site is located within the geographical limits of the Econlockhatchee River Protection Ordinance. Basin-wide regulations apply per Orange County Code Chapter 15 Article XI Section 15-442. The basin-wide regulations include, but are not limited to, wetlands and protective

7/15/20 Page 8 of 14 \\ocnas\Planning\Comp_Planning\AMENDMENT CYCLE\2020-1\BCC\BCC Adoption Small Scale July 28, 2020\Facilities Responses\EPD\2020-1 Small Scale EPD Comments.doc

buffers, wildlife habitat, stormwater, and landscaping with native plant species.

Development of the subject property shall comply with all state and federal regulations regarding wildlife and plants listed as imperiled (endangered, threatened, or species of special concern.) The applicant is responsible to determine the presence of listed species and obtain any required habitat permits from the U.S. Fish and Wildlife Service (USFWS) and/or the Florida Fish & Wildlife Conservation Commission (FWC).

All development is required to treat runoff for pollution abatement purposes. Discharge that flows directly into wetlands or surface waters without pretreatment is prohibited. Reference Orange County Code Sections 30-277 and 30-278.

13) Amendment #2020-1-S-5-1

RZ-20-04-063 Rouse Road #3210 Retail

FLU from Medium Density Residential (MDR) to Commercial (C)

Rezoning from R-1A (Single-Family Dwelling District) to C-1 (Retail Commercial District)

Proposed Development: Up to 15,000 sq. ft. of commercial development

Owner: Olton Properties

Agent: StoryBook Holdngs, LLC, Jose Chaves, P.E.

Parcels: 09-22-31-0000-00-004 **Address:** 3210 Rouse Road

District: 5

Area: 5.61 gross / 3.98 net developable acres

EPD Comments: CAD in Progress

Wetlands connected to the Little Econlockhatchee River are located on site. Conservation Area Determination application CAD-19-11-171 was submitted for this project and it is in progress. The CAD must be completed with a certified wetland boundary survey approved by the Environmental Protection Division (EPD), in accordance with Orange County Code Chapter 15, Article X Wetland Conservation Areas, prior to approval of this amendment application.

Until wetland permitting is complete, the net developable acreage is uncertain, estimated at less than 4 acres. The net developable acreage is the gross acreage less the wetlands and surface waters acreage. The buildable area is the net developable acreage less protective buffer areas required to prevent adverse secondary impacts. The applicant is advised not to make financial decisions based upon development within the wetland or the upland protective buffer areas. Any plan showing development in such areas without Orange County and other jurisdictional governmental agency wetland permits is speculative and may not be approved.

Per Comprehensive Plan Policy FLU1.1.2 C., density and floor area ratio (FAR) calculations are determined by dividing the total number of units and the square footage by the net developable area. In order to include Class I, II and III conservation areas in the density and FAR calculations, the parcels shall have an approved Conservation Area Impact (CAI) permit from the Orange County EPD in addition to an approved Conservation Area Determination (CAD). Approval of

7/15/20 Page 9 of 14 \\ocnas\Planning\Comp_Planning\AMENDMENT CYCLE\2020-1\BCC\BCC Adoption Small Scale July 28, 2020\Facilities Responses\EPD\2020-1 Small Scale EPD Comments.doc

this request does not authorize any direct or indirect conservation area impacts.

This project site is located within the geographical limits of the Econlockhatchee River Protection Ordinance. Basin-wide regulations apply per Orange County Code Chapter 15 Article XI Section 15-442. The basin-wide regulations include, but are not limited to, wetlands and protective buffers, wildlife habitat, stormwater management, and landscaping with native plant species. Within the Econ protection area, wetlands designated as Class I or II require a 50 foot wide average upland buffer, and impacts require approval from the Orange County Board of County Commissioners.

Development of the subject property shall comply with all state and federal regulations regarding wildlife and plants listed as imperiled (endangered, threatened, or species of special concern.) The applicant is responsible to determine the presence of listed species and obtain any required habitat permits from the U.S. Fish and Wildlife Service (USFWS) and/or the Florida Fish & Wildlife Conservation Commission (FWC).

All development is required to treat stormwater runoff for pollution abatement purposes. Discharge that flows directly into wetlands or surface waters without pretreatment is prohibited. Reference Orange County Code Sections 30-277 and 30-278.

14) Amendment #2020-1-S-5-2

Colonial Student Housing

FLU from Commercial (C) and Low-Medium Density Residential (LMDR) to Planned Development-High Density Residential (PD-HDR) (Student Housing)

Rezoning from C-1 (Retail Commercial District) and R-2 (Residential District) to

PD (Planned Development District)

Proposed Development: Student housing complex with up to 680 bedrooms in 210 apartments

Owner: KMP Properties LLC, East Colonial Investments, LLC, and Cordner IV LLC

Agent: Dustin Aukland/Toll Brothers Apartment Living

Parcels: 23-22-31-0000-00-004/010/074

Address: 12727 E. Colonial Dr.

District: 5

Area: 8.17 gross acres

EPD Comments: CAD in Progress

Class I wetlands that extend offsite are located onsite. Conservation Area Determination application CAD-19-12-203 was submitted for this project and it is in progress. The CAD must be completed with a certified wetland boundary survey approved by the Environmental Protection Division (EPD), in accordance with Orange County Code Chapter 15, Article X Wetland Conservation Areas, prior to approval of this amendment application.

Until wetland permitting is complete, the net developable area is uncertain, estimated at less than 2 acres. The net developable area is the gross acreage less the wetlands and surface waters area. The buildable area is the net developable area less protective buffer areas required to prevent adverse secondary impacts. The applicant is advised not to make financial decisions based upon

7/15/20 Page 10 of 14 \\ocnas\Planning\Comp_Planning\AMENDMENT CYCLE\2020-1\BCC\BCC Adoption Small Scale July 28, 2020\Facilities Responses\EPD\2020-1 Small Scale EPD Comments.doc

development within the wetland or the upland protective buffer areas. Any plan showing development in such areas without Orange County and other jurisdictional governmental agency wetland permits is speculative and may not be approved.

Per Comprehensive Plan Policy FLU1.1.2 C., density and floor area ratio (FAR) calculations are determined by dividing the total number of units and the square footage by the net developable area. In order to include Class I, II and III conservation areas in the density and FAR calculations, the parcels shall have an approved Conservation Area Impact (CAI) permit from the Orange County EPD in addition to an approved Conservation Area Determination (CAD). Approval of this request does not authorize any direct or indirect conservation area impacts.

This project site is located within the geographical limits of the Econlockhatchee River Protection Ordinance. Basin-wide regulations apply per Orange County Code Chapter 15 Article XI Section 15-442. The basin-wide regulations include, but are not limited to, wetlands and protective buffers, wildlife habitat, stormwater management, and landscaping with native plant species. Within the Econ protection area, wetlands designated as Class I or II require a 50 foot wide average upland buffer, and impacts require approval from the Orange County Board of County Commissioners.

Development of the subject property shall comply with all state and federal regulations regarding wildlife and plants listed as imperiled (endangered, threatened, or species of special concern.) The applicant is responsible to determine the presence of listed species and obtain any required habitat permits from the U.S. Fish and Wildlife Service (USFWS) and/or the Florida Fish & Wildlife Conservation Commission (FWC).

All development is required to treat stormwater runoff for pollution abatement purposes. Discharge that flows directly into wetlands or surface waters without pretreatment is prohibited. Reference Orange County Code Sections 30-277 and 30-278.

15) Amendment #2020-1-S-6-2

RZ-20-04-067 Rio Grande Homes

FLU from Low Density Residential (LDR) to Low-Medium Density Residential (LMDR) **Rezoning** from R-1A (Single-Family Dwelling District) to R-1 (Single-Family Dwelling District)

Proposed Development: 2 single-family homes

Owner: Adriana I. Hincapie Agent: Rafael Santiago Casallas Parcel: 10-23-29-6152-04-110 Address: 4301 S. Rio Grande Ave

District: 6

Area: 0.30 gross acre

EPD Comments:

If a septic system is required or in use, the applicant shall notify the Florida Department of Health (FDOH), Environmental Health Division (407-858-1497), about the septic system permit application, modification or abandonment. Also refer to Orange County Code Chapter 37, Article

7/15/20 Page 11 of 14 \\ocnas\Planning\Comp_Planning\AMENDMENT CYCLE\2020-1\BCC\BCC Adoption Small Scale July 28, 2020\Facilities Responses\EPD\2020-1 Small Scale EPD Comments.doc

XVII for requirements of Individual On-Site Sewage Disposal as well as the FDOH.

16) Amendment #2020-1-S-6-3

Waste Pro Southeast

FLU from Neighborhood Residential (NR) to Commercial (C)

Zoning C-3 (Wholesale Commercial)

Proposed Development: Compressed Natural Gas (CNG) Station, truck parking, offices;

Permitted (1.5 FAR) 126,759 sq. ft. commercial development

Owner: Waste Pro Southeast Agent: Harland Chadbourne

Parcels: 34-22-29-6316-00-252 (portion) **Address:** 1400 S Orange Blossom Trail

District: 6 **Area:** 1.94 acres

EPD Comments:

The project site is located within the Holden Heights ROCC (Redeveloping Orange County Communities) per Orange County Board of County Commissioners resolution #2007-M-31 approved on 8/28/2007, designating certain land as a Brownfield Area for the purpose of environmental remediation, rehabilitation and economic development pursuant to Section 376.80(2)(c), Florida Statutes.

Vehicle refueling stations and associated storage are exempt from air quality management permitting requirements per Rule 62-210.300(3)(a)19., F.A.C., as long as they remain below the Title V major source thresholds.

Pressurized vessels are not regulated under storage tanks rules other than registration.

The facility does not require a solid waste management facility permit under Orange County Code Chapter 32 Article V as long as it is not the intent of this application to allow the operation of a solid waste management facility, including but not limited to a transfer station.

17) Amendment #2020-1-S-6-4

Burroughs Drive Retail

FLU from Medium Density Residential (MDR) to Commercial (C)

Zoning: C-1 (Retail Commercial District)

Proposed Development: Up to 14,000 sq. ft. of C-1 retail uses

Owner: Virtus North America, LLC Agent: Andrea Cardo, Interplan, LLC

Parcels 13-22-28-0000-00-044

Address: Burroughs Dr, west of Environs Blvd, east of N. Hiawassee Rd, north of Silver Star Rd

District: 6

Area: 1.42 gross acres

7/15/20 Page 12 of 14 \\ocnas\Planning\Comp_Planning\AMENDMENT CYCLE\2020-1\BCC\BCC Adoption Small Scale July 28, 2020\Facilities Responses\EPD\2020-1 Small Scale EPD Comments.doc

EPD Comments:

This site is located within the Wekiva Study Area, as established by the Wekiva Parkway and Protection Act, Section 369.316 F.S. Special area regulations apply. These requirements may reduce the net developable acreage. Regulations include, but are not limited to: septic tank criteria, open space requirements, stormwater treatment, upland preservation, setbacks related to karst features and the watershed, and aquifer vulnerability. In addition to the state regulations, local policies are included in Orange County Comprehensive Plan 2010-2030, Future Land Use Element (but not limited to) Objective FLU6.6 Wekiva and the related policies.

The project site is located within the Pine Hills ROCC (Redeveloping Orange County Communities) per Orange County Board of County Commissioners resolution #2013-M-14 approved on 4/23/2013, designating certain land as a Brownfield Area for the purpose of environmental remediation, rehabilitation and economic development pursuant to Section 376.80(2)(c), Florida Statutes.

Development of the subject property shall comply with all state and federal regulations regarding wildlife and plants listed as imperiled (endangered, threatened, or species of special concern.) The applicant is responsible to determine the presence of listed species and obtain any required habitat permits from the U.S. Fish and Wildlife Service (USFWS) and/or the Florida Fish & Wildlife Conservation Commission (FWC).

All development is required to treat runoff for pollution abatement purposes. Discharge that flows directly into wetlands or surface waters without pretreatment is prohibited. Reference Orange County Code Sections 30-277 and 30-278.

Any miscellaneous garbage, hazardous waste, yard waste (including excess fertilizers, herbicides and pesticides), and construction or demolition debris shall be disposed of off-site according to the solid waste and hazardous waste regulations. Call the Orange County Solid Waste Hotline at 407-836-6601 for information.

18) Amendment #2020-1-S-6-5

RZ-20-04-075 Truck Parking

FLU from Low Density Residential (LDR) to Industrial (IND)

Rezoning from R-1 (Single-Family Dwelling District) to I-2/I-3 (Industrial District)

Proposed Development: Truck parking, Permitted: (.75 FAR) 7,514 sq. ft. commercial/industrial

Owner: Debicai Lachman Agent: Debicai Lachman

Parcels: 30-22-29-6244-03-050/070 **Address:** 318 & 324 Metcalf Ave

District: 6 **Area:** 0.23 acre

EPD Comments:

If a septic system is required or in use, the applicant shall notify the Florida Department of Health (FDOH), Environmental Health Division (407-858-1497), about the septic system permit application, modification or abandonment. Also refer to Orange County Code Chapter 37, Article XVII for requirements of Individual On-Site Sewage Disposal as well as the FDOH.



ORANGE COUNTY FIRE RESCUE DEPARTMENT Jacob Lujan, Planning and Technical Services Division

6590 Amory Court Winter Park, FL 32792 (407) 836-9893 Fax (407) 836-9106 Jacob.Lujan@ocfl.net

February 7, 2020 Date:

Christopher DeManche, Planner III To:

Orange County Planning Division

From: Jacob Lujan, Compliance and Planning Administrator

Planning & Technical Services—Orange County Fire Rescue Department

Facilities Analysis 2020-1 Small Scale Cycle Amendments Fire Rescue Comments Subject:

Amendment #	Fire Station First Due	Distance from Fire Station	Est. Emergency Travel Time	Current Density	Travel Time Benchmark
2020-1-S-1-1 (Wadina Office Project)	33	3.1 miles	8 min	Urban Low	7 min
2020-1-S-1-2 (Buena Vista Commons)	36	2.0 miles	6 min	Urban Low	7 min
2020-1-S-1-3 (Luv n Care)	33	2.6 miles	6 min	Urban Low	7 min
2020-1-S-1-4 (Sheen Villas)	36	3.1 miles	4 min	Urban Low	7 min
2020-1-S-1-5	32	3.7 miles	8 min	Rural High	9 min
2020-1-S-2-1 (Smith Property)	27	4.2 miles	10 min	Urban Low	7 min
2020-1-S-2-2 (Jolieview Place)	27	2.0 miles	4 min	Urban High	5 min
2020-1-S-2-3 (Kings Landing)	40	2.4 miles	5 min	Urban High	5 min
2020-1-S-3-1 (fka 2019-2-S-3-5) Celenza Property	71	0.8 miles	2 min	Urban Low	7 min
2020-1-S-3-2 (Valencia College Lane)	63	3.1 miles	6 min	Urban High	5 min
2020-1-S-3-4 (2500 S. Bumby Ave.)	72	2.6 miles	6 min	Urban High	5 min
2020-1-S-4-1 (The Gardens at Waterford Lakes)	83	1.3 miles	4 min	Urban High	5 min
2020-1-S-5-1 (3210 Rouse Road Retail)	67	0.6 miles	1 min	Urban Low	7 min

2020-1-S-5-2 (Colonial Student Housing)	80	0.6 miles	1 min	Urban Low	7 min
2020-1-S-6-2 (430 S Rio Grande Ave)	50	1.0 miles	3 min	Urban High	5 min
2020-1-S-6-3 (Waste Pro)	50	1.2 miles	3 min	Urban Low	7 min
2020-1-S-6-4 (Burroughs Drive)	42	1.3 miles	3 min	Urban High	5 min
2020-1-S-6-5 (Truck Parking)	30	1.0 miles	3 min	Urban Low	7 min

Four of the proposed amendments present response challenges for the Orange County Fire Rescue Department (OCFRD). The most significant of these is the Smith Property, with an estimated travel time of ten minutes. Because this property is within a county enclave surrounded by the City of Apopka, the possibility of a new OCFRD fire station in the area is extremely low.

Although the Wadina Office Project exceeds the time travel benchmark for the closest Orange County fire station, it lies in an area where OCFRD has currently established an automatic aid relationship with the Ocoee Fire Department. This agreement is subject to change at any time, and currently includes a fire engine response but not an ambulance (which would still be provided by OCFRD). The estimated travel time from the nearest Ocoee fire station is five minutes.

OCFRD currently has no plans for new stations that would provide improved service delivery to the Valencia College Lane or S. Bumby Avenue sites.

Also of note is Amendment 2020-1-S-1-5. Depending upon the scale of this development, it could potentially increase the density for that area to Urban Low, in which case the estimated travel time would exceed the benchmark. This would be mitigated, however, by the planned relocation of Station 32.

c: Anthony Rios, Division Chief



PARKS AND RECREATION DIVISION

MATT SUEDMEYER, MANAGER

4801 W Colonial Drive, Orlando. FL 32808 407-836.6200 • FAX 407-836.6210 • http://www.orangecountyparks.net

February 18, 2020

TO: Alberto Vargas, Manager, Planning

FROM: Cedric M. Moffett, Principal Planner, Parks and Recreation

SUBJECT: Facilities Analysis and Capacity Report

2020-1 Small Scale Cycle Comprehensive Policy Plan Amendments

The Parks and Recreation Division have reviewed the 2020-1 Small Scale Cycle Comprehensive Policy Plan Amendments. Based on the information provided the development impacts do not exceed our countywide available parkland capacity (see attached chart), however, the projects still need to meet applicable development requirements for parks and recreation. As per usual we only analyzed the impact of the residential amendments.

The Future Land Use Amendment maps have been compared to our existing and proposed park and trail facilities and there are no direct impacts.

CM:cm

c: Matt Suedmeyer, Manager, Parks and Recreation Regina Ramos, Project Manager, Parks and Recreation File: Comp Plan Amendments

Facilities Analysis and Capacity Report 2020-1 Smale Scale Cycle Comprehensive Policy Plan Amendments (Amendments with Parks Level-of-Service Impacts)

Amendment Number	Proposed Future Land Use	Residential Dwelling Units	Population (2.56/unit)	Active Recreation Acreage Impact (1.5 ac/1,000 pop)	Resource Recreation Acreage Impact (6.0 ac/1,000 pop)
2020-1-S-1-4(Sheen Villas)	Planned Development (PD)	40	102.4	0.154	0.614
2020-1-S-2- 2(Jolieview Place)	Low-Medium Density Residential (LMDR)	5	12.8	0.019	0.077
2020-1-S-2-3(Kings Landing)	Low-Medium Density Residential (LMDR)	70	179.2	0.269	1.075
2020-1-S-3-2(Valencia College Lane)	Planned Development- Medium-High Density Residential (PD-MHDR)	252	645.12	0.968	3.870
2020-1-S-4-1(The Gardens at Waterford Lakes)	Medium Density Residential (MDR)	63	161.28	0.242	0.968
2020-1-S-5-2(Colonial Student Housing)	Planned Development-High Density Residential (PD- HDR) (Student Housing)	680	680	1.020	4.080
2020-1-S-6-2(430 S Rio Grande Ave)	Low-Medium Density Residential (LMDR)	2	5.12	0.008	0.012
		Total Acrea	ge Impact	2.680	10.696
		Available Capacity (as of July 2019)		377.440	7584.570



ORANGE COUNTY SHERIFF'S OFFICE

INTEROFFICE MEMORANDUM

February 7, 2020

TO:

Christopher M. DeManche

Orange County Planning Division

FROM:

Daniel Divine, Manager

Research & Development

SUBJECT:

2020-1 Small Scale Comprehensive Policy Plan Amendments (CPPA)

As requested, we have reviewed the impact of the existing and proposed development scenarios related to the 2020-1 Small Scale Comprehensive Policy Plan Amendments (CPPA). Based on the proposed development scenarios, the Sheriff's Office staffing needs are 1.94 deputies and 0.88 support personnel to provide the standard level of service (LOS) to these developments. The development scenarios for existing did not generate the need for additional personnel.

Comprehensive Policy Plan Amendment #2020-1-S-2-1 is a proposed commercial modular office, #2020-1-S-2-2 and #2020-1-S-2-3 are proposed multifamily developments. These developments are located in Sheriff's Office Patrol Sector One. Sector One is located in the northwestern portion of Orange County and is approximately 116.588 square miles. In 2019 the Sheriff's Office had 1,307,923 calls for service and 148,313 of these calls were in Sector One. In 2019 the average response times to these calls were 00:16:54 minutes for Code 1 [non emergency service calls]; 00:30:51 minutes Code 2 [non life threatening emergency calls]; and 00:06:42 minutes Code 3 [life-threatening emergency calls].

Comprehensive Policy Plan Amendments #2020-1-S-3-2 is a proposed multi-family use development, #2020-1-S-4-1 and #2020-1-S-5-1 are proposed commercial use developments and #2020-1-S-5-2 is a proposed student housing and apartment use development. These developments are in Sheriff's Office Patrol Sector Two. Sector Two is located in the eastern portion of Orange County and is approximately 400.285 square miles, our largest sector geographically. In 2019 Sector Two had 270,141 calls for service. In 2019 the average response times to these calls were 00:18:01 minutes Code 1; 00:30:15 minutes Code 2; and 00:06:30 minutes Code 3.

Comprehensive Policy Plan Amendments #2020-1-S-1-1 and #2020-1-S-1-3 are proposed office use developments and #2020-1-S-6-4 is a proposed commercial use development located in Sector Three. Sector Three is situated in the Middle Western portion of Orange County and is approximately 82.745 square miles. In 2019 Sector Three had 176,334 calls for service. In 2019 the average response times to these calls were 00:17:56 minutes for Code 1; 00:30:29 minutes for Code 2; and 00:06:31 minutes for Code 3.

Christopher M. Demanche February 7, 2020 Page 2 of 2

Comprehensive Policy Plan Amendment #2020-1-S-3-4 is a proposed office use development and #2020-1-S-6-2 is a proposed single family use development. These developments are located in Sector Four. Sector Four is centrally located and is approximately 70.534 square miles. In 2019 Sector Four had 255,630 calls for service. In 2019 the average response times to these calls were 00:22:04 minutes for Code 1; 00:36:27 minutes Code 2; and 00:06:20 for minutes Code 3.

Comprehensive Policy Plan Amendment #2020-1-S-1-2 is a proposed commercial use development located in Sector Five. In 2019 Sector Five had 125,389 calls for service. In 2019 the average response times to these calls were 00:11:07 minutes for Code 1; 00:11:10 minutes Code 2; and 00:04:18 minutes Code 3.

Comprehensive Policy Plan amendment #2020-1-S-1-4 has 10 proposed dwellings units located in Sector Six. Sector Six is located in the Southern portion of Orange County and is approximately 31.472 square miles. The Cities of Bay Lake and Lake Buena Vista are within this sector. In 2019 Sector Six had 136761 calls for service. In 2019 the average response times to these calls were 00:12:22 minutes for Code 1; 00:15:24 minutes Code 2; and 00:06:37 minutes Code 3.

The Orange County Sheriff's Office measures service requirements based on the number of calls for service generated and the number of staff needed to respond to those calls. All development generates impact, but at varying levels. In the 2018 update to the Law Enforcement Impact Fee Ordinance, the Sheriff's Office Level of Service was 282 calls for service per sworn officer per year. Support personnel are calculated by applying 45.4% to the sworn officer requirement. The 'formula' is land use x unit of development x calls per unit divided by 282 = number of deputies required for that development. The 'formula' for the number of support personnel required is the number of deputies * 45.4 percent. These calculations are obtained from Orange County's Law Enforcement Impact Fee Study and Ordinance.

Impact fees address capital cost only. All other costs must be requested from the Board of County Commissioners including salaries and benefits.

As stated before, all new development creates new calls for service, which in turn creates a need for new additional manpower and equipment. If calls for service increase without a comparable increase in manpower our response times are likely to increase.

If you wish to discuss this information, please contact me or Belinda Atkins at 407 254-7470.

DPD/bga

Attachments

cc: Undersheriff Mark J. Canty, Chief Deputy Nancy Brown, Chief Deputy Larry G. Zwieg, Major Angelo L. Nieves, Major Rick Meli, Captain Mariluz Santana, CALEA 15.1.3

AMENDMENT 2020-1-S-1-1 (Wadina Office Project)

PROJECT SPECIFICS

Parcel ID:	28-22-28-6689-13-190
Location:	3750 Old Winter Garden Road; South of Old Winter Garden Rd., West of Rowe Ave., north of Market St., and east of Division Ave.
Acreage:	0.20 (gross)
Request FLUM:	From: Low Density Residential (LDR)
	To: Office (O)
Request Zoning:	From: A-1 (Citrus Rural District)
	To: P-O (Professional Office District)
Existing Development:	Undeveloped
Development Permitted Under Current FLUM:	1 single-family residence
Proposed Density/Intensity:	8,712 sq. ft. office building (1.0 FAR)

Trip Generation (ITE 10th Edition)

The deficiation (TE 10 Edition)			
Land Use Scenario	PM Pk. Hr. Trips	% New Trips	New PM Pk. Hr. Trips
Allowed Use under current FLUM: 1 SF DU	1	100%	1
Existing Use: Undeveloped			
Proposed Use: 8,712 sq. ft. office building	11	92%	10
Net New Trips (Proposed Development less Allowable Development): 10-1=9			

Future Roadway Network

Road Agreements: None

Planned and Programmed Roadway Improvements: None

Right of Way Requirements: None

Summary

The applicant is requesting to change 0.20 acres from LDR to Office and requests approval to develop an 8,712 sq. ft. office building.

Analysis of the project trips from the currently approved under future land use versus the proposed use indicates that the proposed development will result in an increase in the number of pm peak trips and therefore will impact the area roadways. However, project trips are well below the 3% significance level on all segments.

However, based on the Concurrency Management System Database, not all roadways within the project impact area operate at acceptable levels of service and capacity is available to be encumbered.

- The subject property not located within the County's Alternative Mobility Area.
- The subject property is not located along a backlogged/constrained facility or multimodal corridor.
- The allowable development based on the approved future land use will generate 1 pm peak hour trip.
- The proposed use will generate 10 pm peak hour trips resulting in a net increase of 9 pm peak hour trips.
- The subject property is located adjacent to Old Winter Garden Road, a 4-lane Urban Class I road. Based on the Concurrency Management System (CMS) database dated 03-03-2020, this roadway currently operates at Level of Service C and capacity is available to be encumbered. All other roadway segments within the project impact area currently do operate at acceptable levels of service. This information is dated and is subject to change.
- Background traffic was developed based on the annual growth rates based on historical AADT within the project's
 impact area. Committed trips were used if they exceed background traffic volumes developed with annual growth
 rates to account for growth in the area.
- Analysis of short term (5 year) conditions indicate that all roadway segments within the project impact area will continue to operate at acceptable levels of service with and without the proposed development, with the exception

of Florida's Turnpike from East-West Expwy to Lake County Line, which will fail due to background traffic.

Final permitting of any development on this site will be subject to review and approval under capacity constraints of the County's Transportation Concurrency Management System. Such approval will not exclude the possibility of a proportionate share payment in order to mitigate any transportation deficiencies. Finally, to ensure that there are no revisions to the proposed development beyond the analyzed use, the land use will be noted on the County's Future Land Use Map or as a text amendment to the Comprehensive Policy Plan.

AMENDMENT 2020-1-S-1-2 (Buena Vista Commons)

PROJECT SPECIFICS

Parcel ID: 15-24-28-1080-01-000 Location: 11444 S. Apopka Vineland Rd: Generally located south of Daryl Carter Parkway and north of Palm Parkway on S. Apopka Vineland Rd Acreage: 1.68 acres (Comp Plan Amendment); 8.52 (PD) Request FLUM: From: Office (O) To: Activity Center Mixed Use (ACMU) From: Planned Development Request Zoning: Planned Development professional offices **Existing Development: Development Permitted** 91,476 sq. ft. of office uses **Under Current FLUM:** Proposed Density/Intensity: 219,542 sq. ft. of non-residential (max under ACMU);

Trip Generation (ITE 10th Edition)

Tip deficiation (TE 10 Edition)			
Land Use Scenario	PM Pk.	% New	New PM Pk.
	Hr. Trips	Trips	Hr. Trips
Existing Allowance: 17,611 SF Professional offices (per consultant study)	22	92%	20
Existing Use: professional offices			
Proposed Use: 219,542 sq. ft. of non-residential;	150	56%	84
PD rezoning request is limited to 17,611 sq. ft. of commercial uses Building 1 & 2			
Net New Trips (Proposed Development less Allowable Development): 84-20=64			

PD rezoning request is limited to 17,611 sq. ft. of commercial uses Building 1 & 2

Future Roadway Network

Road Agreements: None

Planned and Programmed Roadway Improvements: None

Right of Way Requirements: None

Summary

The applicant is requesting to change 1.68 acres from Office to ACMU and requests approval to develop up to 219,542 sq. ft. of non-residential (maximum for ACMU). The PD rezoning request is limited to 17,611 sq. ft. of commercial uses for the existing Building 1 & 2.

Analysis of the project trips from the currently approved under future land use versus the proposed use indicates that the proposed development will result in an increase in the number of pm peak trips and therefore will impact the area roadways.

Based on the Concurrency Management System Database, all roadways within the project impact area operate at acceptable levels of service, however due to committed trips, capacity is not available to be encumbered.

- The subject property is not located within the County's Alternative Mobility Area.
- The subject property is not located along a backlogged/constrained facility or multimodal corridor.
- The allowable development based on the approved future land use will generate 20 pm peak hour trips.
- The proposed use will generate 84 pm peak hour trips resulting in a net increase of 64 pm peak hour trips.
- The subject property is located adjacent to Apopka-Vineland Road, a 4-lane Urban Class I road. Based on the Concurrency Management System (CMS) database dated 03-16-2020, this roadway currently operates at Level of Service C and capacity is available to be encumbered. All other roadway segments within the project impact area do operate at acceptable levels of service. This information is dated and is subject to change.
- Background traffic was developed based on the annual growth rates based on historical AADTs within the project's
 impact area. Committed trips were used if they exceed background traffic volumes developed with annual growth
 rates to account for growth in the area.

- Analysis of short term (5 year) conditions indicate that not all roadway segments within the project impact area will
 continue to operate at acceptable levels of service with and without the proposed development. The following are
 expected to fail as a result of background traffic growth:
 - 1. Winter Garden-Vineland Rd from I-4 to Apopka-Vineland Rd and from Apopka-Vineland Rd to Buena Vista Dr.

The deficiencies on these roadway segments will occur with and without the addition of the proposed project trips.

Final permitting of any development on this site will be subject to review and approval under capacity constraints of the county's Transportation Concurrency Management System. Such approval will not exclude the possibility of a proportionate share payment in order to mitigate any transportation deficiencies. Finally, to ensure that there are no revisions to the proposed development beyond the analyzed use, the land use will be noted on the County's Future Land Use Map or as a text amendment to the Comprehensive Policy Plan.

AMENDMENT 2020-1-S-2-2 (Jolieview)

PROJECT SPECIFICS

Parcel ID: 11-21-28-0000-00-058 Location: 310 S. Lake Pleasant Rd.; Generally located on the west side of S. Lake Pleasant Rd., north of E. Semoran Blvd., south of Wekiva Crossing Blvd., and east of Semoran Commerce Pl. Acreage: 0.50 Request FLUM: From: Office (O) To: Low-Medium Density Residential (LMDR) From: P-O (Professional Office District) Request Zoning: To: R-2 (Residential District) **Existing Development:** Undeveloped **Development Permitted** Up to 20,418 sq. ft. of office uses **Under Current FLUM:** Proposed Density/Intensity: Proposed: Up to 5 duplex dwelling units Permitted: Up to 3 duplex units

Trip Generation (ITE 10th Edition)

Land Use Scenario	PM Pk.	% New	New PM Pk.
	Hr. Trips	Trips	Hr. Trips
Existing FLUM Allowance: 20.4 KSF Office	25	92%	23
Existing Use: Undeveloped			
Proposed Use: Up to 5 duplex dwelling units (Assumed 10 MF DU)	8	100%	8
Net New Trips (Proposed Development less Allowable Development): 8-23=-15			

Future Roadway Network

Road Agreements: None

Planned and Programmed Roadway Improvements: None

Right of Way Requirements: None

Summary

The applicant is requesting to change 0.50 acres from Office to LMDR and requests approval to develop an up to 5 duplex units.

Analysis of the project trips from the currently approved under future land use versus the proposed use indicates that the proposed development will result in a decrease in the number of pm peak trips and therefore will not impact the area roadways.

However, based on the Concurrency Management System Database, all roadways within the project impact area operate at acceptable levels of service and capacity is available to be encumbered.

- The subject property not located within the County's Alternative Mobility Area.
- The subject property is not located along a backlogged/constrained facility or multimodal corridor.
- The allowable development based on the approved future land use will generate 23 pm peak hour trips.
- The proposed use will generate 8 pm peak hour trips resulting in a net decrease of 15 pm peak hour trips.
- The subject property is located adjacent to Semoran Blvd, an 8-lane Urban Class I road. Based on the Concurrency Management System (CMS) database dated 03-03-2020, this roadway currently operates at Level of Service C and capacity is available to be encumbered. All other roadway segments within the project impact area do operate acceptable levels of service. This information is dated and is subject to change.
- Background traffic was developed based on the annual growth rates based on historical AADT within the project's impact area. Committed trips were used if they exceed background traffic volumes developed with annual growth rates to account for growth in the area.
- Analysis of short term (5 year) conditions indicate that all roadway segments within the project impact area will

continue to operate at acceptable levels of service with and without the proposed development.

Final permitting of any development on this site will be subject to review and approval under capacity constraints of the county's Transportation Concurrency Management System. Such approval will not exclude the possibility of a proportionate share payment in order to mitigate any transportation deficiencies. Finally, to ensure that there are no revisions to the proposed development beyond the analyzed use, the land use will be noted on the County's Future Land Use Map or as a text amendment to the Comprehensive Policy Plan.

AMENDMENT 2020-1-S-2-3 (Kings Landing PD)

PROJECT SPECIFICS

Parcel ID: 01-22-28-0000-00-009

Location: N Powers Drive

Acreage: 8.97

Request FLUM: From: Low Density Residential (LDR)

To: Low-Medium Density Residential (LMDR)

Request Zoning: From: A-1

To: PD (Planned Development District)

Existing Development: Undeveloped

Existing Development: Undeveloped

Development Permitted Up to 4 du/ac

Under Current FLUM:

Proposed Density/Intensity: Up to 10 du/ac (41 SF DU proposed)

Trip Generation (ITE 10th Edition)

The deficiation (TE 10 Edition)			
Land Use Scenario	PM Pk. Hr. Trips	% New Trips	New PM Pk. Hr. Trips
Development Permitted Under Current FLUM: Up to 4 du/ac (16 SF DU)	17	100%	17
Existing Use: Undeveloped			
Proposed Use: Up to 10 du/ac (41 SF DU)	43	100%	43
Net New Trips (Proposed Development less Allowable Development): 43-17=26			

Future Roadway Network

Road Agreements: None

Planned and Programmed Roadway Improvements: None

Right of Way Requirements: None

Summary

Note: This is in the AMA, however a study was submitted including a segment capacity analysis which is also summarized below.

The applicant is requesting to change 4.22 acres from PD to PD and requests approval to develop up to 10 dwelling units an acre.

Analysis of the project trips from the currently approved future land use versus the proposed use indicates that the proposed development will result in an increase in the number of pm peak trips and therefore will impact the area roadways.

However, based on the Concurrency Management System Database, all roadways within the project impact area operate at acceptable levels of service and capacity is available to be encumbered.

- The subject property is located within the County's Alternative Mobility Area.
- The subject property is not located along a backlogged/constrained facility or multimodal corridor.
- The allowable development based on the approved future land use will generate 17 pm peak hour trips.
- The proposed use will generate 43 pm peak hour trips resulting in a net increase of 26 pm peak hour trips.
- The subject property is located adjacent to Winter-Garden Vineland Road, a 4-lane Horizons West Class 1 road. Based on the Concurrency Management System (CMS) database dated 11-20-2020, this roadway currently operates at Level of Service E and capacity is not available to be encumbered due to committed trips. This information is dated and is subject to change.
- Background traffic was developed based on the 6% annual growth rate based on historical AADT within the project's impact area. Committed trips were used if they exceed background traffic volumes developed with annual growth rates to account for growth in the area.
- Analysis of short term (5-year) conditions indicate that Winter-Garden Vineland Rd. is projected to fail due to committed trips, with or without the addition of the proposed project trips.

- Analysis of long term (10 year) conditions indicate that Winter-Garden Vineland Rd. is projected to fail due to committed trips, with or without the addition of the proposed project trips.
- A survey of existing sidewalks and pedestrian facilities was conducted using aerial photography in addition to a field visit within a quarter-mile radius of the site. Power Dr. is improved with county maintained sidewalks on both sides of the road and crosswalks at major intersections. On the south side of Clarcona-Ocoee Rd. there are county maintained sidewalks and on the north side is an 8-foot wide concrete paved trail. Residential communities are also intermittently improved with sidewalks. A signalized pedestrian crossing is provided at the intersection of Clarcona-Ocoee Rd. and Powers Dr. to the north of the site. A mid-block pedestrian crossing is provided on Powers Drive at Fox Briar Tr., to the south.
- There are no dedicated bicycle lanes or paths in the vicinity of the site other than the trail on the north side of Clarcona-Ocoee Rd.
- The area is served by Lynx 443 Winter Park/Pine Hills, running on Powers Drive and Clarcona-Ocoee Rd. There exist four (4) bus stops along Powers Drive, all of which are simple pole stops without any amenities.
- It should be noted that the northbound bus stop at Fox Briar Trail appears to be in disrepair and is missing the Lynx sign designating it as a stop.

AMENDMENT 2020-1-S-3-2 (Valencia College Lane)

PROJECT SPECIFICS

Parcel ID:	24-22-30-0000-00-005
Location:	8751 Valencia College Lane; generally located north of Valencia College Lane, west of State Road 417 and east of John Wesley Way
Acreage:	7.83 gross/7.2 net ac.
Request FLUM:	From: Planned Development-Commercial (PD-C)
	To: Planned Development-Medium-High Density Residential (PD-MHDR)
Request Zoning:	From: PD (Planned Development District) (Valencia College Lane PD/LUP)
	To: PD (Planned Development District (Valencia College Lane PD/LUP)
Existing Development:	Undeveloped land
Development Permitted Under Current FLUM:	Up to 75,000 square feet of C-1 uses, with restrictions
Proposed Density/Intensity:	Up to 252 multi-family dwelling units

Trip Generation (ITE 10th Edition)

mp deneration (TE 10 Edition)			
Land Use Scenario	PM Pk.	% New	New PM Pk.
	Hr. Trips	Trips	Hr. Trips
Existing Allowable Use: 512 KSF of Commercial (per the traffic study)	1606	-	1606
Existing Use: Undeveloped land			
Proposed Use: 274 multi-family dwelling units (per the traffic study)	121	100%	121
Net New Trips (Proposed Development less Allowable Development): 1606-121= (-	1525)		

Future Roadway Network

Road Agreements: None

Planned and Programmed Roadway Improvements: Valencia College Lane, from SR 417 to Goldenrod Rd., is on the 10-year Long-term Transportation Program. Design is slated for 2025 and construction is anticipated to be completed by 2028 Right of Way Requirements: None

Summary

The applicant is requesting to change 7.2 acres from PD-C to PD-MHDR and request approval to develop up to 274 multifamily dwelling units.

Analysis of the project trips from the currently approved under future land use versus the proposed use indicates that the proposed 252 multi-family dwelling units will result in net decrease in the number of pm peak trips and therefore, there is no impact to the study area roadways.

- The subject property is located within the County's Alternative Mobility Area.
- The allowable development based on the approved future land use will generate 1606 pm peak hour trip.
- The proposed use will generate 121 new pm peak hour trips resulting in net decrease of 1525 pm peak hour trips.
- The subject property is located adjacent to Valencia College Ln, a 4-lane road.
- The following is a list of alternative modes within the project area: There are existing County maintained sidewalks for the entire length of Valencia College Drive within the one-quarter mile study radius and continues both east and west outside the study radius. Sidewalk also exists on both sides of William C. Coleman Drive. There are accessible crosswalks serving east/west pedestrians along the roadway, but no north/south crossings within one-half mile to the site at this time. The nearest existing trail is the Little Econ Greenway Trail, which is approximately 1.3 miles north of the site. The Azalea Park Trail is proposed to be approximately 1 mile west of the proposed site. LYNX bus link 15 services the area. This LYNX route provides connections to destinations including LYNX Central Station, AdventHealth East Orlando, and Valencia College East. There are 2 bus stops (0 sheltered) within the project area. Several more stops (benches) and one shelter exist along Valencia College Ln outside of the quarter mile study radius.
- There are dedicated bicycle lanes within the project impact area along Valencia College Ln and William C. Coleman Dr. on both sides of the road.

•	Final permitting of any development on this site will be subject to further review and approval by Transportation Planning.

AMENDMENT 2020-1-S-4-1 (2500 S. Bumby Ave.)

PROJECT SPECIFICS

Parcel ID:	06-23-30-1420-02-011
Location:	2500 S. Bumby Ave.; Generally located on the west side of S. Bumby Ave., south of E. Crystal Lake Ave., east of Gowen St., and north of E. Jersey Ave.
Acreage:	0.17 gross
Request FLUM:	From: Low-Medium Density Residential (LMDR)
	To: Office (O)
Request Zoning:	From: R-3 (Multiple-Family Dwelling District)
	To: P-O (Professional Office District)
Existing Development:	1 Single-family residence
Development Permitted Under Current FLUM:	1 Single-family residence
Proposed Density/Intensity:	1,900 sq. ft. office building

Trip Generation (ITE 10th Edition)

Land Use Scenario	PM Pk.	% New	New PM Pk.
	Hr. Trips	Trips	Hr. Trips
Existing Use/Existing Allowable Development: 1 Single-family residence	1	100%	1
Proposed Use: 1,900 sq. ft. office building	3	92%	3
Net New Trips (Proposed Development less Allowable Development): 3-1=2			

Future Roadway Network

Road Agreements: None

Planned and Programmed Roadway Improvements: None

Right of Way Requirements: None

Summary

The applicant is requesting to change 0.17 acres from LMDR to Office and requests approval to develop a 1,900 sq. ft. office building.

Analysis of the project trips from the currently approved under future land use versus the proposed use indicates that the proposed office building will result in an increase of 2 pm peak trips and therefore has an insignificant impact on the study area roadways.

However, based on the Concurrency Management System Database, all roadways within the project impact area do operate at acceptable levels of service and capacity is available to be encumbered. Note:

- The subject property is located within the County's Alternative Mobility Area.
- The allowable development based on the approved future land use will generate 1 pm peak hour trip.
- The proposed use will generate 3 new pm peak hour trips resulting in net increase of 2 pm peak hour trips.
- The subject property is located adjacent to S Bumby Avenue, a 2-lane Urban Class II road. This facility currently does not have any deficient roadway segments within the project's impact area.
- The following is a list of alternative modes within the project area: There are existing county maintained sidewalks along S Bumby Ave. (both sides S of E Crystal Lake Ave. and N of E Grant Ave.), E Grant Ave. (E of S Bumby Ave.) and E Michigan St. (E of S Bumby Ave.), Clark St., and Fielding Ct. There are existing city maintained sidewalks along E Michigan St. (W of S Bumby Ave.). There exist marked crosswalks at the intersection of E Michigan St and S Bumby Ave to the South, and E Grant Ave and S Bumby Ave to the North. The intersections along S Bumby Ave between E Michigan St and E Grant Ave do not have any marked crosswalks. LYNX bus link 3 Lake Margaret services the area. There are (8) bus stops (1 sheltered) within the project area.
- There are not any bicycle routes/lanes within the project impact area.

AMENDMENT 2020-1-S-4-1 (The Gardens at Waterford Lakes)

PROJECT SPECIFICS

Parcel ID: 26-22-31-0000-00-014 Location: 707 Woodbury Road; Generally located south of Lake Underhill Road, east of Woodbury Road, north of Woodbury Pines Circle, and east of Lexingdale Drive Acreage: 1.8 (gross) Request FLUM: From: Low-Medium Density Residential (LMDR) To: Medium Density Residential (MDR) From: R-2 (Residential District) Request Zoning: To: PD (Planned Development) Undeveloped **Existing Development: Development Permitted** Up to 18 dwelling units **Under Current FLUM:**

Trin Generation (ITF 10th Edition)

Proposed Density/Intensity:

Trip deficiation (TE 10 Edition)			
Land Use Scenario	PM Pk.	% New	New PM Pk.
	Hr. Trips	Trips	Hr. Trips
Existing FLUM Allowance: 18 MF DU	13	100%	13
Existing Use: Undeveloped			
Proposed Use: Up to 63 Senior Attached dwelling units	17	100%	17
Net New Trips (Proposed Development less Allowable Development): 17-13=4			

Future Roadway Network

Road Agreements: None

Planned and Programmed Roadway Improvements: Woodbury Road RCA. The widening of Woodbury Road to a four-lane divided roadway from Lake Underhill Road to State Road (SR) 50. The study will also evaluate improvements to the intersection of Waterford Lakes Parkway and Woodbury Road. The RCA study is anticipated to begin May 2020 and to be completed by the end of July 2021. Construction is anticipated to begin 2026 and be completed by 2028.

Right of Way Requirements: Yes, Right-of-way needed for Woodbury Road and Lake Underhill Road intersection improvements.

Summary

The applicant is requesting to change 1.8 acres from LMDR to MDR and requests approval to develop an up to 63 dwelling units.

Analysis of the project trips from the currently approved under future land use versus the proposed use indicates that the proposed development will result in an increase in the number of pm peak trips and therefore will impact the area roadways.

However, based on the Concurrency Management System Database, not all roadways within the project impact area operate at acceptable levels of service and capacity is not available to be encumbered.

• The subject property not located within the County's Alternative Mobility Area.

Up to 63 dwelling units

- The subject property is not located along a backlogged/constrained facility or multimodal corridor.
- The allowable development based on the approved future land use will generate 13 pm peak hour trips.
- The proposed use will generate 17 pm peak hour trips resulting in a net increase of 4 pm peak hour trips.
- The subject property is located adjacent to Woodbury Road, a 2-lane Urban Class II road. Based on the Concurrency Management System (CMS) database dated 03-03-2020, this roadway currently operates at Level of Service D and capacity is available to be encumbered. All other roadway segments within the project impact area do not operate acceptable levels of service. This information is dated and is subject to change.
- Based on the concurrency management system database dated 03-03-2020, the following roadway segments are
 operating below the adopted level of service standard within the project impact area:
 - 1. Alafaya Tr. from Science Dr. to E Colonial Dr. and from Lake Underhill Rd to Curry Ford Rd

- 2. E Colonial Dr. from Avalon Park Blvd to South Tanner Rd
- 3. Lake Underhill Rd between Dean Rd and Rouse Rd
- 4. Woodbury Rd from Waterford Lakes Pkwy to E Colonial Dr.

This information is dated and subject to change.

- Background traffic was developed based on the larger of a 2% annual growth rate or historical AADT trends within the project's impact area. Committed trips were used if they exceed background traffic volumes developed with annual growth rates to account for growth in the area.
- Analysis of short term (5 year) conditions indicate that several roadway segments within the project area are projected to operate below the adopted level of service standard in the PM Peak Hour:
 - 1. Alafaya Tr. from Science Dr. to Golfway Blvd.
 - 2. Challenger Parkway from Woodbury Rd to Ingenuity Dr.
 - 3. E Colonial Dr. from Woodbury Rd to to Avalon Park Blvd
 - 4. Woodbury Rd from Lake Underhill Rd to E Colonial Dr.
- Analysis of long term analysis year (2030) indicated that the same deficiencies will continue on the current deficient roadway segments and the proposed project will NOT impact the failing segments. The following roadway segments are projected to operate below the adopted Level of Service standards:
 - 1. Alafaya Tr. from Science Dr. to Avalon Park Blvd.
 - 2. Avalon Park Blvd from E Colonial Dr. to Timber Springs/Crown Hill Rd
 - 3. Challenger Parkway from Woodbury Rd to Ingenuity Dr.
 - 4. Curry Ford Rd from Dean Rd to to Alafaya Tr.
 - 5. E Colonial Dr. from Rouse Rd to South Tanner Rd.
 - 6. Golfway Blvd from Woodbury Rd to Lone Palm Rd.
 - 7. Lake Pickett Rd from E Colonial Dr. to Kellygreen Drive/Seascape Ave.
 - 8. Woodbury Rd. from Golfway Blvd. to E Colonial Dr.

The deficiencies on these roadway segments will occur with and without the addition of the proposed project trips. These deficiencies can be attributed to background traffic. None of the net project trips per segment exceed the 3% of capacity significance level (highest @ 0.1%).

Final permitting of any development on this site will be subject to review and approval under capacity constraints of the county's Transportation Concurrency Management System. Such approval will not exclude the possibility of a proportionate share payment in order to mitigate any transportation deficiencies. Finally, to ensure that there are no revisions to the proposed development beyond the analyzed use, the land use will be noted on the County's Future Land Use Map or as a text amendment to the Comprehensive Policy Plan.

AMENDMENT 2020-1-S-4-1 (The Gardens at Waterford Lakes)

PROJECT SPECIFICS

Parcel ID: 26-22-31-0000-00-014 Location: 707 Woodbury Road; Generally located south of Lake Underhill Road, east of Woodbury Road, north of Woodbury Pines Circle, and east of Lexingdale Drive Acreage: 1.8 (gross) Request FLUM: From: Low-Medium Density Residential (LMDR) To: Medium Density Residential (MDR) From: R-2 (Residential District) Request Zoning: To: PD (Planned Development) **Existing Development:** Undeveloped **Development Permitted** Up to 18 dwelling units **Under Current FLUM:**

Trip Generation (ITE 10th Edition)

Proposed Density/Intensity:

The deficiation (TE 10 Edition)			
Land Use Scenario	PM Pk. Hr. Trips	% New Trips	New PM Pk. Hr. Trips
Existing FLUM Allowance: 18 MF DU	13	100%	13
Existing Use: Undeveloped			
Proposed Use: Up to 63 Senior Attached dwelling units	17	100%	17
Net New Trips (Proposed Development less Allowable Development): 17-13=4			

Future Roadway Network

Road Agreements: None

Planned and Programmed Roadway Improvements: Woodbury Road RCA. The widening of Woodbury Road to a four-lane divided roadway from Lake Underhill Road to State Road (SR) 50. The study will also evaluate improvements to the intersection of Waterford Lakes Parkway and Woodbury Road. The RCA study is anticipated to begin May 2020 and to be completed by the end of July 2021. Construction is anticipated to begin 2026 and be completed by 2028.

Right of Way Requirements: Yes, Right-of-way needed for Woodbury Road and Lake Underhill Road intersection improvements.

Summary

The applicant is requesting to change 1.8 acres from LMDR to MDR and requests approval to develop an up to 63 dwelling units.

Analysis of the project trips from the currently approved under future land use versus the proposed use indicates that the proposed development will result in an increase in the number of pm peak trips and therefore will impact the area roadways.

However, based on the Concurrency Management System Database, not all roadways within the project impact area operate at acceptable levels of service and capacity is not available to be encumbered.

• The subject property not located within the County's Alternative Mobility Area.

Up to 63 dwelling units

- The subject property is not located along a backlogged/constrained facility or multimodal corridor.
- The allowable development based on the approved future land use will generate 13 pm peak hour trips.
- The proposed use will generate 17 pm peak hour trips resulting in a net increase of 4 pm peak hour trips.
- The subject property is located adjacent to Woodbury Road, a 2-lane Urban Class II road. Based on the Concurrency Management System (CMS) database dated 03-03-2020, this roadway currently operates at Level of Service D and capacity is available to be encumbered. All other roadway segments within the project impact area do not operate acceptable levels of service. This information is dated and is subject to change.
- Based on the concurrency management system database dated 03-03-2020, the following roadway segments are
 operating below the adopted level of service standard within the project impact area:
 - 1. Alafaya Tr. from Science Dr. to E Colonial Dr.

- 2. Alafaya Tr. from Lake Underhill Rd to Curry Ford Rd
- 3. E Colonial Dr. from Avalon Park Blvd to South Tanner Rd
- 4. Lake Underhill Rd between Dean Rd and Rouse Rd
- 5. Woodbury Rd from Waterford Lakes Pkwy to E Colonial Dr.

This information is dated and subject to change.

- Background traffic was developed based on the larger of a 2% annual growth rate or historical AADT trends within the project's impact area. Committed trips were used if they exceed background traffic volumes developed with annual growth rates to account for growth in the area.
- Analysis of short term (5 year) conditions indicate that several roadway segments within the project area are projected to operate below the adopted level of service standard in the PM Peak Hour:
 - 1. Alafaya Tr. from Science Dr. to E Colonial Dr.
 - 2. Alafaya Tr. from E Colonial Dr. to Lake Underhill Rd.
 - 3. Alafaya Tr. from Lake Underhill Rd to Curry Ford Rd.
 - 4. Alafaya Tr. from Curry Ford Rd to Golfway Blvd
 - 5. Challenger Parkway from Woodbury Rd to Ingenuity Dr.
 - 6. E Colonial Dr. from Woodbury Rd to Lake Pickett Rd
 - 7. E Colonial From Lake Pickett Rd to Avalon Park Blvd
 - 8. Woodbury Rd from Lake Underhill Rd to Waterford Lakes Pkwy
 - 9. Woodbury Rd from Waterford Lakes Pkwy to E Colonial Dr.
- Analysis of long term analysis year (2030) indicated that the same deficiencies will continue on the current deficient roadway segments and the proposed project will NOT impact the failing segments. The following roadway segments are projected to operate below the adopted Level of Service standards:
 - 10. Alafaya Tr. from Science Dr. to E Colonial Dr.
 - 11. Alafaya Tr. from E Colonial Dr. to Lake Underhill Rd.
 - 12. Alafaya Tr. from Lake Underhill Rd to Curry Ford Rd.
 - 13. Alafaya Tr. from Curry Ford Rd to Golfway Blvd.
 - 14. Alafaya Tr. from Golfway Blvd to Avalon Park Blvd.
 - 15. Avalon Park Blvd from E Colonial Dr. to Waterford Chase Pkwy
 - 16. Avalon Park Blvd from Waterford Chase Pkwy to Timber Springs/Crown Hill Rd
 - 17. Challenger Parkway from Woodbury Rd to Ingenuity Dr.
 - 18. Curry Ford Rd from Dean Rd to Cypress Springs Pkwy
 - 19. Curry Ford Rd from Cypress Springs Pkwy to Alafaya Tr.
 - 20. E Colonial Dr. from Rouse Rd to Alafaya Tr.
 - 21. E Colonial Dr. from Alafaya Tr. to Woodbury Rd.
 - 22. E Colonial Dr. from Woodbury Rd to Lake Pickett Rd.
 - 23. E Colonial Dr. from Lake Pickett Rd to Avalon Park Blvd.
 - 24. E Colonial Dr. from Avalon Park Blvd to South Tanner Rd.
 - 25. Golfway Blvd from Woodbury Rd to Lone Palm Rd.
 - 26. Lake Pickett Rd from E Colonial Dr. to Percival Rd.
 - 27. Lake Underhill Rd from Rouse Rd to Alafaya Tr.
 - 28. Lake Underhill Rd from Alafaya Tr.to Woodbury Rd.
 - 29. Lake Underhill Rd from Woodbury Rd. to Kellygreen Drive/Seascape Ave.
 - 30. Woodbury Rd. from Golfway Blvd. to Lake Underhill Rd.
 - 31. Woodbury Rd. from Waterford Lakes Pkwy to E Colonial Dr.

The deficiencies on these roadway segments will occur with and without the addition of the proposed project trips. These deficiencies can be attributed to background traffic. None of the net project trips per segment exceed the 3% of capacity significance level (highest @ 0.1%).

Final permitting of any development on this site will be subject to review and approval under capacity constraints of the county's Transportation Concurrency Management System. Such approval will not exclude the possibility of a proportionate share payment in order to mitigate any transportation deficiencies. Finally, to ensure that there are no revisions to the proposed development beyond the analyzed use, the land use will be noted on the County's Future Land Use Map or as a text amendment to the Comprehensive Policy Plan.

AMENDMENT 2020-1-S-6-2 (4301 S Rio Grande Ave)

PROJECT SPECIFICS

Parcel ID: 10-23-29-6152-04-110

Location: 4301 S. Rio Grande Avenue; generally located east of S. Rio Grande Avenue and south of 43rd

Street, west of S. Orange Blossom Trail.

Acreage: 0.30 (gross)

Request FLUM: From: Low Density Residential (LDR)

To: Low-Medium Density Residential (LMDR)

Request Zoning: From: R-1A (Single-Family Residential District)

To: R-1 (Single-Family Dwelling District)

Existing Development: Undeveloped land

Development Permitted Under Current FLUM:

1 single-family home

Proposed Density/Intensity: 2 single-family homes

Trip Generation (ITE 10th Edition)

Land Use Scenario	PM Pk. Hr. Trips	% New Trips	New PM Pk. Hr. Trips
Existing Allowable Land Use: 1 SF DU	1	100%	1
Existing Use: Undeveloped land			
Proposed Use: 2 single-family homes	2	100%	2
Net New Trips (Proposed Development less Allowable Development): 2-1=1			

Future Roadway Network

Road Agreements: None

Planned and Programmed Roadway Improvements: A project is planned which will shift the eastbound approach north into the median to allow for construction of sidewalk from existing sidewalk on the south side of Texas Avenue to Rio Grande. The project also includes the construction of the sidewalk connection. Construction is anticipated to begin in April 2020 and be completed by the end of 2020.

Right of Way Requirements: None

Summary

The applicant is requesting to change 0.30 acres from LDR to LMDR and requests approval to develop 2 single-family homes.

Analysis of the project trips from the currently approved under future land use versus the proposed use indicates that the proposed single-family dwelling units will result in an increase of 1 pm peak trips.

However, based on the Concurrency Management System Database, all roadways within the project impact area do operate at acceptable levels of service and capacity is available to be encumbered.

- The subject property is located within the County's Alternative Mobility Area.
- The allowable development based on the approved future land use will generate 1 pm peak hour trip.
- The proposed use will generate 2 new pm peak hour trip resulting in net increase of 1 pm peak hour trips.
- The subject property is located adjacent to S Rio Grande Ave., a 2-lane Urban Class II road. This facility currently does not have any deficient roadway segments within the project's impact area.
- The following is a list of alternative modes within the project area: There are existing county maintained sidewalks along S Texas Ave. (North side), S Rio Grande Ave. (Both sides), 40th St (South side), 43rd St. (North side), 45th St. (North Side), and S Nashville Ave. (West side). There are also State maintained sidewalks along both sides of S Orange Blossom Tr. There exist marked crosswalks along Rio Grande Ave and along S Orange Blossom Tr within the impact area. There exists one marked crosswalk across Rio Grande Ave at 43rd St. LYNX bus links 441 FastLynx 441, 107 Downtown Orlando/Florida Mall, 8 W. Oak Ridge Rd./International Dr., 304 Lynx 3D: Rio Grande/ Vistana Resort, and 40 American Blvd./Universal Orlando service the area. There are (9) bus stops (4 sheltered) within the project area.

• There are not any bicycle routes/lanes within the project impact area.

Final permitting of any development on this site will be subject to further review and approval by Transportation Planning.

AMENDMENT 2020-1-S-6-3 (Waste Pro)

PROJECT SPECIFICS

Parcel ID: 34-22-29-6316-00-252

Location: 1400 S Orange Blossom Trail. Generally located west of S. Orange Blossom Trail, south of

Indiana Street, north of West Miller Ave., east of south Rio Grande Ave.

Acreage: 1.94

Request FLUM: From: Neighborhood Residential (NR)

To: Commercial (C)

Request Zoning: From: C-3 (Wholesale Commercial)

To: N/A

Existing Development: Waste Pro Offices

Development Permitted Under Current FLUM:

Up to 20 du/ac, 0.4 FAR

Proposed Density/Intensity:

Proposed: CNG Station

Permitted: (1.5 FAR) 126, 759 sq. ft. commercial development

Trip Generation (ITE 10th Edition)

Land Use Scenario	PM Pk. Hr. Trips	% New Trips	New PM Pk. Hr. Trips
Existing Allowable use: 39 SF DU	39	100%	39
Existing Use: Waste Pro Offices			
Proposed Use: Proposed: CNG Station	648	67%	434

Permitted: (1.5 FAR) 126, 759 sq. ft. commercial development

Trips calculated based on commercial development

Net New Trips (Proposed Development less Allowable Development): 434-39=395

Future Roadway Network

Road Agreements: None

Planned and Programmed Roadway Improvements: None

Right of Way Requirements: None

Summary

The applicant is requesting to change 1.94 acres from NR to Commercial and requests approval to develop a Compressed Natural Gas station, truck parking and Waste Pro offices.

Analysis of the project trips from the currently approved under future land use versus the proposed use indicates that the proposed commercial development will result in an increase in the number of pm peak trips and therefore impact the area roadways.

However, based on the Concurrency Management System Database, roadways within the project impact area do operate at acceptable levels of service and capacity is available to be encumbered.

- The subject property is located within the County's Alternative Mobility Area.
- The allowable development based on the approved future land use will generate 39 pm peak hour trips.
- The proposed use will generate 434 new pm peak hour trips resulting in net increase of 395 pm peak hour trips.
- The subject property is located adjacent to S Orange Blossom Trail, a 4-lane Urban Class II road. This facility currently does not have any deficient roadway segments within the project's impact area.
- The following is a list of alternative modes within the project area: There are existing county maintained sidewalks along Grand St. (Both sides between S Rio Grande Ave. and S Orange Blossom Tr., mixed in with city maintained sidewalks, with intermittent coverage to the East and West), S Rio Grande Ave. (both sides), Indiana St. (intermittent both sides), Lowrie Ave., Wilton Ave., W Miller Ave., S Nashville Ave., 18th St., and 19th St. (intermittent both sides). There also exist State maintained sidewalks along S Orange Blossom Trail (S of Grand St.). There exist marked

crosswalks along Orange Blossom Tr crossing Grand St to the NorthEast and Indiana St adjacent to the site. Note the crosswalks across Indiana St are severely faded. LYNX bus links 304 Lynx 3D: Rio Grande/Vistana Resort, 36 Lake Richmond, 107 Downtown Orlando/Florida Mall, and 8 W Oak Ridge Rd./International Dr. service the area. There are eleven (11) bus stops (0 sheltered) within the project area.

• There are no dedicated bicycle routes/lanes within the project impact area.

AMENDMENT 2020-1-S-6-4 (Burroughs Drive)

PROJECT SPECIFICS

Parcel ID: 13-22-28-0000-00-044

Location: Generally located south of Burroughs Court, west of Environs Boulevard and east of N.

Hiawassee Road.

Acreage: 1.42 (gross)

Request FLUM: From: Medium Density Residential (MDR)

To: Commercial (C)

Request Zoning: From: C-1 (Retail Commercial District)

To: N/A

Existing Development: Undeveloped land

Development Permitted

Up to 28 dwelling units

Under Current FLUM:

Proposed Density/Intensity: Up to 14,000 square feet of C-1 (Retail Commercial District) uses

Trip Generation (ITE 10th Edition)

Land Use Scenario	PM Pk. Hr. Trips	% New Trips	New PM Pk. Hr. Trips
Existing Allowable Development: 28 SF DU	28	100%	28
Existing Use: Undeveloped land			
Proposed Use: Up to 14,000 square feet of C-1 (Retail Commercial District) uses	127	56%	71
Net New Trips (Proposed Development less Allowable Development): 71-28=43			

Future Roadway Network

Road Agreements: None

Planned and Programmed Roadway Improvements: None

Right of Way Requirements: None

Summary

The applicant is requesting to change 1.42 acres from MDR to Commercial and requests approval to develop Up to 14,000 square feet of C-1 (Retail Commercial District) uses.

Analysis of the project trips from the currently approved under future land use versus the proposed use indicates that the proposed commercial development will result in an increase in the number of pm peak trips and therefore impact the area roadways.

However, based on the Concurrency Management System Database:

- The subject property is located within the County's Alternative Mobility Area.
- The allowable development based on the approved future land use will generate 28 pm peak hour trip.
- The proposed use will generate 71 new pm peak hour trips resulting in net increase of 43 pm peak hour trips.
- The subject property is located adjacent to N Hiawassee Rd., a 2-lane Urban Class I road. This facility currently does have deficient roadway segments within the project's impact area. Powers Dr. from Silver Star Rd. to North Lane is currently operating above the Maximum Service Volume in the pm peak hour.
- The following is a list of alternative modes within the project area: There are existing county maintained sidewalks along N Hiawassee Rd. (both sides), Redwood Oaks Dr. (both sides), Livewood Oaks Dr. (both sides), and Hickory Branch Cr. (South side). There also exist State maintained sidewalks along both sides of Silver Star Rd. There exist marked crosswalks at the intersection of N Hiawassee Rd and Silver Star Rd to the SouthWest of the site. To the SouthEast, crosswalks exist on Silver Star Rd crossing Sandy Ln and Healy Dr. No crosswalks exist along or across Environs Blvd (where the site is located). LYNX bus links 44 Clarcona/Zellwood, 48 W Colonial Dr./Park Promenade Plaza, 125 Silver Star Road Crosstown, 443 Lee Rd. Crosstown, and 301 LYNX 3D: Pine Hills/Animal Kingdom service the area. There are eleven (11) bus stops (5 sheltered) within the project area.

•	There are signed Hiawassee Rd.	and dedicated	bicycle lanes	within the	project	impact area	on Silver	Star Rd to	o the west of	fΝ

AMENDMENT 2020-1-S-6-5 (Truck Parking)

PROJECT SPECIFICS

Parcel ID: 30-22-29-6244-03-070; -050

Location: 318, 324 Metcalf Ave. Located South of Old Winter Garden Road; West of Tremont Ave; West of Ring Road; North of Huppel Ave.

Acreage: 0.23

Request FLUM: From: Low Density Residential (LDR)

To: Industrial (IND)

Request Zoning: From: R-1 (Single-Family Dwelling District)

To: I-2/I-3 (Industrial District)

Existing Development: Single-family residence, undeveloped parcel

Development Permitted Under Current FLUM:

1 Single-family residence

Proposed Density/Intensity: Proposed: truck parking

Permitted: (.75 FAR) 7,514 sq. ft. commercial/industrial development

Trip Generation (ITE 10th Edition)

Land Use Scenario	PM Pk.	% New	New PM Pk.
	Hr. Trips	Trips	Hr. Trips
Current FLUM Allowance: 1 SF DU	1	100%	1
Existing Use: Single-family residence, undeveloped parcel			
Proposed Use: Proposed: truck parking	80	56%	45
Permitted: (.75 FAR) 7,514 sq. ft. commercial/industrial development			
Net New Trips (Proposed Development less Allowable Development): 45-1=44			

Future Roadway Network

Road Agreements: None

Planned and Programmed Roadway Improvements: None

Right of Way Requirements: None

Summary

The applicant is requesting to change 0.23 acres from LDR to Industrial and requests approval to develop truck parking.

Analysis of the project trips from the currently approved under future land use versus the proposed use indicates that the proposed use will result in an increase in the number of pm peak trips and therefore impact the area roadways.

However, based on the Concurrency Management System Database, roadways within the project impact area do operate at acceptable levels of service and capacity is available to be encumbered. Note the following:,

- The subject property is located within the County's Alternative Mobility Area.
- The allowable development based on the approved future land use will generate 1 pm peak hour trip.
- The proposed use will generate 45 new pm peak hour trips resulting in net increase of 44 pm peak hour trips.
- The subject property is located adjacent to Metcalf Road, a 2-lane road (closest classified roadway is Old Winter Garden Rd., a 4-lane Urban Class I road). This facility currently does not have any deficient roadway segments within the project's impact area.
- The following is a list of alternative modes within the project area: There are existing county maintained sidewalks along Old Winter Garden Rd. (both sides) and Ring Rd. (sparse, just S of Old Winter Garden Rd.). There are no existing crosswalks within the impact area. LYNX bus link 54 Old Winter Garden Rd. services the area. There are (3) bus stops (0 sheltered) within the project area.
- There are not any bicycle routes/lanes within the project impact area.



Interoffice Memorandum

Date:

February 5, 2020

To:

Alberto A. Vargas, MArch, Manager

Orange County Planning Division

From:

J. Andres Salcedo, P.E., Deputy Director

Utilities Engineering Division

Subject:

Modra Salced **Facilities Analysis and Capacity Report**

2020-1 Small Cycle Comprehensive Plan Amendments

Orange County Utilities (OCU) staff reviewed the proposed development programs as submitted by the Planning Division and have concluded improvements to the County's water and wastewater treatment plants are not required to provide an adequate level of service consistent with the Comprehensive Plan's Potable Water, Wastewater and Reclaimed Water Element for those properties within OCU's service area. Comprehensive Plan includes a 10-Year Water Supply Facilities Work Plan addressing the needs of our service area. Supporting documentation is provided in the attached Potable Water and Wastewater Facilities Analysis table.

As of today OCU has sufficient plant capacity to serve the subject amendments. This capacity is available to projects within OCU's service area and will be reserved upon payment of capital charges in accordance with County resolutions and ordinances. Transmission system capacity will be evaluated at the time of Master Utility Plan review and permitting, or at the request of the applicant.

OCU's groundwater allocation is regulated by its consumptive use permits (CUP). OCU is working toward alternative water supply (AWS) sources and agreements with third party water providers to meet the future water demands within our service area. While OCU cannot guarantee capacity to any project beyond its permitted capacity, we will continue to pursue the extension of the CUP and the incorporation of AWS and other water resources sufficient to provide service capacity to projects within the service area.

If you need additional information, please contact me or Lindy Wolfe at 407 254-9918.

cc: Raymond E. Hanson, P.E., Director, Utilities Department

Lindy Wolfe, P.E., Assistant Manager, Utilities Engineering Division & 2/12/20 Laura Tatro, P.E., Chief Engineer, Utilities Engineering Division

Gregory Golgowski, Chief Planner, Planning Division

Misty Mills, Planner, Planning Division

File: 37586; 2020-1 Small Cycle

Potable Water and Wastewater Facilities Analysis for 2020-1 Small Cycle Comprehensive Policy Plan Amendments

Amendment Number	Parcel ID		Service Type and Provider		Main Size and General Location	Proposed Land Use	Maximum Density, Dwelling Units	Maximum Density, Hotel Rooms	Maximum Density Non- residential SF	PW Demand (MGD)	WW Demand (MGD)	Available PW Capacity (MGD)	Available WW Capacity (MGD)	Reclaimed Water Required for Irrigation	OCU Service Area
2020-1-S-1-1 (Wadina Office	28-22-28-6689-13-190		Orange County Utilities Orange County Utilities	PW:	12-inch water main within Old Winter Garden Rd right-of-way Not curently available, 8-inch gravity main near the intersection of Citrus Oaks and	Office Building (O)			1,150	0.000	0.000	0.000	0.000	No	West
Project)			Orange County Utilities	RW:	Azalea Ridge Not currently available										
					16-inch water main within S Apopka										
2020-1-S-1-2 (Buena Vista Commons)	15-24-28-1080-01-000		Orange County Utilities Orange County Utilities	PW: WW:	Vineland Rd right-of-way 12-inch force main within S Apopka	Activity Center Mixed Use (ACMU)			219,542	0.020	0.016	0.020	0.016	No	South
,			•	RW:	Vineland Rd right-of-way Not currently available										
			Orange County Utilities Orange County Utilities	PW:	16-inch watermain within Conroy-										
2020-1-S-1-3 (Luv N	15-23-28-9340-01-030	\/\/\·	Orange County Utilities	ww:	Windermere right-of-way Not currently available	Office (O); Rural Settlement (RS)			5,828	0.001	0.000	0.001	0.000	Yes	West
Care)	10 20 20 30 40 01 000		Orange County Utilities	RW:	12-inch reclaimed watermain within Conroy-Windermere right-of-way	Sinos (O), realai Sociomon (res)			0,020	0.001	0.000	0.001	0.000	100	West
		PW:	Orange County Utilities	PW:	24-inch water main within Winter Garden Vineland Rd right-of-way										
2020-1-S-1-4 (Sheen Villas)	05-24-28-5844-01-210	ww:	Orange County Utilities	ww:	16-inch foremain within Winter Garden Vineland Rd right-of-way	Planned Development (PD)	42			0.012	0.009	0.012	0.009	Yes	South
			Orange County Utilities	RW:	16-inch reclaimed water main within Winter Garden Vineland Rd right-of-way										
2020-1-S-2-1 (Smith			City of Apopka	PW:	Contact City of Apopka										
Property)	15-21-28-3280-00-420		City of Apopka	WW:	Contact City of Apopka	Commercial (C)			800	N/A	N/A	N/A	N/A	N/A	N/A
		RW:	City of Apopka	RW:	Contact City of Apopka 16-inch water main within S Lake Pleasant										
2020-1-S-2-2	11-21-28-0000-00-058		Orange County Utilities	PW:	Rd right-of-way 8-inch gravity main within Wekiva	Low-Medium Density Residential (LMDR)	5			0.001	0.001	0.001	0.001	No	West
(Jolieview Place)	11 21 20 0000 00 030		Orange County Utilities	WW:	Crossing Boulevard right-of-way	Low Modalin Bensity Nosiderial (LINDIN)				0.001	0.001	0.001	0.001	140	West
			Orange County Utilities	RW:	Not currently available 10-inch water main within N Powers Drive										
2020-1-S-2-3 (Kings		PW:	Orange County Utilities	PW:	right-of-way										
Landing)	01-22-28-0000-00-009	ww:	Orange County Utilities	ww:	4-inch forcemain within N Powers right-of way, approx 500 ft south of the property	Low-Medium Density Residential (LMDR) and PD				0.019	0.016	0.019	0.016	No	West
		RW:	Orange County Utilities	RW:	Not currently available										
		PW:	Orange County Utilities	PW:	16-inch water main within Hoffner Ave right-of-way										
2020-1-S-3-1 (Celenza Property)	14-23-30-5240-07-071; 073; 074	ww:	Orange County Utilities	ww:	4-inch forcemain near the intersection of Hoffner and Patch, 8-inch forcemain near the intersection of Hoffner and Distribution	Commercial			271,161	0.025	0.020	0.025	0.020	No	East
		RW:	Orange County Utilities	RW:	Not currently available										
2020-1-S-3-2			Orange County Utilities	PW:	16-inch water main within Valencia College Lane right-of-way	Disposed Development Market Day									
(Valencia College Lane)	24-22-30-0000-00-005	ww:	Orange County Utilities	ww:	6-inch forcemain within Valencia College Lane right-of-way	Planned Development - Medium High Density Residential (PD-C)	252			0.069	0.057	0.069	0.057	No	East
			Orange County Utilities	RW:	Not currently available										
2020-1-S-3-3 (Carse	06-23-30-1432-02-010;		Orlando Utilities Commission	PW:	Contact Orlando Utilities Commission	Planned Development - Commercial/Medium									
Property)	030; 041		City of Orlando		Contact City of Orlando	Density Residential (PC-C/MDR)	37	,	15,000	N/A	N/A	N/A	N/A	N/A	N/A
	, , , , , ,		City of Orlando	RW:	Contact City of Orlando										
2020-1-S-3-4 (2500			Orlando Utilities Commission	PW:	Contact Orlando Utilities Commission										
S. Bumby Ave)	06-23-30-1420-02-011		City of Orlando	1	Contact City of Orlando	Office (O) and P-O			1,900	N/A	N/A	N/A	N/A	N/A	N/A
		RW:	City of Orlando	RW:	Contact City of Orlando										

Potable Water and Wastewater Facilities Analysis for 2020-1 Small Cycle Comprehensive Policy Plan Amendments

Amendment Number	Parcel ID		Service Type and Provider		Main Size and General Location	Proposed Land Use	Maximum Density, Dwelling Units	Maximum Density, Hotel Rooms	Maximum Density Non- residential SF	PW Demand (MGD)	WW Demand (MGD)	Available PW Capacity (MGD)	Available WW Capacity (MGD)	Reclaimed Water Required for Irrigation	OCU Service Area					
2020-1-S-4-1 (The	00 00 04 0000 00 044	PW:	Orange County Utilities	PW:	12-inch water main within Lake Underhill Rd right-of-way, 24-inch water main within Woodbury Rd right-of-way	Madian Davida Davida (MDD) and DD	00			0.047	0.044	0.047	0.044	No	Faci					
Gardens at Waterford Lakes)	26-22-31-0000-00-014	26-22-31-0000-00-014	ww:	Orange County Utilities	ww:	10-inch force main within Lake Underhill Rd right-of-way	Medium Density Residential (MDR) and PD	63			0.017	0.014	0.017	0.014	No	East				
		RW:	Orange County Utilities	RW:	Not currently available															
		PW:	Orange County Utilities	PW:	24-inch water main within Rouse right-of- way															
2020-1-S-5-1 (3210 Rouse Road Retail)	09-22-31-0000-00-004	09-22-31-0000-00-004	ww:	Orange County Utilities	ww:	20-inch forcemain within Rouse right-of- way, approximately 500 feet south of the property. 30-inch gravity main within Rouse right-of-way	Cmmmercial (C-1)			15,000	0.001	0.001	0.001	0.001	No	East				
		RW:	Orange County Utilities	RW:	Not currently available															
2020-1-S-5-2 (E. Colonial Student Housing)	23-22-31-0000-00-004; 074; 010		Orange County Utilities	PW:	30-inch water main within E Colonial right- of-way															
		ww:	Orange County Utilities	ww:	30-inch forcemain within E Colonial right- of-way	Planned Development - High Density Residential (PD-HDR)	210			0.058	0.047	0.058	0.047	No	East					
		RW:	Orange County Utilities	RW:	Not currently available															
		PW:	Orlando Utilities Commission	PW:	Contact Orlando Utilities Commission															
2020-1-S-6-2 (430 S Rio Grande Ave)	10-23-29-6152-04-110	10-23-29-6152-04-110	10-23-29-6152-04-110	10-23-29-6152-04-110	10-23-29-6152-04-110	10-23-29-6152-04-110	ww:	Orange County Utilities	ww:	Not currently available, 8-inch gravity main west of the intersection of Rio Grande and Texas	Low-Medium Density Residential (LDMR) and R-1	2			NA	0.000	NA	0.000	No	South
		RW:	City of Orlando	RW:	City of Orlando															
		PW:	Orlando Utilities Commission	PW:	Contact Orlando Utilities Commission															
2020-1-S-6-3 (Waste Pro)	34-22-29-6316-00-252	ww:	Orange County Utilities	ww:	8-inch gravity sewer within Indiana St right- of-way	Commercial (C)			21,827	N/A	0.002	N/A	0.002	No	South					
		RW:	City of Orlando	RW:	City of Orlando															
		PW:	Orlando Utilities Commission	PW:	Contact Orlando Utilities Commission			_		_			_		_					
2020-1-S-6-4 (Burroughs Drive)	13-22-28-0000-00-044	ww:	Orange County Utilities	ww:	30-inch forcemain within N Hiawassee right-of-way, 8-inch gravity main adjacent to property	Commercial (C)			14,000	N/A	0.001	N/A	0.001	No	West					
		RW:	Orange County Utilities	RW:	Not currently available															
			Orlando Utilities Commission	PW:	Contact Orlando Utilities Commission															
2020-1-S-6-5 (Truck Parking)	30-22-29-6244-03-070; 050		Orange County Utilities		8-inch gravity sewer near the intersection of Ring Road and South Street	Industrial (IND)			7,514	N/A	0.001	N/A	0.001	No	West					
		RW:	Orange County Utilities	RW:	Not currently available															
NOTEO					•	<u> </u>														

NOTES:

No plant improvements are needed to maintain LOS standards. This evaluation pertains solely to water and wastewater treatment plants. Connection points and transmission system capacity will be evaluated at the time of Master Utility Plan review and permitting, or at the request of the applicant.

*The site is outside the Urban Service Area, but abuts the Urban Service Area boundaries, and water and wastewater mains are located in the vicinity of the site. If the Urban Service Area boundary is expanded to encompass this site, or if the extension of water and wastewater mains outside the Urban Service Area to serve this site is already compatible with Policies PW1.4.2, PW1.5.2, and the equivalent wastewater policies, water and wastewater demands and connection points to existing OCU transmission systems will be addressed as the project proceeds through the DRC and construction permitting process.

Abbreviations: PW - Potable Water; WW - Wastewater; RW - Reclaimed Water; WM - Water Main; FM - Force Main; GM - Gravity Main; MUP - Master Utility Plan; TBD - To be determined as the project progresses through Development Review Committee, MUP and permitting reviews;