

Date:	August 27, 2020		AUG31'20Pm3:11	
Date.	nugust 27, 2020		RCUD	
TO:	Katie Smith, Depu			
THRU:	Cheryl Gillespie, A Agenda Developm	genda Development Supervisor lent Office, BCC		
FROM:	Diana M. Almodov	ar, P.E., County Engineer, Public Works De		
THRU:	 THRU: Julie Alber, Assistant Project Manager Development Engineering Division, Public Works Department Telephone: 407-836-7928 E-mail address: julie.alber@ocfl.net 			
RE:	Request for Public	c Hearing PTV-19-11-034 – Sami-Uz Zama	an.	
Applica	nt:	Sami-Uz Zaman 8600 5TH ST Orlando, FL 32836		
Locatio	n:	S15/T24/R28 Petition to vacate a portic wide unopened, unimproved and unname a 50 foot wide unopened and unimproved known as 6th Street, containing a total o 0.34 acres. Public interest was created Page 28, of the public records of Orange The parcel ID numbers are 15-24-28-4092 24-28-4092-52-005 and 15-24-28-4092 parcel addresses are 8600 5 th Street, 110 and one parcel is unaddressed. All parce 1.	d alleyway, and ved right-of-way f approximately by Plat Book F, County, Florida. 092-52-004, 15- 2-29-210. The 603 Pine Street	
1	ed time required ic hearing:	Two (2) minutes, not to exceed ten (10) m	inutes.	
Hearing	controversial:	No.		
Advertis	sing timeframes:	Publish the petition, the Clerk's estimate time and place at least 14 days prior to the public hearing. Publish the notice of 30 day s of the hearing date.	the date set for	
LEGISLA	TIVE FILE # _ <u>20-</u>	270	October 13, 2020 @ 2pm	


Applicant/Abutters to Be notified:	Yes – Mailing labels are attached.
Hearing by Fla. Statute # or code:	Pursuant to Section 336.10 of the Florida Statutes.
Spanish contact person:	Para más información acerca de esta vista pública, favor de comunicarse con la División de Ingeniería de Desarrollos (Development Engineering Division) al número 407-836-7921.

Materials being submitted as backup for public hearing request:

- 1. Complete originals and exhibits
- 2. Certified sketch and legal description
- 3. Receipt of payment of petition fees
- 4. Proof of property ownership
- 5. Mailing labels

SPECIAL INSTRUCTIONS TO CLERK (IF ANY):

Please notify Julie Alber of the scheduled date and time. The Development Engineering Division will notify the customer.



PUBLIC WORKS DEPARTMENT DEVELOPMENT ENGINEERING DIVISION REQUEST FOR COUNTY MAYOR'S APPROVAL August 21, 2020

Request authorization to schedule a Public Hearing for Petition to Vacate 19-11-034. This is a request from Sami Uz Zaman to vacate a portion of a 20 foot wide unopened, unimproved and unnamed alleyway and a portion of a 50 foot wide unopened and unimproved right-of-way known as 3rd Street containing approximately 0.34 acres in District 1. Staff has no objection to this request.

Requested Action Approved by Mayor Jerry L. Demings

NOTE: FURTHER PROCESSING NECESSARY:

Please return to Julie Alber via interoffice mail.

Control Number <u>19-11-034</u> (For use by Orange County only)

PETITION REQUESTING VACATION OF ORANGE COUNTY ROAD, RIGHT OF WAY OR EASEMENT

To: Board of County Commissioners Orange County, Florida

The undersigned hereby petitions the Board of County Commissioners to vacate an existing right-of-way or easement and to disclaim any right Orange County and the public have in that right-of-way or easement.

The undersigned does hereby certify:

PUBLIC INTEREST IN RIGHT OF WAY OR EASEMENT:

The title or interest of Orange County and the public in the above described right-of-way or easement is acquired and is evidenced in the following manner: (state whether public interest acquired by deed, dedication or prescription).

Public interest was created per Plat Book F, Page 28 of the Public Records of Orange County, Florida.

<u>ATTACH SKETCH AND DESCRIPTION</u>: Attached as Exhibit "A" is a sketch and legal description prepared by a registered land surveyor accurately showing and describing the above-described right-of-way or easement, and showing its location in relation to the surrounding property.

SEE ATTACHED EXHIBIT 'A'

<u>ABUTTING PROPERTY OWNER:</u> Attached as Exhibit "B" is a list which constitutes a complete and accurate schedule of all abutting property owners (other than the petitioner). This exhibit <u>may</u> also include any letters received from abutting property owners resulting from courtesy letters sent to them.

SEE ATTACHED EXHIBIT 'B'

<u>ACCESS TO OTHER PROPERTY</u>: The undersigned certifies that if this petition is granted and the right-of-way or easement is terminated, no other property owner will be denied access to and from his or her property.

<u>POSTING OF NOTICE</u>: The undersigned agrees to place a notice of petition to vacate on the subject property in a conspicuous and easily visible location no later than ten (10) days prior to the public hearing on the petition. This notice will be available at the Orange County Public Works Division after a Public Hearing has been scheduled.

<u>PUBLIC UTILITIES:</u> Attached as Exhibit "C" are certificates of public utility companies serving the area of the above-described property, and each utility company has certified that the vacating will not interfere with the utility services being provided.

SEE ATTACHED EXHIBIT 'C'

<u>NO FEDERAL OR STATE HIGHWAY AFFECTED</u>: The undersigned certifies that, to the best of his or her knowledge, the above-described right-of-way or easement is not a part of any existing or proposed state or federal highway. It was not acquired or dedicated for state or federal highway purposes, and such right of way or easement is under the control and jurisdiction of the Board of County Commissioners.

<u>GROUNDS FOR GRANTING PETITION</u>: The undersigned submits as grounds and reasons in support of this petition the following: (State in detail why the petition should be granted)

Control Number <u>19-11-034</u> (For use by Orange County only)

PETITION REQUESTING VACATION OF ORANGE COUNTY ROAD, RIGHT OF WAY OR EASEMENT

To: Board of County Commissioners Orange County, Florida

The undersigned hereby petitions the Board of County Commissioners to vacate an existing right-of-way or easement and to disclaim any right Orange County and the public have in that right-of-way or easement.

The undersigned does hereby certify:

PUBLIC INTEREST IN RIGHT OF WAY OR EASEMENT:

The title or interest of Orange County and the public in the above described right-of-way or easement is acquired and is evidenced in the following manner: (state whether public interest acquired by deed, dedication or prescription).

Public interest was created per Plat Book F, Page 28 of the Public Records of Orange County, Florida.

<u>ATTACH SKETCH AND DESCRIPTION</u>: Attached as Exhibit "A" is a sketch and legal description prepared by a registered land surveyor accurately showing and describing the above-described right-of-way or easement, and showing its location in relation to the surrounding property.

SEE ATTACHED EXHIBIT 'A'

<u>ABUTTING PROPERTY OWNER:</u> Attached as Exhibit "B" is a list which constitutes a complete and accurate schedule of all abutting property owners (other than the petitioner). This exhibit <u>may</u> also include any letters received from abutting property owners resulting from courtesy letters sent to them.

SEE ATTACHED EXHIBIT 'B'

ACCESS TO OTHER PROPERTY: The undersigned certifies that if this petition is granted and the right-of-way or easement is terminated, no other property owner will be denied access to and from his or her property.

<u>POSTING OF NOTICE</u>: The undersigned agrees to place a notice of petition to vacate on the subject property in a conspicuous and easily visible location no later than ten (10) days prior to the public hearing on the petition. This notice will be available at the Orange County Public Works Division after a Public Hearing has been scheduled.

<u>PUBLIC UTILITIES:</u> Attached as Exhibit "C" are certificates of public utility companies serving the area of the above-described property, and each utility company has certified that the vacating will not interfere with the utility services being provided.

SEE ATTACHED EXHIBIT 'C'

<u>NO FEDERAL OR STATE HIGHWAY AFFECTED</u>: The undersigned certifies that, to the best of his or her knowledge, the above-described right-of-way or easement is not a part of any existing or proposed state or federal highway. It was not acquired or dedicated for state or federal highway purposes, and such right of way or easement is under the control and jurisdiction of the Board of County Commissioners.

<u>GROUNDS FOR GRANTING PETITION</u>: The undersigned submits as grounds and reasons in support of this petition the following: (State in detail why the petition should be granted)

Respectfully submitted by:

anan

SAMI UZ ZAMAON

Petitioner's Signature (Include title if applicable)

Address: 8660 5th Stred-Orlando FL 32836

Phone Number: (32) 315-2747

STATE OF FLORIDA

COUNTY OF ORANGE

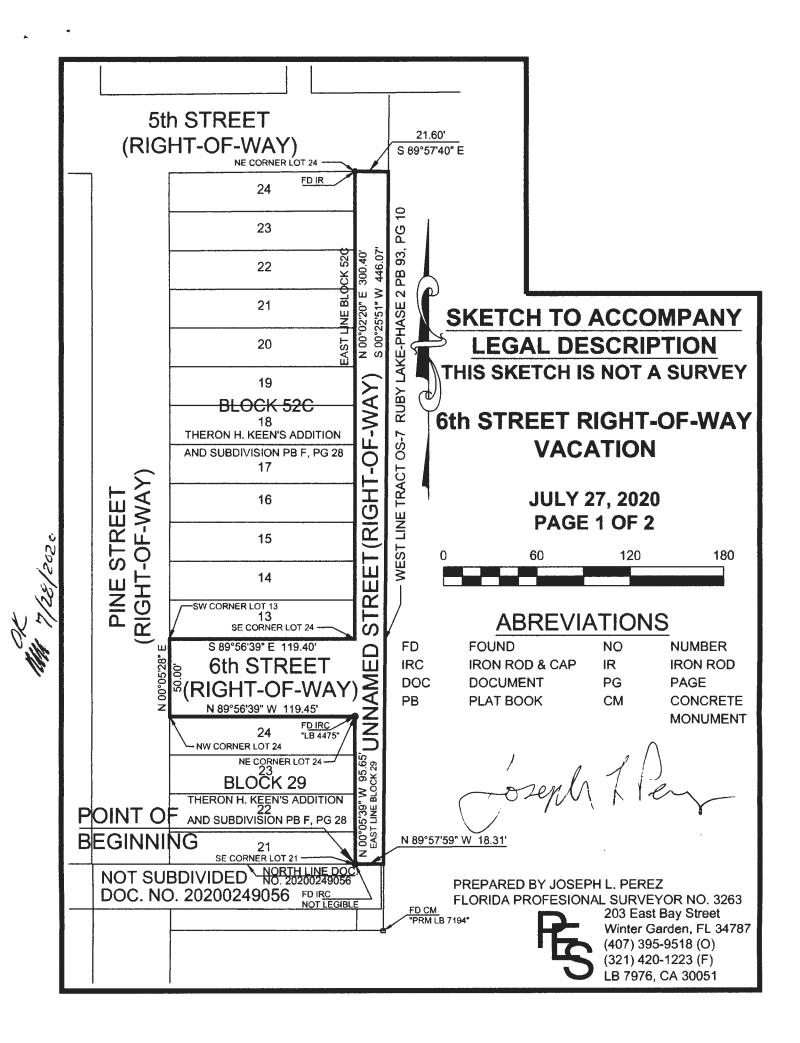
The foregoing instrument was acknowledged before me by means of \mathbf{z} physical presence or \Box online notarization, this <u>21</u> day of <u>1</u>, 2020 who is <u>personally known or who</u> has produced as identification.




Print Name

LEGAL DESCRIPTION AND SKETCH OF DESCRIPTION

EXHIBIT "A"





SKETCH TO ACCOMPANY LEGAL DESCRIPTION THIS SKETCH IS NOT A SURVEY

6th STREET RIGHT-OF-WAY VACATION

JULY 27, 2020 PAGE 2 OF 2

Begin at the Southeast corner of Lot 21 of Block 29 of Theron H. Keen's Addition and Subdivision, according to the plat thereof recorded in Plat Book F at Page 28 of the Public Records of Orange County, Florida; thence run N 00° 05' 39" W along the East line of Lots 21 to 24 of said Block 29 for a distance of 95.65 feet to the Northeast corner of said Lot 24 of Block 29; thence run N 89° 56' 39" W along the north line of said Lot 24 of Block 29, also being the South line of Sixth Street as shown on said plat for a distance of 119.45 feet to the Northwest corner of said Lot 24 of Block 29; thence run N 00° 05' 28" E for a distance of 50.00 feet to the Southwest corner of Lot 13 of Block 52C of said plat of Theron H. Keen's Addition and Subdivision; thence run S 89° 56' 39" E along the South line of said Lot 13 of Block 52C for a distance of 119.40 feet to the Southeast corner of said Lot 13 of Block 52C; thence run N 00° 02' 20" E along the East line of Lots 13 through 24 of said Block 52C for a distance of 300.40 feet to the Northeast corner of Lot 24 of said Block 52C; thence run S 89° 57' 40" E, perpendicular to the East line of said Lots 13 to 24 for a distance of 21.60 feet to a point on the West line of Tract OS-7 of Ruby Lake-Phase 2, according to the plat thereof recorded in Plat Book 93 at Page 10 of the Public Records of Orange County, Florida; thence run S 00° 25' 51" W for a distance of 446.07 feet to the point of intersection with the easterly extension of the north line of that certain parcel of land described in Document Number 20200249056, as recorded in the Public Records of Orange County, Florida; thence run N 89° 57' 59" W along the North line of said parcel of land described in Document Number 20200249056 and its easterly extension for a distance of 18.31 feet to the Point of Beginning, containing 14,910 square feet, or 0.342 acres, more or less.

hiller

PREPARED BY JOSEPH L. PEREZ FLORIDA PROFESIONAL SURVEYOR NO. 3263



203 East Bay Street Winter Garden, FL 34787 (407) 395-9518 (O) (321) 420-1223 (F) LB 7976, CA 30051

4

÷

ABUTTING PROPERTY OWNERS

EXHIBIT "B"

Sami uz Zaman 8600 5th Street Orlando, FL 32836 321-315-2747

May 6th, 2020

Pulte Homes 10962 Lemon Lake Blvd, Orlando, FL 32836

Petition of Vacate:

Dear Sir/Madam,

I am in the process of requesting that Orange County vacate that portion of property (included is the map). The Site address are:

 8600 5th Street, 2. 11603 Pine Street, 3. Pine Street/Volusia LLC Orlando, FL 32836 and lies within the subdivision: Theran H. Keens, found in Plat Book "F", Page 28

This is to inform you about the request to Orange County Florida. If you have any questions, please contact: Sami uz Zaman at: 321-315-2747 Sincerely,

Zaman

Sami uz Zaman 8600 5th Street Orlando, FL 32836 321-315-2747

UTILITY LETTERS

EXHIBIT "C"

Fw: Petition to Vacate

Yahoo/Inboy

KZ@Orange Realty Inc <orange2000us@yahoo.com>

To:Sami Zaman

Mon, Jun 8 at 5:12 PM

----- Forwarded Message -----

From: Leslie, Ty T <michel.t.leslie@centurylink.com>

To: 'nre.easement@centurylin.com' <nre.easement@centurylin.com>

Cc: orange2000us@yahoo.com <orange2000us@yahoo.com>

Sent: Friday, December 13, 2019, 07:30:20 AM EST

Subject: FW: Petition to Vacate

I have no objection to vacation request.

Ty Leslie Central /South Florida District Sr. Mgr. Local Network Implementation michel.t.leslie@centurylink.com (407) 814-5293 office (407) 814-5320 fax (407) 504-8386 cell Sami uz Zaman 8600 5th Street, Orlando, FL 32836 321-316-2747

11-14-19 To: Century Link 129 E. Gore Street, Orland, FL 32806 michel.t.leslie@centurylink.com

Petition to Vacate:

Dear Mr. Michel Leslie,

I am in the process of requesting that Orange County vacate that portion of that portion of **property** (included is the map). The site address is **1**. 8600 5th St., **2**. 11603 pine St. and **3**. Pine Street/Volusia LLc ., Orlando, FL 32836 and lies within the subdivision **Theran H. Keens, found in Plat Book "F", Page 28**, Part of vacation process is to provide letters showing no objection from utility companies who have jurisdiction in the neighborhood.

Please review your records, complete the form below and return this letter to me. If you have any questions, please contact me at: Sami uz Zaman at: 321-315-2747 Sincerely,

Sami uz Zaman

_____ The subject parcel is NOT within our service area.

_____ The subject parcel is within our service area. We do

Not have any facilities within the right-of-way. We have no objection to the

vacation.

_____ The subject parcel is within our service area. We Object to the vacation.

Additional co	omments:
Signature:	
Print Name:	
Title:	

Construction Department 3767 All American Blvd Orlando FL 32810




August 11, 2020

Julie Alber Assistant Project Manager Public Works 4200 S John Young Pkwy Orlando, Fl.

Re: Vacate of Right of way; 8600 5th Street

Dear Ms. Alber:

Spectrum has reviewed your request to vacate the following right of ways: 20ft alley and the 50ft right of way known as 6th Street. Spectrum has no objection to the vacation as shown in this highlight drawing below.



If you need and additional information, please contact me at my office 407-532-8511.

Sincerely, Tracey Domostoy

Tracey Domostoy Construction Supervisor Charter- Spectrum

Cc: E-mailed julie.alber@ocfl.net

Alber, Julie

From: Sent: To: Subject: Bower, Emily F <Emily.Bower@duke-energy.com> Tuesday, August 4, 2020 7:13 AM Alber, Julie RE: Letter of No Objection

Good morning Julie-

I recall doing this one and there is no objection. I have also confirmed this is within our service area, so sorry about that confusion, Julie. Thank you for bringing it to my attention. Have a wonderful day.

Best Regards,

Emily F. Bower Research Specialist I



From: Julie.Alber@ocfl.net <Julie.Alber@ocfl.net> Sent: Monday, August 3, 2020 11:20 AM To: Bower, Emily F <Emily.Bower@duke-energy.com> Subject: [EXTERNAL] Letter of No Objection

*** CAUTION! EXTERNAL SENDER *** STOP & THINK! Do you know and trust this sender? Were you expecting this email? Are grammar and spelling correct? Does the content make sense? If suspicious, then do not click links, open attachments or enter your ID or password.

Good Afternoon Emily,

I received a letter of no objection from a customer who is requesting to vacate a 20 foot wide alleyway and a portion of a 50 foot wide right-of-way, located near 8600 5th Street. The letter states the subject property is not in your service area. I just want to confirm this is correct, as I received 2 items and they seem to contradict each other. I have attached the letter of no objection, a photo of the area requested for vacation and the original plat.

Thanks for your help!

Julie Alber Assistant Project Manager Public Works Department Development Engineering Division 4200 South John Young Parkway Orlando, FL 32839 Tel: 407-836-7928 Fax: 407-836-8003 julie.alber@ocfl.net



Fw: [EXTERNAL] Re: WO 37097740 - 8600 5TH ST - Petition for Vacation

·KZ	KZ@Orange Realty Inc. To: Sami Zaman	orange2000us@yahdo.com>

----- Forwarded Message -----From: Beltran, James Names.beltran@duke-energy.com> To: KZ@Orange Reality Inc <orange2000us@yahoo.com> Sent. Pnday, July 17, 2020, 02 18:07 PM EDT Subject: RE: {EXTERNAL} Re: WO 37097740 - 8600 5TH ST - Petrion for Vacabor

H Sam

Are you not able to see this on the document?

		bject percel is NOT within our service area.				
	X The subject percel is within our service area. We do					
	Not have any lacities within the right-of-way. We have no objection to the					
	vecation,					
		bject percei is within our service area. We				
	Object	to the vacation.				
	Additional co	mants:				
	Stanatura:	Conting S. Chann.				
	Print Name:	Endy F. Bower				
		Research Specialist I				
	Date.	12/10/2019				
"hanks,						
Jame	s Beltran					
Engine	ering Techno	ogist N .				
Custom	r Delivery - D	die Energy Rorida				
Office 40	07.938 0018					
Noble 4	07 754 8224					
\$	uke Nergy.					

Builders Contractors and Developers: Click here to learn Duke's requirements for new installations

Sami uz Zaman 8600 5th Street Orlando, FL 32836 321-315-2747

June 7th, 2020 To: Orange County Public Utilities Ms. Anne Dubus (Project Manager) 9150 Curry Ford Rd Orlando, FL 32825

Petition of Vacate:

Dear Ms. Dubus,

I am in the process of requesting that Orange County vacate that portion of property (included is the map). The Site address are:

 8600 5th Street, 2. 11603 Pine Street, 3. Pine Street/Volusia LLC Orlando, FL 32836 and lies within the subdivision: Theran H. Keens, found in Plat Book "F", Page 28

Part of the vacation process is to provide letters showing no objection from utility companies Who have jurisdiction in the neighborhood.

Please review your records, complete the form below and return this letter to me. If you have any questions, please contact: Sami uz Zaman at: 321-315-2747 Sincerely,

Sami uz Zaman

----- The Subject parcel is NOT within our service area.

- -X.- The subject parcel is within our service area, but we do not have any facilities within the Right-of-way. We have no objection to the vacation.
- ----- The subject parcel is within our service area, we object to the vacation.

Additional Com	ments:	
Signature:	Anne Drubus	
Print Name:	Anne Dubus	
Title:	Project Manager	
Date:	7/21/2020	



AN EMERA COMPANY

August 4, 2020

Julie Alber

Assistant Project Manager

4200 South John Young Parkway

Orlando, FL 32839

julie.alber@ocfl.net

After reviewing the request to vacate the existing utility easement at 8600 5th St. the plat of Theron H. Keen's Plat Book F, Page 28. Orange County, Fl. I hereby certify that TECO Peoples Gas does have facilities located within the property and have determined that it is not in conflict to be vacated. Attached (2) survey of property of the utility easement to be vacated provided by Julie Alber. I have based this information off a review from this info & GView.

5

Signed

<u>8/4/2020</u> Date


Shawn Winsor

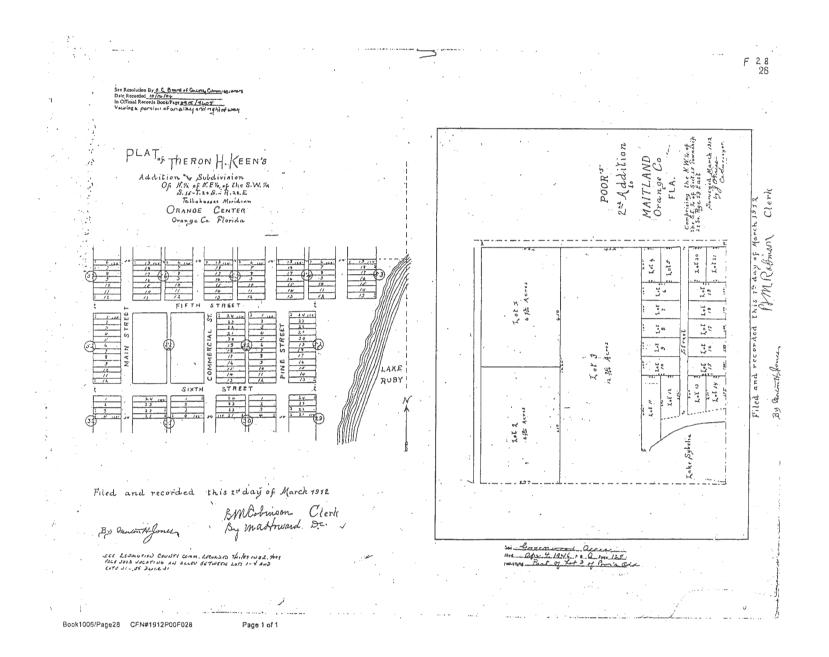
Gas Design / Project Manager

600 West Robinson St.

Orlando, Fl. 32801

Office: 407-420-6663





STAFF COMMENTS



PUBLIC WORKS DEPARTMENT - DEVELOPMENT ENGINEERING DIVISION DIANA M. ALMODOVAR, P.E., *Manager* 4200 South John Young Parkway - Orlando, Florida 32839-9205 407-836-7974 - Fax 407-836-8003 e-mail drana almodovar *a* ocfl net

August 3, 2020

Dear Khalida Zaman

The following divisions have Approved the Petition to Vacate and have provided the following comments below.

Engineering ROW Review

Please contact Walter H. Eggerton, Jr., PSM at (407) 836-7951 with any questions.

EPD Review

Please contact Elois Lindsey at 407-836-1448 with any questions.

Real Estate Management Review

Please contact Steve Lorman at (407) 836-7065 with any questions.

Roads & Drainage Review

County Engineer does not see any value in retaining this area for drainage purposes.

Please contact Julie McDevitt at (407) 836-7918 with any questions.

Transportation Planning Review

Please contact Tammi Chami at (407) 836-5943 with any questions.

		Parcel F 15-24-28-				
17	- Court	Rick Singh, CFA, Or	ange Gou	7 ⁻² 120 % Inty: Property Apr	R 120 praiser	8 17 8 16 8 16
8 15	120 %	R 120 10 K	କ୍ଷ <u>15</u>		R 1	15
8 18:14	58	8 120 11 ¹ 8	× 14	1 10 18	N 120	TANY APTIN ST TA
N N 13	120 🖏	k 120 12 k	名 13	120 🕅	× 120 ¹	2 13
	5TH ⊧S T≊	1	le:		NO TIDA	241.25
and and activity in the little is a second	10 24	16 8 120 1	10	N20		CTOS-7
	R 24 120 R 23 120		18	× 24 120		
N. Bart	R 22 120	120 2 120 2 120 3	8	× 23 120	8	1/1
	R 21 120	13 8 120 4	12	and the second s		20 1 1 80 12
1	g 20 120	18, 18, 120 5	52	^N 21 120 ^N 20 120	8	7 L 1
	R 19 120	120 6	25	X 19 120	8	16
300	R 18 120	x 28 120 7	ST	N 18 120	1	8 159
d	8 17 120	NG 120 8		8 17 120	19	6
r	× 16 120	13, 13 120 9	PINE	R 16	19	96 1403 96 1403
	R 15 120	18, 18, 120, 10,	12	8 15	ន	+ 158
5.	14 120	18 18 120 11	23	1 1 4 120	S 12	140.34
	13 120	18 18 120 12	*	K 13 120	8	1039 1403
	8		33	6TH ST		-10.00 110.00
8	production for the same and state and the same		R	UIIIUI		9 156 MO
55	18 24 120	X X 120 1	24	× 24 120	8	al Income
125	R 23	× 2 2 2	25	N 23 0 120	8 22	8 155 0 140.2
3 13	₩ 22 120 ₩ 21 120	र्श्व रू. 88 रू 120 3	祝 る	¹² 22 ² 120 ⊼ 21 120	1.9	The state of the s
4 N 601 ⁸⁹	<u>⊼ 21 120</u> R	ম 88 ম 120 4 ম	28	COSO*	23	\$ 154 or 140
			52	L. 192	42.9	
5	× 19 120 × 18 120	120 7	32			S 153 0
3 22	17 120	X X 120 8	52	1.18 B1.1	214	
12	N 16 0130	N 2 12 30 9	- 8	143.99	5	55 152
0 18	୍ୟ 15 ₁₂₀	N N 120 10	8	G ANO 2	13 8	
Created: 8/3/2020		·····	- 140	This map is	TAL P	y and is not a survey.
OCPA Web Map	Major Roads		iesidentisi	Commercial Industrial Vecant Land	Parke	6 Lot Number
Florida tumpike	Public Roads	A	gricuiture	Agricultural Curtilage	Lakes and Rivers	060 ⁶⁰ Parcel Numbe
a Interstate 4	Galed Roads	Block Line	commercial/	Hydro	Building	3106 Parcel Addres

Property Record - 15-24-28-4092-52-004

Orange County Property Appraiser • http://www.ocpafl.org

Property Summary as of 08/03/2020

Property Name 8600 5Th St

Names Zaman Sami-Uz Zaman Arif

Municipality ORG - Un-Incorporated

Property Use 0103 - Single Fam Class III

Mailing Address 8600 5Th St Orlando, FL 32836-7031

Physical Address 8600 5Th St Orlando, FL 32836



QR Code For Mobile Phone



282415409252004 06/02/2006

Property Features

Property Description

INST 20170368882 ERROR IN PROPERTY DESC--THERON H KEENS F/28 LOTS 19 THROUGH 24 BLK 52C

Total Land Area

18,046 sqft (+/-)

0.41 acres (+/-)

GIS Calculated



Land

Land Use Code	Zoning	Land Units	Unit Price	Land Value	Class Unit Price	Class Value
0100 - Single Family	R-CE	1 LOT(S)	working	working	working	working

Buildings

Model Code	01 - Single Fam Residence	Subarea Description	Sqft	Value
Type Code	0103 - Single Fam Class III	BAS - Base Area	336	working
Building Value	working	BAS - Base Area	1950	working
Estimated New Cost	working	FGR - Fin Garage	552	working
Actual Year Built	1989	FSP - F/Scr Prch	58	working
Beds	3			
Baths	2.0			
Floors	1			
Gross Area	2896 sqft			
Living Area	2286 sqft			
Exterior Wall	Conc/Cindr			
Interior Wall	Drywall			

Extra Features

Description	Date Built	Units	Unit Price	XFOB Value
FPL2 - Fireplace 2	01/01/1989	1 Unit(s)	working	working
SHNV - Shed No Value	01/01/2010	1 Unit(s)	working	working

Services for Location

Utilities/Services

Electric	Duke Energy
Water	Orange County
Recycling (Wednesday)	Orange County
Trash (Wednesday)	Orange County
Yard Waste (Thursday)	Orange County

Elected Officials

State Representative	Geraldine F. "Geri" Thompson
School Board Representative	Pam Gould
County Commissioner	Betsy VanderLey

State Senate
US Representative
Orange County Property
Appraiser

Victor M. Torres, Jr. Val Demings Rick Singh

Parcel Report for 15-24-28-4092-52-005			
120 % 120 10 % % 120 11 %	Sinth, CfA, Orange county Property Appraiser N 16 N 15 120 N 120 10 N N 1 N 14 N N 120 11 N N N 1 N 13 120 N N 120 12 N N N 1		
THST	241 25 82 75 TRACT OS-7		
$\begin{array}{c ccccccccccccccccccccccccccccccccccc$	ISBUILSTATESTATESTATESTATESTATESTATESTATESTATESTATESTATESTATESTATESTATESTATESTATESTATESTATESTATESTATESTATESTATESTATESTATESTATESTATESTATESTATESTATESTATESTATESTATESTATESTATESTATESTATESTATESTATESTATESTATESTATESTATESTATESTATESTATESTATESTATESTATESTATESTATESTATESTATESTATESTATESTATESTATESTATESTATESTATESTATESTATESTATESTATESTATESTATESTATESTATESTATESTATESTATESTATESTATESTATESTATESTATESTATESTATESTATESTATESTATESTATESTATESTATESTATESTATESTATESTATESTATESTATESTATESTATESTATESTATESTATESTATESTATESTATESTATESTATESTATESTATESTATESTATESTATESTATESTATESTATESTATESTATESTATESTATESTATESTATESTATESTATESTATESTATESTATESTATESTATESTATESTATESTATESTATESTATESTATESTATESTATESTATESTATESTATESTATESTATESTATESTATESTATESTATESTATESTATESTATESTATESTATESTATESTATESTATESTATESTATESTATESTATESTATESTATESTATESTATESTATESTATESTATESTATESTATESTATESTATESTATESTATESTATESTATESTATESTATESTATESTATESTATESTATESTATESTATESTATESTATESTATESTATESTATESTATESTATESTATESTATESTATESTATESTATESTATESTATESTATESTATESTATESTATESTATESTATESTATESTATESTATESTATESTATESTATESTATESTATESTATESTATESTATESTATESTATESTATESTATESTATESTATESTATESTATESTATESTATESTATESTATESTATESTATESTATESTATESTATESTATESTATESTATESTATESTATESTATESTATESTATESTATESTATESTATESTATESTATESTATESTATESTATESTATESTATESTATESTATESTATESTATESTATESTATESTATESTATESTATESTATESTATESTATESTATESTATESTATESTATESTATESTATESTATESTATESTATESTATESTATESTATESTATESTATESTATESTATESTATESTATESTATESTATESTATESTATESTATESTATESTATESTATESTATESTATESTATESTATESTATESTATESTATESTATESTATESTATESTATESTATESTATESTATESTATESTATESTATESTATESTATESTATESTATESTATESTATESTATESTATESTATESTATESTATESTATESTATESTATESTATESTATESTATESTATESTATESTATESTATESTATESTATESTATESTATESTATESTATESTATESTATESTATESTATESTATESTATESTATESTATESTATESTATESTATESTATESTATESTATESTATESTATESTATESTATESTATESTATESTA		
21 120 1 88 1 120 4 1	$\begin{array}{c ccccccccccccccccccccccccccccccccccc$		
17 120 120 8 16 120 120 8 15 120 120 120 14 120 120 120 12 120 120 120 12 120 120 120 13 120 120 10 14 120 120 11 120 120 11 120	6 214 6 143.99 8 152 0150 150 5 150 5 1		
and Florida	Proposed Ros Residential Industrial Vecant Land Vecant Land Agriculture Agriculture Curtitage Rivers OSOC Parcel Humbe		
Boot linder	Slock Line Commercial/ Institutional Hydro Building 3106 Parcel Addres Soft Line Sovernments/ Institutional/ Minc. Waste Land Block Number 111.9 Parcel Diment		

Property Record - 15-24-28-4092-52-005

Orange County Property Appraiser • http://www.ocpafl.org

Property Summary as of 08/03/2020

Property Name

Pine St

Names Pine Street/Volusia L L C

Municipality ORG - Un-Incorporated

Property Use 0001 - Vacant Residential **Mailing Address**

903 W Oak St Kissimmee, FL 34741-4941

Physical Address Pine St Orlando, FL 32836



QR Code For Mobile Phone



Property Features

Property Description

THERON H KEENS F/28 LOTS 13 THROUGH 18 BLK 52C

Total Land Area

18,046 sqft (+/-)

0.41 acres (+/-)

GIS Calculated

Land

https://www.ocpafl.org/Searches/ParcelInfoPrinterFriendly.aspx/PFSettings/AA1AB1AD0AE0BA0B... 8/3/2020

Land Use Code	Zoning	Land Units	Unit Price	Land Value	Class Unit Price	Class Value
0001 - Vacant Residential	R-1A	1 LOT(S)	working	working	working	working

Buildings

Extra Features

Description	Date Built	Units	Unit Price	XFOB Value
There are no extra features	associated with this	parcel		


Services for Location

Utilities/Services

Electric	Duke Energy
Water	Orange County
Recycling (Wednesday)	Orange County
Trash (Wednesday)	Orange County
Yard Waste (Thursday)	Orange County

Elected Officials

State Representative	Geraldine F. "Geri" Thompson
School Board Representative	Pam Gould
County Commissioner	Betsy VanderLey
State Senate	Victor M. Torres, Jr.
US Representative	Val Demings
Orange County Property Appraiser	Rick Singh



Property Record - 15-24-28-4092-29-210

Orange County Property Appraiser • http://www.ocpafl.org

Property Summary as of 08/03/2020

Property Name 11603 Pine St

Names Rahman Mahfuzur

Municipality ORG - Un-Incorporated

Property Use 0103 - Single Fam Class III Mailing Address 11603 Pine St Orlando, FL 32836-6219

Physical Address 11603 Pine St Orlando, FL 32836



QR Code For Mobile Phone



282415409229210 06/02/2006





282415409229210 06/02/2006

Property Features

Property Description

THERON H KEENS F/28 LOTS 21 THROUGH 24 BLK 29

Total Land Area

11,549 sqft (+/-) 0.27 acres (+/-) GIS Calcul	ated
-------------------------------------------------------------------	------

Land

Land Use Code	0	Price Land Value	Class Unit Price	
0100 - Single Family	R-CE 1 LOT(S) worki	ng working v	vorking	working
Buildings				
Model Code	01 - Single Fam Residence	Subarea Description	Sqft	Value
Type Code	0103 - Single Fam Class III	BAS - Base Area	1060	working
Building Value	working	FSP - F/Scr Prch	80	working
Estimated New Cost	working	FUS - F/Up Story	580	working
Actual Year Built	1990	UDG - Unf Dt Grg	400	working
Beds	3			
Baths	2.0			
Floors	2			
Gross Area	2120 sqft			
Living Area	1640 sqft			

Extra Features

Exterior Wall

Interior Wall

Description	Date Built	Units	Unit Price	XFOB Value
There are no extra features	associated with this	parcel		

Services for Location

Utilities/Services

Electric	Duke Energy
Water	Orange County

Wood.Shthn

Drywall

Recycling (Wednesday)	Orange County
Trash (Wednesday)	Orange County
Yard Waste (Thursday)	Orange County

Elected Officials

State Representative	Geraldine F. "Geri" Thompson
School Board Representative	Pam Gould
County Commissioner	Betsy VanderLey
State Senate	Victor M. Torres, Jr.
US Representative	Val Demings
Orange County Property Appraiser	Rick Singh

Specific Project Expenditure Report (Revised November 5, 2010) For use as of March 1, 2011

For Staff Use Only: Initially submitted on Updated On Project Name (as filed)

Case or Bid No.

ORANGE COUNTY SPECIFIC PROJECT EXPENDITURE REPORT

This lobbying expenditure form shall be completed in full and filed with all application submittals. This form shall remain cumulative and shall be filed with the department processing your application. Forms signed by a principal's authorized agent shall include an executed Agent Authorization Form.

This	is	the initial Form:	
This	is	a Subsequent Form:	



Part I Please complete all of the following:

Name and Address of Principal (legal name of entity or owner per Orange County tax rolls): SAM: -ZZ-ZAMAN, 8600 5Th Streed - or Cando FL 32836

Name and Address of Principal's Authorized Agent, if applicable:

List the name and address of all lobbyists, consultants, contractors, subcontractors, individuals or business entities who will assist with obtaining approval for this project. (Additional forms may be used as necessary.)

1.	Name and address of individual or business entity:
2.	Name and address of individual or business entity:
3.	Name and address of individual or business entity:
4.	Name and address of individual or business entity: Are they registered Lobbyist? Yes or No_/
5.	Name and address of individual or business entity:
6.	Name and address of individual or business entity:
7.	Name and address of individual or business entity:
8.	Name and address of individual or business entity: Are they registered Lobbyist? Yes or No

Page | 1 of 3

	For Staff Use Only:	
Specific Project Expenditure Report (Revised November 5, 2010)	Initially submitted on	
For use as of March 1, 2011	Updated On	
Proje	ct Name (as filed)	
	Case or Bid No.	
Dant II		

Part II Expenditures:

For this report, an "expenditure" means money or anything of value given by the principal and/or his/her lobbyist for the purpose of lobbying, as defined in section 2-351, Orange County Code. This may include public relations expenditures including, but not limited to, petitions, fliers, purchase of media time, cost of print and distribution of publications. However, the term "expenditure" does not include:

- Contributions or expenditures reported pursuant to chapter 106, Florida Statutes;
- Federal election law, campaign-related personal services provided without compensation by individuals volunteering their time;
- Any other contribution or expenditure made by or to a political party;
- Any other contribution or expenditure made by an organization that is exempt from taxation under 26 U.S.C. s. 527 or s. 501(c)(4), in accordance with s.112.3215, Florida Statutes; and/or
- Professional fees paid to registered lobbyists associated with the project or item.

The following is a complete list of all lobbying expenditures and activities (including those of lobbyists, contractors, consultants, etc.) incurred by the principal or his/her authorized agent and expended in connection with the abovereferenced project or issue. You need not include de minimus costs (under \$50) for producing or reproducing graphics, aerial photographs, photocopies, surveys, studies or other documents related to this project.

Date of Expenditure	Name of Party Incurring Expenditure	Description of Activity	Amount Paid
		TOTAL EXPENDED THIS REPORT	\$0.08

Specific Project Expenditure Report (Revised November 5, 2010) For use as of March 1, 2011	For Staff Use Only: Initially submitted on Updated On roject Name (as filed) Case or Bid No
my knowledge and belief. I acknowledge and	ATION REQUIRED his specific project expenditure report is true and correct based on agree to comply with the requirement of section 2-354, of the Orange penditure report for any additional expenditure(s) incurred relating to
this project prior to the scheduled Board of Co failure to comply with these requirements to fil result in the delay of approval by the Board of for which I shall be held responsible. In accord that whoever knowingly makes a false statement	unty Commissioner meeting. I further acknowledge and agree that le the specific expenditure report and all associated amendments may County Commissioners for my project or item, any associated costs dance with s. 837.06, Florida Statutes, I understand and acknowledge ant in writing with the intent to mislead a public servant in the guilty of a misdemeanor in the second degree, punishable as
Date: 7-27-20 Signa	S. Zaman ture of a Principal or a Principal's Authorized Agent (check appropriate box) NAME AND TITLE: <u>SAML UZ-ZAMAN</u>
Chur Un Laman. He/she is perso	was acknowledged before me this <u>21</u> day of <u>July</u> , 20 <u>10</u> by onally known to me or has producedas
identification and did/did not take an oath. Witness my hand and official seal in the in the year <u>1010</u> .	he county and state stated above on the <u>21</u> day of <u>July</u> , Signature of Notary Public Notary Public for the State of Florida My Commission Expires: <u>MAY</u> 4, 2022
SHITL SIGN	

S:dcrosby\ ethics pkg - final forms and ords\2010 workgroup\specific project expenditure form 3-1-11

Page | 3 of 3

OC CE FORM 2D FOR DEVELOPMENT-RELATED ITEMS (November 5, 2010) For use after March 1, 2011

For Staff Use Only:	
Initially submitted on	
Updated on	
Project Name (as filed)	
Case Number	

RELATIONSHIP DISCLOSURE FORM FOR USE WITH DEVELOPMENT RELATED ITEMS, EXCEPT THOSE WHERE THE COUNTY IS THE PRINCIPAL OR PRIMARY APPLICANT

This relationship disclosure form must be submitted to the Orange County department or division processing your application at the time of filing. In the event any information provided on this form should change, the Owner, Contract Purchaser, or Authorized Agent(s) must file an amended form on or before the date the item is considered by the appropriate board or body.

or aff se nly	Part I			
(The)	INFORMATION ON OWNER OF RECORD PER ORANGE COUNTY TAX ROLLS:			
2	Name: Sami-Uz.Zaman			
-8	Business Address (Street/P.O. Box, City and Zip Code): 32834			
(mark)	8600 STH Address			
5	Business Phone (19) 321-315-2747			
5	Facsimile ()			
(e	INFORMATION ON CONTRACT PURCHASER, IF APPLICABLE:			
Lane	Name:			
	Business Address (Street/P.O. Box, City and Zip Code):			
	Business Phone ()			
	Facsimile ()			
in e N				
	INFORMATION ON AUTHORIZED AGENT, IF APPLICABLE:			
	(Agent Authorization Form also required to be attached)			
	Business Address (Street/P.O. Box, City and Zip Code):			
	Business Phone ()			
	Facsimile ()			
age	1 of 3			

OC CE FORM 2D FOR DEVELOPMENT-RELATED ITEMS (November 5, 2010) For use after March 1, 2011

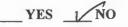
For Staff Use Only:				
Initially submitted on				
Updated on				
Project Name (as filed)				
Case Number				

Part II

IS THE OWNER, CONTRACT PURCHASER, OR AUTHORIZED AGENT A RELATIVE OF THE MAYOR OR ANY MEMBER OF THE BCC?

YES NO

IS THE MAYOR OR ANY MEMBER OF THE BCC AN EMPLOYEE OF THE OWNER, CONTRACT PURCHASER, OR AUTHORIZED AGENT?



IS ANY PERSON WITH A DIRECT BENEFICIAL INTEREST IN THE OUTCOME OF THIS MATTER A BUSINESS ASSOCIATE OF THE MAYOR OR ANY MEMBER OF THE BCC? (When responding to this question please consider all consultants, attorneys, contractors/subcontractors and any other persons who may have been retained by the Owner, Contract Purchaser, or Authorized Agent to assist with obtaining approval of this item.)



If you responded "YES" to any of the above questions, please state with whom and explain the relationship:

·

(Use additional sheets of paper if necessary)

OC CE FORM 2D FOR DEVELOPMENT-RELATED ITEMS (November 5, 2010) For use after March 1, 2011

For Staff Use Only:					
Initially submitted on					
Updated on					
Project Name (as filed)					
Case Number					

Part III ORIGINAL SIGNATURE AND NOTARIZATION REQUIRED

I hereby certify that information provided in this relationship disclosure form is true and correct based on my knowledge and belief. If any of this information changes, I further acknowledge and agree to amend this relationship disclosure form prior to any meeting at which the above-referenced project is scheduled to be heard. In accordance with s. 837.06, Florida Statutes, I understand and acknowledge that whoever knowingly makes a false statement in writing with the intent to mislead a public servant in the performance of his or her official duty shall be guilty of a misdemeanor in the second degree, punishable as provided in s. 775.082 or s. 775.083, Florida Statutes.

Laman

Signature of Owner, Contract Purchaser or Authorized Agent

Date: 7-27-20

Print Name and Title of Person completing this form: SAMI - UZ ZAMAN

STATE OF FLORIDA COUNTY OF FLORIDA

I certify that the foregoing instrument was acknowledged before me this <u>21</u> day of <u>July</u>, 20<u>20</u> by <u>Sture UE 7 AMAN</u>. He/she is <u>personally known to me</u> or has produced _______ as identification and did/<u>did not</u> take an oath.

Witness my hand and official seal in the county and state stated above on the 27 day of ____, in the year **Lone** ature of Notary Public Notary Public for the State of Florida State of Florida Commission # GG 173818 My Commission Expires: Comm. Expires May 4. 2022 4,2000 Bonded through Nationa No:ary Assn Staff signature and date of receipt of form. Staff reviews as to form and de

form oc ce 2d (relationship disclosure form - development) 3-1-11

AGENT AUTHORIZATION FORM

COUNTY						
FOR PROJECTS LOCATED IN ORANGE COUNTY, FLORIDA						
I/WE, (PRINT PROPERTY OWNER NAME) MAHER RAHPAN, AS THE OWNER(S) OF THE REAL PROPERTY DESCRIBED AS FOLLOWS, 11683 P.NE ST DRAMD FL 3203600						
HEREBY AUTHORIZE TO ACT AS MY/OUR AGENT (PRINT AGENT'S NAME), SAMI-UZ-ZAMAN,						
TO EXECUTE ANY PETITIONS OR OTHER DOCUMENTS NECESSARY TO AFFECT THE APPLICATION APPROVAL REQUESTED						
AND MORE SPECIFICALLY DESCRIBED AS FOLLOWS,, AND TO						
APPEAR ON MY/OUR BEHALF BEFORE ANY ADMINISTRATIVE OR LEGISLATIVE BODY IN THE COUNTY CONSIDERING THIS						
APPLICATION AND TO ACT IN ALL RESPECTS AN OUR AGENT IN MATTERS PERTAINING TO THE APPLICATION.						
Date: <u>7-17-20</u> Signature of Property Owner Print Name Property Owner						
Date:Signature of Property Owner Print Name Property Owner						
STATE OF FLORIDA : COUNTY OF OYONGE :						
I certify that on 7/17/2020, before me, <u>MAHFUZUR RAHMAN</u> , an officer duly authorized by the State of Florida and in the county mentioned above, to take acknowledgements, personally appeared <u>ALTAGRAC</u> se evidence, and who has acknowledged before me that he or she executed the instrument and bid (country) received above on the <u>17</u> th day of <u>CG 14211</u> , in the year <u>2000</u> , in the year <u>2000</u> , in the year <u>2000</u> , Signature of Notary Public <u>Signature of Notary Public</u>						
Notary Public for the State of Florida						
My Commission Expires: 3-2021						
Legal Description(s) or Parcel Identification Number(s) are required:						
PARCEL ID #:						
LEGAL DESCRIPTION:						

R:\Development Engineering\DRC\DRC Coordinators\Applications\Agent Authorization Form 8 X 11 (2).Doc (12/22/08)

د منتخب المعادية المنابع المعادية المنابع المعادية المعادية المنابع المعادية المعادية المعادية المعادية المعادية

ORANGE					
AGENT AUTHORIZATION FORM					
FOR PROJECTS LOCATED IN ORANGE COUNTY, FLORIDA					
I/WE, (PRINT PROPERTY OWNER NAME)					
REAL PROPERTY DESCRIBED AS FOLLOWS, THERON H-KEPNS F/28 LUT 13 THU 18, DO					
HEREBY AUTHORIZE TO ACT AS MY/OUR AGENT (PRINT AGENT'S NAME), $S \cap M_1 - U Z - ZA MA N$, TO EXECUTE ANY PETITIONS OR OTHER DOCUMENTS NECESSARY TO AFFECT THE APPLICATION APPROVAL REQUESTED					
AND MORE SPECIFICALLY DESCRIBED AS FOLLOWS,, AND TO					
APPEAR ON MY/OUR BEHALF BEFORE ANY ADMINISTRATIVE OR LEGISLATIVE BODY IN THE COUNTY CONSIDERING THIS					
APPLICATION AND TO ACT IN ALL RESPECTS AS OUR AGENT IN MATTERS PERTAINING TO THE APPLICATION.					
Date: 7/15/2020 Illes IMTIAL AHMED.					
Date: 7/15/2020 Signature of Property Owner Signature of Property Owner C PINE STREET / Volusia LLC.)					
Date:Signature of Property Owner Print Name Property Owner					
STATE OF FLORIDA : COUNTY OF COURT :					
I certify that on $07-15-2000$, before me, $606m$, 5007 , an officer duly authorized by the State of Florida and in the county mentioned above, to take acknowledgements, personally appeared 107147 , 1070 , to me known to be the person described in this instrument or to have produced 1070 , as evidence, and who has acknowledged before me that he or she executed the instrument and did / did not take an oath.					
Witness my hand and official seal in the county and state stated above on the 15^{44} day of 14^{5} , in the year 26^{20} .					
(Not TV SPA) Notary Public State of Florida Golam Sadal My Commission GG 313082 Expires 03/27/2023 Ly Commission Expires: 03-23-223					
Legal Description(s) or Parcel Identification Number(s) are required:					
PARCEL ID #: 15-24-28-4092-005					
LEGAL DESCRIPTION:					
THERON H KEENS F/28 LOTS 13 THROUGH 18 BLK 52C					

ť

ORANGE COUNTY RECEIPT

PUBLIC WORKS DEPA 4200 S. JOHN YOUNG I ORLANDO, FL 32839-9 TELEPHONE: (407)836	PARKWAY 206	DATE: 8/13/2020
ISSUED TO: Zam FIRM OR INDIVIDUAL K ADDRESS CITY/STATE/ZIP		· · · · · · · · · · · · · · · · · · ·
DRC APPEAL E-PROJECT FIN. SUB. DIV. EXC & FILL INSPECTION PERMIT TRNSFR RFND PETITION TO VACATE RECORDING ROW SEPTIC TANK UU 100-YR FLOOD STUDY FLOOD PLAIN PERMIT COPIES – STRMWTR BLDG MOVE ESCORT INSTALL SIGNS TRAFFIC SIGNAL SVC SPECIAL EVENT REV MOT COPIES MISC	\$ <u>1003.00</u> \$ \$ \$ \$ \$ \$	DESCRIPTION (PERMIT #, NAME)
PSP \$ 2700-4110 \$ 3100-4110 \$ 3200-4110 \$ 1300-4110 \$ 2420-4110 \$ 0600-4110 \$ 3200-4110 (ARE	\$ \$ \$ \$	DP Fire Rescue 2700-4030 # 0600-2210 3100-4030 3200-4030 1300-4030 3200-4030 (ARBOR)
PSP CHG DET \$ 2700-4110 \$ 3100-4110 \$ 1300-4110	DP CHG DET \$ 2700-4030 \$ 3100-4030 \$ 1300-4030	\$ 2700-4030 \$ 2700-2965 \$ 3100-4030 \$ 3100-2965
ESCROW DEPOSIT SIDEWALK CONTR TOTAL RECEIVED RECEIVED BY	\$ \$ \$ <u>1003.00</u> CHEC Idm Bearder I	RECEIPT # 84429
62-3 (10/08)		