Interoffice Memorandum

REAL ESTATE MANAGEMENT ITEM 5

DATE:

March 26, 2021

TO:

Mayor Jerry L. Demings

-AND-

County Commissioners

THROUGH:

Mindy T. Cummings, Manager

Real Estate Management Division

FROM:

Tamara Pelc, Senior Title Examiner

CONTACT

PERSON:

Mindy T. Cummings, Manager

DIVISION:

Real Estate Management

Phone: (407) 836-7090

ACTION

REQUESTED:

Approval of Quit Claim Deed from the Central Florida Expressway

Authority to Orange County and authorization to disburse funds to pay

recording fees and record instrument.

PROJECT:

Polo Glen at Lake Betty Park Site

District 2

PURPOSE:

Acquisition of property for a multi-use recreational trail and associated

amenities as part of the Coast to Coast Trail project, a partnership between Orange County ("County") and the Florida Department of Transportation;

County will also use the property for utility purposes

ITEM:

Quit Claim Deed

Cost:

Donation

Total size: 3.48 acres

BUDGET:

Account No: 1265-062-1962-6310

FUNDS:

\$86.50 Payable to Orange County Comptroller

(recording fees)

Real Estate Management Division Agenda Item 5 March 26, 2021 Page 2

APPROVALS:

Real Estate Management Division Parks and Recreation Division

REMARKS:

On or about April 21, 2020, the County made a written request to the Central Florida Expressway Authority ("CFX") for CFX to determine if the property, a narrow strip of land approximately 50 feet wide and approximately 3,275 feet long can be declared surplus and transferred pursuant to Section 125.38, Florida Statutes.

In the Quit Claim Deed to County, CFX reserves unto itself, its successors and assigns, all rights of ingress, egress, light, air, and view to, from, or across any State Road (S.R.) 414 right-of-way. County has no rights of ingress, egress, or access to S.R. 414 from the conveyed land, nor does County have any rights of light, air or view from conveyed land. CFX is not conveying or restoring any other abutters' rights, including, without limitation, any claims for ingress, egress, air, light and view between the conveyed land, any abutting property. County, agrees for itself, and its successors and assigns, to prevent any use of the conveyed lands which would interfere with S.R. 414. County, acknowledges that the conveyed lands are acquired via eminent domain and are subject to Section 73.013, Florida Statutes. County, agrees for itself, and its successors and assigns, that in the event County no longer uses the conveyed lands for public pedestrian, recreational, or utility purposes, then all right, title and interest to the conveyed lands automatically revert to CFX.

REQUEST FOR FUNDS FOR LAND ACQUISITION **Under BCC Approval Under Ordinance Approval** Date: March 17, 2021 Total Amount: \$86.50 Project: Polo Glen at Lake Betty Park Site Parcels: 375A Part 3 and 375C Charge to Account # 1265-062-1962-6310 Suedmeyer Printed Name TYPE TRANSACTION (Check appropriate block(s)) Pre-Condemnation Post-Condemnation District # 2 Acquisition at Approved Appraisal Name, Address, FEIN No. Acquisition at Below Approved Appraisal Acquisition at Above Approved Appraisal Advance Payment Requested (recording fees) Donation DOCUMENTATION ATTACHED (Check appropriate block(s)) Contract/ Agreement Copy of Executed Instruments Certificate of Value Settlement Analysis Payable to: Orange County Comptroller

				.*		
INTOCOTA NITA	OUTCOME AT	コニ エヘ ガこ ロルシピロ	LID BY THE BEAL	. ESTATE MANAGEME	MANDINACIONI	(DO NOT MAIL)
INFORTANT.	CHECKS A	くに IO DE PICNEV	UP DI MEREAL		INI DIVISION	

3/17/2021 Recommended by Clizabeth Price Jackson Elizabeth Price Jackson, St. Title Examiner, Real Estate Management Div. Date

Payment Approved

Mindy T. Cummings, Manager, Real Estate Management Div.

Digitally signed by William Blackham Date: 2021.03.17 11:50:27 -04'00' William Blackham Payment Approved

William Blackham, Asst. Mgr. Real Estate Management Div.

Certified

Approved by BCO Deputy Clerk to the Board

Examined/Approved

REMARKS:

Comptroller/Government Grants

Anticipated Closing Date: As soon as checks are available.

APR 1 3 2021

Date

Date

Date

Check No. / Date

APPROVED BY ORANGE COUNTY BOARD OF COUNTY COMMISSIONERS

APR 1 3 2021

APPROVED
BY ORANGE COUNTY BOARD
OF COUNTY COMMISSIONERS
APR 1 3 2021

Prepared By: Central Florida Expressway Authority 4974 ORL Tower Road Orlando, FL 32807

Reserved for Recording

Project 414-211 Parcels 375A Part 3 and 375C

This deed is exempt from Florida documentary stamp tax under Department of Revenue Rules 12B-4.002(4)(a), 12B-4.014(10), F.A.C., and Section 201.02(6), Florida Statutes.

QUIT CLAIM DEED

THIS QUIT CLAIM DEED, dated as of the date of execution below, by CENTRAL FLORIDA EXPRESSWAY AUTHORITY, a body corporate and an agency of the State of Florida, created by Part III of Chapter 348, Florida Statutes, whose address is 4974 ORL Tower Road, Orlando, Florida 32807 ("Grantor"), and ORANGE COUNTY, a charter county and political subdivision of the State of Florida, whose address is P.O. Box 1393, Orlando, Florida 32802-1393 ("Grantee").

WITNESSETH, that the Grantor, for and in consideration of the sum of Ten and 00/100 Dollars (\$10.00) and other valuable considerations, the receipt and sufficiency whereof is hereby acknowledged, does hereby remise, release, and forever quit-claim unto the said Grantee, all the right, title, interest, claim, and demand which the Grantor has in and to the following described real property, situate, lying and being in Orange County, Florida, more particularly described as follows ("Property"):

SEE ATTACHED EXHIBIT "A"

Property Appraiser's Parcel Identification Number: 30-21-29-0000-00-123

TO HAVE AND TO HOLD the same together with all and singular the appurtenances thereunto belonging or in anywise appertaining and all the estate, right, title, interest, lien, equity, and claim whatsoever of the Grantor, either in law or equity, to the only proper use, benefit, and behoove of the Grantee forever.

SUBJECT TO the covenants, conditions, restrictions, reservations, and easements which are set forth below:

- a) Grantor reserves unto itself, its successors and assigns, all rights of ingress, egress, light, air, and view to, from, or across any State Road (S.R.) 414 right-of-way property which may otherwise accrue to any portion of the Property abutting said right-of-way. Grantee has no rights of ingress, egress, or access to S.R. 414 from the Property, nor does Grantee have any rights of light, air or view from S.R. 414 associated with the Property. Grantor is not conveying or restoring any other abutters' rights, including, without limitation, any claims for ingress, egress, air, light and view between the Property being conveyed, any abutting property, S.R. 414 and any other remaining property owned by Grantor. Notwithstanding anything herein to the contrary, nothing herein shall be deemed or construed as limiting or preventing Grantee from using, inspecting, maintaining, servicing, repairing, replacing, reconstructing, and/or allowing the general public to use and enjoy for transportation and/or recreational purposes, that certain segment of multi-use recreational trail, sidewalk, and/or associated amenities, to hereafter become a part of the Coast to Coast Trail, which segment, as of the date hereof, already currently crosses and lies across the boundary between the Property and the right-of-way of S.R. 414.
- b) By acceptance of this deed, Grantee expressly agrees for itself, and its successors and assigns, to prevent any use of the Property which would interfere with S.R. 414 or otherwise constitute a hazard for S.R. 414 or any related system or structure.
- c) By acceptance of this deed, Grantee acknowledges that the Property was acquired via eminent domain and is subject to Section 73.013, Florida Statutes.
- d) By acceptance of this deed, Grantee expressly agrees for itself, and its successors and assigns, that in the event Grantee no longer uses the Property (or any part thereof) for public pedestrian, recreational, or utility purposes, then all right, title, and interest to the Property that is not used for public pedestrian, recreational, or utility purposes shall automatically revert back to CFX at CFX's option and at no cost to CFX. The conveyance provided herein is made by a governmental entity to a governmental entity and therefore excepted from the provisions of Section 689.18, Florida Statutes, and excluded from the application of the statutory rules against perpetuities as set forth in Section 689.225(2), Florida Statutes.
- e) Easements, covenants, restrictions, agreements, conditions, limitations, reservations and matters of record, if any, provided; however, this reference shall not operate to reimpose the same.
- f) Ad valorem real property taxes and assessments, if applicable, for the year 2020 and subsequent years.

The preparer of this deed was neither furnished with, nor requested to review, an abstract of title for the above described Property and therefore expresses no opinion as to the condition of title.

IN WITNESS WHEREOF, the said Grantor has caused these presents to be signed in its name by its duly authorized representative.

Signed goaled and delivered	·			
Signed, sealed, and delivered in the presence of:	"GRANTOR"			
	CENTRAL FLORIDA EXPRESSWAY AUTHORITY			
Printed Name: L Michelle Markisch	By: Buddy Dyer, Chairman			
Printed Name: Lisa Lumbard	Date:, 2021			
Regla ("Mimi") Lamaute Recording Clerk	uto.			
	APPROVED AS TO FORM AND LEGALITY FOR THE EXCLUSIVE USE AND RELIANCE BY THE CENTRAL FLORIDA EXPRESSWAY AUTHORITY.			
	Diego "Woody" Rodriguez, Esquire General Counsel			
	Date:			
STATE OF FLORIDA COUNTY OF ORANGE				
The foregoing instrument was acknowledg online notarization, this day of CENTRAL FLORIDA EXPRESSWAY AT	ed before me by means of physical presence or 2021 by Buddy Dyer, Chairman, of the UTHORITY, a public and governmental body, existing te of Florida, on behalf of the organization. He is			
personally known to me or \square has produced	· · · · · · · · · · · · · · · · · · ·			
(SEAL REGLA CARIDAD LAMAU Commission # GG 35273 Explies November 6, 202 Bonded I hru Budget Notary Service	Notary Public Printed Name: Commission No.:			
O	My Commission Expires:			

Quit Claim Deed Page 3 of 4

EXHIBIT "A" Legal Description of Property

(see attached one (1) document totaling six (6) pages)

SKETCH OF DESCRIPTION THIS IS NOT A SURVEY PARCEL 375A PARTS 2 AND 3 SHEET 2 OF 5

PARSEL 375A PART 2, RIGHT OF WAY

THAT PART OF THE NORTHWEST 1/4 OF SECTION 30. TOWNSHIP 21 SOUTH, RANGE 29 EAST, DRANGE COUNTY, ELORIDA DESCRIBED AS:

COMMENCING AT A 4 X4 CONCRETE MONUMENT WITH DISC STAMPED TEDOT WE LB 1" AT THE SOUTHWEST CORNER OF THE NORTHWEST 1/4 OF SECTION 30, THENDE NORTH DOP15'23" EAST ALONG THE WEST LINE OF NORTHWEST 1/4 OF SECTION 30, TOWNSULF 21 SOUTH, RANGE 29 EAST A DISTANCE OF 501.78 FEET TO A POINT ON THE SOUTH LINE OF THE ATLANTIC COAST LINE RAILROAD COMPANY RIGHT OF WAY; THENCE NORTH \$256'19" EAST ALONG SAID SOUTH RIGHT OF WAY LINE A DISTANCE OF 293.29 FEET TO THE INTERSECTION WITH THE NORTHWESTERLY EXTENSION OF THE NORTHEASTERLY RIGHT OF WAY LINE OF THE FORMS SLABOARD ATRILINE (SAL) RAILWAY COMPANY RIGHT OF WAY AND THE POINT OF BEGINNING; THENCE MORTH 52°41'27" WEST ALONG SAID NORTHWESTERLY EXTENSION OF THE NORTHEASTERLY NIGHT OF WAY LINE A DISTANCE OF 84.31 FEET TO A POINT ON THE NORTH LINE OF THE ATLANTIC COAST LINE RAILROAD COMPANY RIGHT OF WAY; THENCE NORTH 81°56'19" EAST ALONG SAID NORTH RIGHT OF WAY LINE A DISTANCE OF 1045.19 FEET TO A POINT; THENCE SOUTH 00°31'08" WEST A DISTANCE OF 5.06 FEET TO A POINT; THENCE NORTH BI°56'19" EAST ALONG SAID NORTHERLY RIGHT OF WAY A DISTANCE OF 39.53 FEET TO A POINT ON SAID SOUTHERLY RIGHT OF WAY A DISTANCE OF 39.53 FEET TO A POINT ON SAID SOUTHERLY RIGHT OF WAY LINE A DISTANCE OF 5.95.59 EAST ALONG SAID WESTERLY RIGHT OF WAY LINE A DISTANCE OF 5.95.79" EAST ALONG SAID WESTERLY RIGHT OF WAY LINE A DISTANCE OF 5.95.79" EAST ALONG SAID SOUTHERLY RIGHT OF WAY LINE A DISTANCE OF 5.95.79" WEST ALONG SAID SOUTH RIGHT OF WAY LINE A DISTANCE OF 5.95.79" WEST ALONG SAID SOUTH RIGHT OF WAY LINE A DISTANCE OF 5.05 FEET TO A POINT; THENCE SOUTH 81°56'19" WEST ALONG SAID SOUTH RIGHT OF WAY LINE A DISTANCE OF 5.05 FEET TO A POINT; THENCE SOUTH 81°56'19" WEST ALONG SAID SOUTH RIGHT OF WAY LINE A DISTANCE OF 5.05 FEET TO A POINT; THENCE SOUTH 81°56'19" WEST ALONG SAID SOUTH RIGHT OF WAY LINE A DISTANCE OF 5.05 FEET TO A POINT; THENCE SOUTH 81°56'19" WEST ALONG SAID SOUTH RIGHT OF WAY LINE A DISTANCE OF 5.05 FEET TO THE POINT OF BEGINNING; CONTAINING

PARCEL 375A PART 3, RIGHT OF WAY

THAT PART OF SECTION 30, TOWNSHIP 21 SOUTH, RANGE 29 EAST, DRANGE COUNTY, FLORIDA DESCRIBED AS:

COMMENCING AT A 5/8" IRON ROD WITH CAP STAMPED "FDOT JWG LBIT AT THE SOUTHEAST CORNER OF THE NORTHWEST 1/4 OF SECTION 30. TOWNSHIP 21 SOUTH, RANGE 29 EAST: THENCE SOUTH 88°47'51" EAST ALONG THE SOUTH LINE OF THE NORTHEAST QUARTER OF SECTION 30. A DISTANCE OF 126.36 FEET TO A POINT ON THE EAST RIGHT OF WAY LINE OF STATE ROAD 500. (U.S. HIGHWAY 441. ORANGE BLOSSOM TRAIL); THENCE NORTH 29°26'36" WEST ALONG SAID EAST RIGHT OF WAY LINE A DISTANCE OF 1002.95 FEET TO A POINT ON THE SOUTH LINE OF THE ATLANTIC COAST LINE RAILROAD RIGHT OF WAY; THENCE NORTH 81°56'19" EAST ALONG THE SOUTHERLY RAILROAD RIGHT OF WAY; THENCE NORTH 81°56'19" EAST ALONG THE SOUTHERLY RAILROAD RIGHT OF WAY LINE A DISTANCE OF 378.31 FEET TO THE POINT OF CURVATURE OF A CURVE CONCAVE TO THE NORTHWEST HAVING A RADIUS OF 1934.82 FEET AND A CHORD OF 1155.31 FEET WHICH BEARS NORTH 64°34'03" EAST; THENCE RUN NORTHEASTERY 1173.20 FEET ALONG SAID SOUTHERLY RIGHT OF WAY LINE AND THE ARC OF SAID CURVE THROUGH A CENTRAL ANGLE OF 34°44'31" TO THE POINT OF TANGENCY; THENCE NORTH 47°11'48" EAST ALONG AFOREMENTIONED SOUTHERLY LINE OF THE ATLANTIC COASTLINE RAILROAD RIGHT OF WAY A DISTANCE OF 846.53 FEET TO THE POINT OF BEGINNING; THENCE NORTH 89°15'45" WEST DEPARTING SAID SOUTH RIGHT OF WAY LINE A DISTANCE OF 72.58 FEET TO A POINT ON THE NORTHERLY LINE OF THE ATLANTIC COAST LINE RAILROAD RIGHT OF WAY; THENCE NORTH 47°11'48" EAST ALONG SAID NORTHELRY RIGHT OF WAY LINE A DISTANCE OF 907.16 FEET TO A POINT ON THE NORTH LINE OF SECTION 30, SAID POINT ALSO BEING A POINT ON THE RAINGE COUNTY COUNTY SEMINOLE COUNTY LINE; THENCE SOUTH 89°25'26" EAST ALONG SAID COUNTY LINE A DISTANCE OF 72.79 FEET TO A POINT ON SAID SOUTHERLY RIGHT OF WAY LINE A DISTANCE OF 907.16 FEET TO A POINT ON THE ORANGE COUNTY COUNTY SEMINOLE COUNTY LINE; THENCE SOUTH 89°25'26" EAST ALONG SAID COUNTY LINE A DISTANCE OF 907.45 FEET TO THE POINT OF BEGINNING; CONTAINING 1.041 ACRES, MORE OR LESS.

For ORLANDO-ORANGE COUNTY EXPRESSWAY AUTHORITY

Date: Nav 14. 2007

Project No.: P04-01

Drawns R. SMITH Chkd.: HPV

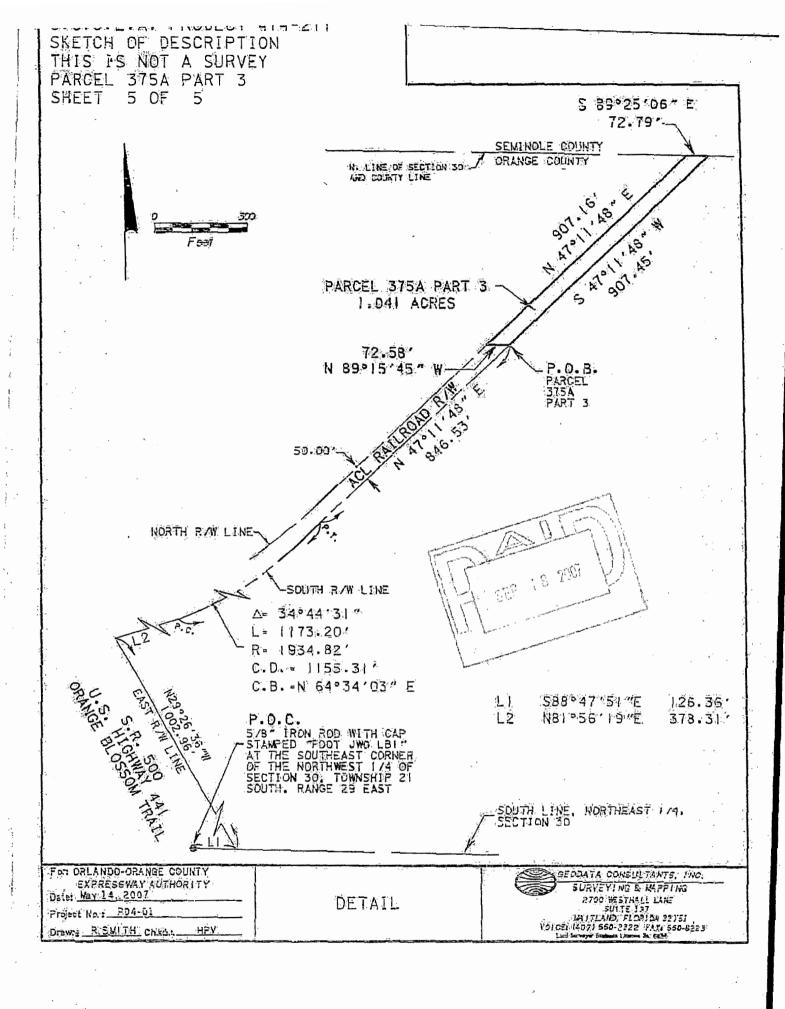
LEGAL DESCRIPTION



GEODATA CONSULTANTS, INC.

SURVEYING & MAPPING 2700 WESTHALL LANE SUITE 137

SUITE 137 NA 1714ND, FLORIDA 32751 VOI 01: (407) 550-2322 FAX: 550-3223 Lud Sulvyo Bulkon Unaux Bi 1535



O.O.C.E.A. PROJECT 414-211 SKETCH OF DESCRIPTION THIS IS NOT A SURVEY PARCEL 375 & 875 - SHEET 1 OF

BEARINGS SHOWN HEREON ARE BASED ON THE NORTH LINE OF THE N.E. 1/4 OF SECTION 30, TOWNSHIP 21 SOUTH, RANGE 29 EAST BEING N 89°25'06" W.

UNLESS IT BEARS THE SIGNATURE AND ORIGINAL RAISED SEAL OF A FLORIDA LICENSED SURVEYOR AND MAPPER, THIS SKETCH IS FOR INFORMATIONAL PURPOSES ONLY.

INFORMATION FROM FIRST AMERICAN TITLE INSURANCE COMPANY CERTIFICATE OF TITLE INFORMATION FILE NUMBER 850577 WAS USED IN THE PREPARATION OF THIS SKETCH.

LEGEND: ACL - ATLANTIC COASTLINE C - CENTERLINE

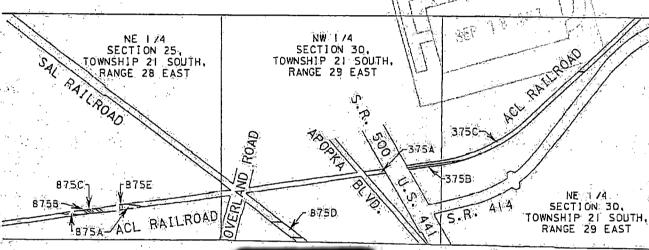
C - CENTE

- LENGTH R - RADIUS

C.D. - CHORD
C.B. - CHORD BEARING
R/W - RIGHT OF WAY
S.R. - STATE ROAD
P.O.B. - POINT OF BEGINNING
O.R.B. - OFFICIAL RECORDS BOOK

O.R.B. - OFFICIAL RECORDS BOOK
PG. PAGE
P.C. - POINT OF CURVATURE
P.T. - POINT OF TANGENCY
P.C.C. - POINT OF COMPOUND CURVATURE
P.R.C. - POINT OF REVERSE CURVATURE
SAL - SEABOARD AIR LINE

KEY SHEET





3.75A - PARCEL 3.75 PART A - RIGHT OF WAY SEE SHEETS 2 AND 6 3.75B - PARCEL 3.75 PART B - LIMITED ACCESS R./W SEE SHEETS 2 AND 7 3.75C - PARCEL 3.75 PART C - RIGHT OF WAY SEE SHEETS 2. 3 AND 7 8.75A - PARCEL 8.75 PART A - AERIAL RIGHTS EASEMENT SEE SHEETS 3 AND 8

875B - PARCEL 875 PART B - MAINTENANCE EASEMENT SEE SHEETS 4 AND 9 875C - PARCEL 875 PART C - DRAINAGE EASEMENT SEE SHEETS 4 AND 10

875D - PARCEL 875 PART D - AERIAL RIGHTS EASEMENT SEE SHEETS 4 AND 11

875E PARCEL 875 PART E - ACCESS EASEMENT SEE SHEETS 5 AND 12



For: ORLANDO-ORANGE COUNTY EXPRESS WAY AUTHORITY Date: Oct. 10, 2006

Project Na : P04-D1

Drawn: R.SMITH Chkd.:

BEDDATA CONSULTANTS. INC. SURVEYING & MAPPING

2700 WESTHALL LANE SUITE 137 MAITLAND, FLORIDA 32751 VDICE: 14071 550-2322 FAX: 550-8223 Lord Spreys Bininess License No. 6556 I MEREDY CERTIFY THAT THIS LEGAL DESCRIPTION AND SECTION IS PORTED TO
THE BEST OF MY PROPERDED AND BELLEF. I FURTHER TERTIFY THAT THIS LEGAL
DESCRIPTION AND SECTION ACTES FOR AN INNAUL TERMINAL CHAMMADO AS EST
FORTH BY THE FLORIDA EDARD OF PROFESSIONS LICENTRY ORS AND MAPPERS IN
CHAPTER SIGHT, A TUBBER ADMINISTRAÇÃ COOR, POSEMINAT TO CHAPTER ATO
THE FLORIDA STATUTIS SOUR CE AD HOTER, AND MY AT TORE SHOWN IC RECR.

O.O.C.E.A. PROJECT 414-211 SKETCH OF DESCRIPTION THIS IS NOT A SURVEY PARCEL 375 & 875 - SHEET 2 OF 12

PARSEL 375 PART A. RIGHT OF WAY

THAT PART OF THE NORTHWEST 174 OF SECTION 30. TOWNSHIP 21 SOUTH, RANGE 29 BAST, ORANGE COUNTY, FLORIDA DESCRIBED AS:

COMMENCING AT A 5/8" THEN ROD WITH CAP STAMPED "FOOT JWG LBL" AT THE SOUTHEAST CORNER OF THE NORTHWEST 1/4 OF SECTION 30. TOWNSHIP 21 SOUTH, BANGE 29 EAST. THENCE NORTH B8°47'SI" WEST ALONG THE SOUTH USE OF SAID NORTHWEST 1/4 A DISTANCE OF 158.46 FEET TO A POINT ON THE EAST RIGHT OF WAY LINE A DISTANCE OF JOINT ON THE SOUTH LINE OF THE ATLANTIC COAST LINE RATEROAD CONPANY RIGHT OF WAY AND THE POINT OF BEGINNING; THENCE CONTINUE NORTH 252'59" WEST ALONG SAID EAST RIGHT OF WAY LINE A DISTANCE OF 59.50 FEET TO A POINT ON THE NORTH LINE OF THE ATLANTIC COAST LINE A DISTANCE OF 59.50 FEET TO A POINT ON THE NORTH LINE OF THE ATLANTIC COAST LINE A DISTANCE OF S9.50 FEET TO A POINT ON THE NORTH LINE OF THE ATLANTIC COAST LINE A DISTANCE OF 232.44 FEET TO A POINT ON THE WEST RIGHT OF WAY LINE OF STATE ROAD SOO TU.S. HISHAY 441. ORANGE BLOSSOM TRAIL); THENCE SOUTH 29°28'36" EAST ALONG SAID WEST RIGHT OF WAY LINE A DISTANCE OF 53.70 FEET TO POINT ON THE SOUTH LINE OF THE ATLANTIC COAST LINE RAILROAD COMPANY RIGHT OF WAY LINE A DISTANCE OF 53.70 FEET TO POINT ON THE SOUTH LINE OF THE ATLANTIC COAST LINE RAILROAD COMPANY RIGHT OF WAY LINE A DISTANCE OF 2/9.77 FEET TO THE SOUTH LINE OF STATE BY TO THE SOUTH LINE OF SAID SOUTH RIGHT OF WAY LINE A DISTANCE OF 2/9.77 FEET TO THE SOUTH OF BEGINNING; CONTAINING 11305 SOUARE FEET. MORE OR TESS.

AND

PARCEL 375 PART B. LIMITED ACCESS RIGHT OF WAY

THAT PART OF SECTION 30. TOWNSHIP 21 SOUTH, RANGE 29 EAST OF ANGE COUNTY FLORIDA DESCRIBED AS:

COMMENCING AT A 5/8" IRON ROD WITH CAP STAMPED "FDOT JWG UB!" AT THE SOUTHEAST CORNER OF THE NORTHWEST 1.24 OF SECTION 30. TOWNSHIP 21 SOUTH, RANGE 29 EAST. THENCE SOUTH 88°47'SI" EAST ALONG THE SOUTH LINE OF THE NORTHEAST OUARTER OF SECTION 30 A DISTANCE OF 126.36 FEET TO A POINT ON THE EAST RIGHT OF WAY LINE OF STATE ROAD 500 (U.S. HIGHWAY 441. ORANGE BLOSSOM TRAIL). THENCE NORTH 29°26'36" WEST ALONG SAID EAST RIGHT OF WAY LINE A DISTANCE OF 1002.96 FEET TO A POINT ON THE SOUTH LINE OF THE ATLANTIC COAST LINE RAILROAD RIGHT OF WAY AND THE POINT OF BEGINNING: THENCE CONTINUE NORTH 29°26'36" WEST ALONG SAID EAST RIGHT OF WAY LINE A DISTANCE OF 22.58 FEET; THENCE NORTH B1°53'39" EAST A DISTANCE OF 544.52 FEET TO A POINT ON AFOREMENTIONED SOUTH LINE OF THE ATLANTIC COAST LINE RAILROAD RIGHT OF WAY BEING A POINT ON A NON-TANGENT CURVE CONCAVE TO THE NORTH HAVING A RADIUS OF 1934.82 FEET AND A CHORD OF 288.78 FEET WHICH BEARS SOUTH 77°39'32" WEST, THENCE RUN WESTERLY 289.05 FEET ALONG SAID SOUTH RIGHT OF WAY LINE AND THE ARC OF SAID CURVE THOUGH A CENTRAL ANGLE OF 08°33'35" TO THE POINT OF TANGENCY; THENCE SOUTH B1°55'19" WEST ALONG SAID SOUTH RIGHT OF WAY LINE A DISTANCE OF 378.31 FEET TO THE POINT OF BEGINNING; CONTAINING 12209 SOUARE FEET, MORE OR LESS.

TOGETHER WITH ALL RIGHTS OF INGRESS, EGRESS, LIGHT, AIR AND VIEW TO, FROM DR ACROSS ANY STATE ROAD 414 RIGHT OF WAY PROPERTY WHICH MAY OTHERWISE ACCRUE TO ANY PROPERTY ADJOINING SAID RIGHT OF WAY.

AND

PARCEL 375 PART C. RIGHT OF WAY

THAT PART OF SECTION 30. TOWNSHIP 21 SOUTH, RANGE 29 EAST, ORANGE COUNTY, FLORIDA (DESCRIBED AS:

COMMENCING AT A 5/8" IRON ROD WITH CAP STAMPED "FDOT JWG LBI" AT THE SOUTHEAST CORNER OF THE NORTHWEST I/4 OF SECTION 30, TOWNSHIP 21 SOUTH, RANGE 29 EAST, THENCE SOUTH B8°47'51" EAST ALONG THE SOUTH LINE OF THE NORTHEAST QUARTER OF SECTION 30 A DISTANCE OF 126.36 FEET TO A POINT ON THE EAST RIGHT OF WAY LINE OF STATE ROAD 500 (U.S. HIGHWAY 441, DRANGE BLOSSOM TRAIL): THENCE NORTH 29°26'35" WEST ALONG SAID EAST RIGHT OF WAY LINE A DISTANCE OF 1002.96 FEET TO A POINT ON THE SOUTH LINE OF THE ATLANTIC COAST LINE RAILROAD RIGHT OF WAY; THENCE CONTINUE NORTH 29°26'35" WEST ALONG SAID EAST RIGHT OF WAY LINE A DISTANCE OF 31.11 FEET TO A POINT ON THE NORTH LINE OF THE ATLANTIC COAST LINE RAILROAD RIGHT OF WAY; THENCE WORTH

CONTINUED ON SHEET 3

For ORLANDO-ORANGE COUNTY EXPRESSWAY AUTHORITY Date: Oct. 10, 2006

Project No.: P04'-01

Drawes R. SMITH Chkd .: HPV

LEGAL DESCRIPTION



 $C^{(k-1)}$

EGEODATA CONSULTANTS, INC.

SURVEYING & MAPPING
2700 WESTHALL LANE
SUITE 137
MAITLAND, FLORIDA 32751
VOICE: 14071 B60-2322, FAX: 560-8223
Last Griefer Badaeu Librais no 6554

0.0, C.E.A. PROJECT 414-211 SKETCH OF DESCRIPTION THIS IS NOT A SURVEY PARCEL 375 & 875 - SHEET 3 OF 12

CONTINUED FROM SHEET 2

BI°56'19" EAST ALONG SAID NORTH RIGHT OF WAY LINE A DISTANCE OF 397.89 FEET TO THE POINT OF CURVATURE OF A CURVE CONCAVE TO THE NORTH HAVING A RADIUS OF 1884.82 FEET AND A CHORD OF 1125.46 FEET WHICH BEARS NORTH 64°34'03" EAST; THENCE RUN EASTERLY 1142.89 FEET ALONG SAID NORTH RIGHT OF WAY LINE AND THE ARC OF SAID CURVE THROUGH A CENTRAL ANGLE OF 34°44'31" TO THE POINT OF TANGENCY; THENCE NORTH 47°11'48" EAST ALONG SAID NORTH RIGHT OF WAY LINE A DISTANCE OF 793.92 FEET TO A POINT ON A LINE 40.00 FEET NORTH OF AND PARALLEL WITH THE NORTH LINE OF THE SOUTH 1/2 OF THE NORTHEAST 1/4 OF SECTION 30; THENCE SOUTH 89°15'45" EAST ALONG SAID PARALLEL LINE A DISTANCE OF 72.58 FEET TO A POINT ON AFOREMENTIONED SOUTH LINE OF THE ATLANTIC COAST LINE RAILROAD RIGHT OF WAY; THENCE SOUTH 47°11'48" WEST ALONG SAID SOUTH RIGHT OF WAY LINE A DISTANCE OF 846.53 FEET TO THE POINT OF CURVATURE OF A CURVE CONCAVE TO THE NORTHWEST HAVING A RADIUS OF 1934.82 FEET AND A CHORD OF 876.48 FEET WHICH BEARS SOUTH 60°17'16" WEST; THENCE RUN SOUTHWESTERLY 884.15 FEET ALONG SAID SOUTH RIGHT OF WAY LINE AND THE ARC OF SAID CURVE THROUGH A CENTRAL ANGLE OF 26°10'57" TO A POINT; THENCE SOUTH 81°53'39" WEST A DISTANCE OF 674.52 FEET TO THE POINT OF BEGINNING; CONTAINING 2.436 ACRES, MORE OR LESS. ACRES. MORE OR LESS.

AND

PARCEL B75 PART A. AERIAL RIGHTS EASEMENT

THAT PART OF SECTION 25, TOWNSHIP 21 SOUTH, RANGE 28 EAST, ORANGE COUNTY, FLORIDA

DESCRIBED AS:

COMMENCE AT A 5 % IRON ROD WITH CAP STAMPED "FDOT JWG LBI" AT THE SOUTHEAST CORNER OF THE NORTHWEST 1/4 OF SECTION 30, TOWNSHIP 21 SOUTH, RANGE 28 EAST; THENCE NORTH 88°47'51" WEST ALONG THE SOUTH LINE OF THE NORTHWEST 1/4 SECTION 30 A DISTANCE OF 2559.86 FEET TO THE SOUTHEAST CORNER OF THE NORTHWEST 1/4 OF SECTION 25, TOWNSHIP 21 SOUTH, RANGE 28 EAST; THENCE SOUTH 89°58'29" WEST ALONG THE SOUTH LINE OF THE NORTHEAST 1/4 OF SECTION 25, TOWNSHIP 21 SOUTH, RANGE 28 EAST; THENCE SOUTH 89°58'29" WEST ALONG THE SOUTH LINE OF THE NORTHEAST 1/4 OF SECTION 25, TOWNSHIP 21 SOUTH RANGE 28 EAST; THENCE SOUTH 89°58'29" WEST ALONG THE SOUTH SOU


CONTINUED ON SHEET 4

For: ORLANDO-ORANGE COUNTY EXPRESSWAY AUTHORITY Date: Oct. 10, 2006.

Project No.: P04-01

Drawns R. SMITH Chkd.: HPV

LEGAL DESCRIPTION



9247

0.0, C.E.A. PROJECT 414-211 SKETCH OF DESCRIPTION THIS IS NOT A SURVEY PARCEL 375 & 875 - SHEET 7 OF 12 LINE 40.00' NORTH OF AND -PARALLEL WITH NORTH LINE. SOUTH 1/2, NE 1/4, NE 1/4, SECTION 30 72.58'-S89°15'45"E N29°26'36"W 22.58' N29°26'36"W 31.11' L2 L3 N. LINE, 5 1/2, NE 1/4, NE 1/4, SECTION 30 NB1º56'19"E 397.89 N81°53'39"E S81°56'19"W S88°47'51"E L4 L5 674.52' 378.31 L6 126.36' 50.001 PARCEL 375 PART C RIGHT OF WAY 2.436 ACRES △-34°44'31"-NORTH RAW LINE L-1142.89' R-1884.82' C.D. -1, 125.46' SOUTH RAW LINE C.B. -N64°34'03"E P.O.B. PARCEL 375 PART C L4 Δ-26°10'57" L=884.15' R-1934.82' ∆-08°33'35" C.D.=876.48' L-289.05' .O.B. C.B. = S60°17'16"W PARCEL 375 R-1934.82' C.D. -288.78' C.B. -S77 - 39 ' 32 "W -PARCEL 375 PART B LIMITED ACCESS R/W 12209 SQUARE FEET POINT OF COMMENCEMENT 5/8 " IRON ROD WITH CAP STAMPED "FDOT JWG LBI" AT THE SOUTHEAST CORNER OF THE NORTHWEST 1/4 OF SECTION 30, TOWNSHIP 21 SOUTH, RANGE 29 EAST SOUTH LINE, NORTHEAST 1/4, SECTION 30 GEODATA CONSULTANTS, INC. For ORLANDO-ORANGE COUNTY EXPRESSWAY AUTHORITY SURVEYING & MAPPING 2700 WESTHALL LANE
SUITE 137
MAITLAND, FLORIDA 32751
VOICE: (4071 650-2822 FAX: 660-8223
Land Ecropyst Bushoos Unions Ro. 6554 Date: Oct. 10, 2006 DETAIL Project No.: P04-01 Drawie R.SMITH Chkd.:_ HPV.

i.